Satellite •

SE<sup>25</sup> CAN A publication of Grove Enterprises

s395 US

Volume 4 Number 6

April 1998

ld,

**JUON**C

112

A common software environment enables key players to operate as a team. For the aerospace industry, that platform is Satellite Tool Kit (STK)<sup>®</sup> 4.0. Its easy-to-use graphical user interface displays complex relationships to all project members, whether across the hall or across the country. With everyone on the same page and speaking the same language, satellite analysis has never been easier. Built to address all phases of a mission's life cycle, STK is the only commercially-available tool of its kind.

STK from Analytical Graphics, Inc. has over 12,000 professional users in civil, military, commercial and educational organizations worldwide.

"...you won't find many companies turning an established, \$10,000 revenue producer into a freebie."

Satellite Tool Ki

FOR SATELLITE

SYSTEMS ANALYSIS

Analytical Graphics, Inc. All rights reserved

Thomas Petzinger, Jr. The Wall Street Journal, July 25, 1997

- stic.com

ersion 4.0.3

Install and run STK 4.0 today. Download your fully-functional copy at www.stk.com or call for a CD ROM and permanent license:

1-888-ASK-4STK 1-610-594-6939

## NOT A DEMO AT NO COST • CALL NOW FULLY FUNCTIONAL



Communicate.

ANALYTICAL GRAPHICS, INC.

325 Technology Drive, Malvern, PA 19355 (USA) PHONE:1-610-578-1000 • FAX:1-610-578-1001 EMAIL:info@stk.com • WEB: www.stk.com





Our cover illustrates a young woman using the Globalstar/ Qualcomm satellite handset with an artist's rendition of the orbiting Globalstar constellation superimposed. Cover composite by *Satellite Times* art director John Bailey; photographs courtesy of Globalstar.

## One World, One Phone

### By Philip Chien, ST Staff

Welcome to the future of telecommunications. If everything goes as planned, 1998 and 1999 will probably go down in the history books as the years of the "Personal Communications Satellites." Learn more about the future in this month's cover story starting on page 10.



Vol. 4, No. 6

## ONTENTS

## Zenit Launch Vehicle Marks Lucky 13th Year

### By Phillip S. Clark

It has been 13 years since the first launch of a Russian Zenit rocket. But the launch vehicle has been under-used compared to the plans which where in place when it was introduced in 1985. The program has suffered major failures with the first and second stages. Will this unreliability carry forward to the new Sea Launch Zenit program? Phillip Clark takes an in-depth look at the Zenit in the story starting on page 16.



April 1998

## Under Construction: The KD2BD 9600 Baud Modem, Part III

### By John A. Magliacane, KD2BD

More and more, amateur radio pacsats are moving to higher and higher speeds. ST staffer John Magliacane offers a low cost, high-performance, construction project to help the ham com-



municate through the newer amateur satellites. Dust off those soldering irons and turn to page 22 for part three of this three-part series.



One of the most popular monitoring targets of satellite enthusiasts is the Russian Mir space station. Simple equipment and antennas are all that is needed to hear and. (if you have an amateur radio license), work the personnel onboard the orbiting space station. Learn more about the Mir communications systems and frequencies in this month's Satellite Technical Forum starting on page 76.

### DEPARTMENTS

Downlink
In Memoriam
Satellite Monitor5
Prospector Searches for Water on Moon
A View from Above
Decoding Weather Satellite Imagery
Amateur Radio Satellites
Money Talks, Spectrum Walks
Satellite Listening Post
ARIA Performs Last Atlas Tracking Support
Satellite Services Guide
Satellite Services Guide Introduction 35
Satellite Radio Guide
Single Channel Per Carrier Guide 37
Ku-band Transponder Services Guide 39
Satellite Transponder Guide
Amateur/Weather TLE Orbital Info 42
Amateur Satellite Frequency Guide 43
Geostationary Satellite Locator Guide 44
Satellite Launch Schedules 46
April and May 1998 Schedules
Satellite Launch Report 48
January 1998 Launches
The Beginner's Column 50
It's Spring Tune-up Time!

Domestic TVR0	. 52
News from NAPTE	
International TVR0	. 56
NBC Shakes Things Up	
On the Air	62
Pulling the Plug on Shortwave Radio	
Final Frontier	66
Astronaut Training	
What's New	68
Orbcomm Platform Offers New Wireles	s
Service	
Earth Watch	70
NEAR and Dear	
Space Watch	72
Bright Knot Appears in Supernova	
Satellite Sleuth	73
The Facts on Coax	
Navigation Satellites	74
OnStar	
Satellite Technical Forum	76
Listening to the Mir	
Stock Exchange/Advertiser Index	78
Glossary	
Uplink	
The Paper Satellite Glut	

SATELLITE TIMES (ISSN: 1077-2278; CPC IPM Sales Agreement #1253484) is published monthly by Grove Enterprises, Inc., Brasstown, North Carolina, USA.

Copyright © 1998 Periodicals postage paid at Brasstown, NC, and additional mailing offices. Short excerpts may be reprinted with appropriate credit. Complete articles may not be reproduced without permission.

Address: P.O. Box 98, 7540 Highway 64 West, Brasstown, NC 28902-0098 Telephone: (704) 837-9200 Fax: (704) 837-2216 (24 hours) Web site: http://www.grove.net/~grove/hmpgst.html Internet Address: steditor@grove.net Subscription Rates: \$23.95 in US and \$36.50 in Canada per year. Call for air mail rates for other countries. For more information, please see page 78.

### Postmaster:

Send address changes to SatelliteTimes, P.O. Box 98, Brasstown, NC 28902-0098.

### Disclaimer:

While Satellite Times makes an effort to ensure the information it publishes is accurate, it cannot be held liable for the contents. The reader assumes any risk for performing modification or construction projects published in Satellite Times. Opinion or conclusions expressed are not necessarily the view of Satellite Times or Grove Enterprises. Unsolicitied manuscripts are accepted SASE if material is to be returned.

Owners Bob and Judy Grove Publisher Bob Grove, W8JHD Managing Editor Larry Van Horn, N5FPW

Assistant Editor Rachel Baughn, KE4OPD

> Art Director John Bailey

Advertising Services Beth Leinbach (704) 389-4007

> Dealerships Judy Grove

Business Manager Kelly T. Davis, KE4TAM

Satellite Services
Guide Manager Robert Smathers
SSG Monitoring Team Robert Smathers
Larry Van Horn, N5FPW
Gayle Van Horn
Adventures in the Clark Belt Ken Reitz, KS4ZR
Amateur Radio Satellites John A. Magliacane, KD2BD
Beginners Column Ken Reitz, KS4ZR
Computers and Satellites Dr. TS Kelso
Domestic TVRO Doug Jessop
Final Frontier Philip Chien, KC4YER
International TVR0 George Wood, SM0IIN/KA6BIN

### **Editorial Staff**

E
E

*Correspondence to columnists should be mailed c/o Satellite Times. Any request for a personal reply should be accompanied by an SASE.* 

## IT'S EASY TO CAPTURE REALTIME IMAGES LIKE THIS DIRECTLY FROM SPACE ON YOUR PC!



Section of magnified (zoomed 4x) NOAA 14 APT image of the northeast US. Unretouched image taken directly from saved image file.

Log onto the MultiFAX BBS (716-425-8759) and download this image (NE4X.GIF) and dozens of others as well as software, demos, and up-to-date orbital elements.

There is no charge to use the MultiFAX BBS, it operates from 5PM-8AM ET (24 hours on weekends) and supports up to 28.8KB modems.

**MultiFAX** offers two professionally featured weather satellite demodulators: One model plugs directly into the expansion slot of your IBM compatible desktop PC, the other model interfaces to your PC (laptop, notebook, or desktop) through the parallel port - perfect for "crowded" computers or **portable** applications.

Version 7 Software Features Include: Integrated Satellite Tracking • Kansas City Tracker Support • Capture Images to Hard Disk or Memory • PLL Sampling • NOAA, Meteor, GOES, Meteosat, HF Fax • "Point & Click" User Interface with Mouse Support • 1024x768x256 Colors/64 Gray Levels • Zoom • Simple, Powerful Image Enhancement • 10 User Definable Enhancement Palettes • False Colorization • Unattended Recording • Visible and IR • Animation • Calibrated IR Temperature Readout • "3D" Enhancement • Use Your Images with Hundreds of Other Programs • Printer Support • 2-3 Mile Resolution (NOAA) • 3.5 Million 8 Bit Pixels for full NOAA Recording • Latitude/Longitude and Map Overlay (US included) • Reference Audio Tape • Clear, Complete 85+ page Illustrated User's Manual • Much More...

Both units offer the same powerful capabilities - PLL circuitry for perfectly straight edges on NOAA, GOES, and Meteosat images; 4800 8-bit samples per second-capture <u>ALL</u> the high APT resolution the NOAA satellites can provide (2-3 miles) in visible and infrared (simultaneously) with a full 12 minute recording.

### MultiFAX Weather Satellite Receiver

- ✓ Synthesized Tuning 10 Programmable Memories
- ✓ 137-138 MHz in 5 KHz Steps
- ✓ NOAA & Meteor APT
- ✔ GOES & Meteosat Fine Tuning for Downconverter
- ✓ Two Independently Adjustable Audio Outputs
- ✓ 12 VDC (switchable) at Antenna for Pre-Amp
- ✓ Price: \$249.00 plus S&H

Call or Write for Complete Details

Minimum requirements: IBM Compatible Computer with 640 KB Memory and either 1) An 8 or 16 bit ISA slot for the internal card OR 2) A parallel port (LPT1, LPT2, or LPT3) for the external unit • VGA Card and Monitor • Hard Drive or RAM Disk with 4MB Available Space • Receiver and Simple Antenna (dish not required for high resolution polar orbiting satellites)

Internal Demodulator with Software: Just \$289 plus S&H. Write, call, fax or check out our BBS or Web site for complete details.

MultiFAX • 30 Steele Road • Victor, NY 14564 • 716-425-8759 FAX: 716-223-6198 BBS after 5PM ET: 716-425-8759 Web: http://www.frontiernet.net/~multifax/ Email: multifax@frontiernet.com



By Larry Van Horn Managing Editor steditor@grove.net

## In Memoriam ...

t was learned recently that B.J. Arts WTON, known as BJ to all of his friends, passed away in February at a hospital in his home town of Hibbing, Minnesota. BJ, who was 37 years old and had suffered for a number of years from acute diabetes, reportedly succumbed to flu soon after being taken to the hospital Sunday evening.

BJ had been acting as AMSAT's weekly ANS bulletin editor for several years and had been doing an exemplary job in that important volunteer position, commented Bill Tynan W3XO, AMSAT-NA President, on hearing the shocking news.

BJ had been very active on the satellites and the VHF bands. He will be missed by all of his friends around the world.

BJ's family has requested that any memorials in BJ's name be made to the AMSAT Phase 3D fund as a fitting tribute to WT0N. You can send those memorials to AMSAT, 850 Sligo Avenue, Suite 600, Silver Springs, MD 20910.

On behalf of the entire staff here at Grove Enterprises and the worldwide magazine staff of *Satellite Times* magazine, I want to send our deepest condolences to BJ's family and the entire AMSAT organization on the loss of an outstanding ham, friend and supporter of satellite monitors/operators everywhere. We will miss his weekly contributions that have meant so much to so many in the satellite hobby worldwide.

### Military LEO System

I am a money manager with a large stake in Loral Space & Communications. They have mentioned in passing, when discussing Globalstar, that they have made a LEO communication system for the military. Do you know anything about this? Thanks for your input.

Kevin Spellman, DVM Asset Management

I'm not aware of any U.S. military low earth orbit (LEO) communications constellations. The Russians, however, have had an operational military LEO system for years. The current generation of military LEO communications satellites are launched under the Cosmos satellite cover name. These 500 kg satellites are manufactured for the Russian Ministry of Defense by the Applied Mechancis/SmolSat Consortium in Moscow. They are launched three at a time along with three of their commercial variants (Gonets) on a Tsyklon launch vehicle from the Plesetsk cosmodrome. That is the closest system I could find that might fit the bill.

### Enjoying Natural Radio

Excerpt from a recent email to author Steve McGreevy:

I first read about the BBB-4 in *Satellite Times* magazine (see Nov/Dec 1997). I have built this unit and am having a ball with it! I am a ham radio operator and have listened and operated from 1800 MHz all the way up to 3 GHz, and listening down in radio's basement is equally as fascinating! I am in the process of building a second unit. Thank you for your time and help. This is very fascinating!

Brian J. Miller Email: byron1m@aero.net

### Likes the Monthly Format

Congratulations on going monthly, it's a big step! I've enjoyed the magazine for the last two years, and look forward to future issues.

Paul Willmott, VP9MU AMSAT-BDA

### Loved the February Issue

The February 98 issue of *ST* was ABSOLUTELY THE BEST ISSUE EVER!!!!

Doug Johnson, KF6ENV Email: djohnson@skfcm.com

### And finally ...

From an unknown author via the internet:

The top ten changes at NASA and to the space shuttle to accommodate 76 year-old John Glenn's return to space:

- 10. All important devices on the shuttle will now operated by the Clapper.
- 9. The shuttle's thermostat will be set at 80 degrees.
- 8. A shuffle board has been installed in cargo bay.
- 7. "Early Bird" specials from Morrison's Cafeteria now included on menu.
- 6. One monitor will be specifically designated for *Matlock* reruns.
- 5. Little bowls of candy will be scattered randomly about the shuttle.
- 4. Top speed of shuttle will be set at 25 miles per hour.
- 3. Technicans have installed a new bifocal windshield.
- 2. Space pants now go up to armpits.
- I. Left-blinker left on for entire mission.



By Wayne Mishler, KG5BI

# Prospector revives hope for water on moon

Although not confirmed, new data from NASA's Lunar Prospector satellite indicates that previous reports of ice on the moon from a Pentagon satellite may have been correct, according to the *Houston Chronicle*.


Prospector is equipped with instruments capable of detecting even minute traces of water in lunar soil from an altitude of 60 miles or more. Some astronomers say that data radioed back to Earth in February suggests that Prospector is seeing tons of water on the moon. Others argue that no proof of lunar water exists.

NASA has neither denied nor confirmed the reports of lunar water, but one source close to the mission indicated there may be truth to Prospector's findings. If so, the possibilities of lunar colonization and perhaps even the installation of some sort of refinery for converting lunar water to rocket fuel just took a giant step forward.

Water of course consists of hydrogen and oxygen. Separate them and you have rocket fuel. A ready source of water on the moon, with its minimal gravity, conjures up thoughts of turning the moon into a launching and refueling station for spacecraft.

One theory suggests that water could have been deposited on the moon by meteors or chunks of space ice impacting the lunar surface.

The surface of the 38 mile (60 km)



thick lunar crust is covered with a layer of powdery dust called regolith. The Moon's terrain is a combination of highlands with deep craters and smooth areas called maria.

### Voyager 1 reaches outer edge of solar system

In a dark, cold, vacant neighborhood near the edge of our solar system, Voyager 1 spacecraft just weeks ago became Earth's most distant traveler.

At 5:10 p.m. EST on Feb. 17, 1998, Voyager 1, launched more than two decades ago, was to cruise beyond the Pioneer 10 spacecraft and become the most distant human-created object in

space, at 6.5 billion miles (10.4 billion kilometers) from Earth.

For 25 years, the Pioneer 10 spacecraft led the way, pressing the frontiers of exploration. "Now the baton is passed from Pioneer 10 to Voyager 1 to continue exploring where no man has gone before," says Dr. Edward C. Stone, Voyager project scientist and Director of NASA's Jet Propulsion Laboratory (JPL), Pasadena, CA.

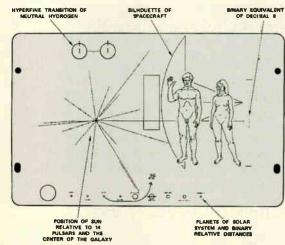
"At almost 70 times farther from the Sun than the Earth, Voyager 1 is at the very edge of the Solar System. Sunlight there is only 1/5,000th as bright as here on Earth, so it is extremely cold, and there is very little solar energy to keep the

spacecraft warm or to provide electrical power.

"The reason we can continue to operate at such great distances from the Sun is because we have radioisotope thermal electric generators (RTGs) on the spacecraft that create electricity and keep the spacecraft operating," Stone says.

The fact that the spacecraft is still returning data is a remarkable technical achievement."

Voyager 1 was launched



The famous plaque aboard the Pioneer spacecraft, demonstrating who we are and where we're from just in case ...

from Cape Canaveral on Sept. 5, 1977. It reached Jupiter on March 5, 1979, and Saturn on Nov. 12, 1980.

Then, because its trajectory was designed to fly close to Saturn's large moon, Titan, Voyager 1's path was bent northward by Saturn's gravity, sending the spacecraft out of the ecliptic plane, in which all planets except Pluto orbit the Sun.

The Pioneer 10 mission was launched on March 2, 1972. Although the mission officially ended on March 31. 1997, NASA's Ames Research Center, Moffett Field, California, intermittently receives science data from Pioneer as part of a training program for flight controllers of the Lunar Prospector spacecraft now orbiting the Moon.

"The Voyager mission today presents an unequalled technical challenge. The spacecraft (Voyager 1 and its twin, Voyager 2) are now so far from home that it takes nine hours and 36 minutes for a radio signal traveling at the speed of light to reach Earth," said Ed B. Massey, project manager for the Voyager Interstellar Mission at JPL.

"That signal, produced by a 20 watt radio transmitter, is so faint that the amount of power reaching our antennas is 20 billion times smaller than the pr of a digital watch battery."





The Voyager spacecraft.

Having completed their planetary explorations, the Voyager spacecraft are now studying the environment of space in the outer Solar System. Although beyond the orbits of all the planets, the spacecraft still are well within the boundary of the Sun's magnetic field, called the heliosphere. Science instruments on both spacecraft sense signals that scientists believe are coming from the outermost edge of the heliosphere, known as the heliopause.

The heliosphere results from the solar emission of a steady flow of electrically charged particles called the solar wind. As the solar wind expands supersonically into space in all directions, it creates a magnetized bubble, called the heliosphere, around the Sun. Eventually, the solar wind encounters the electrically charged particles and magnetic field in the interstellar gas. In this zone the solar wind abruptly slows down from supersonic to subsonic speed, creating a termination shock. Before Voyagers 1 and 2 travel beyond the heliopause into interstellar space, they will pass through this termination shock.

"The data coming back from Voyager now suggest that we may pass through the termination shock in the next three to five years," Stone said. "If that's the case, then one would expect that within 10 years or so we would actually be very close to penetrating the heliopause itself and entering into interstellar space for the first time."

Reaching the termination shock and heliopause will be major milestones for the mission because no spacecraft have been there before. Encountering the termination shock and heliopause has been a long-sought goal for many space physicists, and exactly where these two boundaries are located and what they are like still remains a mystery.

Science data are returned to Earth in real-time to the 34-meter, Deep Space Network antennas, located in California, Australia and Spain. Both spacecraft have enough electricity and attitude control propellant to continue operating until about 2020, when electrical power produced by the RTGs will no longer support science instrument operation. At that time, Voyager 1 will be almost 150 times farther from the Sun than the Earth-almost 14 billion miles (more than 20 billion kilometers) away.

## Shock wave sheds new light on fading supernova

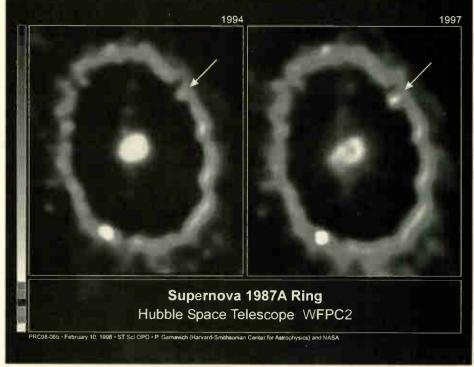
For the first time ever, astronomers are watching via Hubble Space Telescope the titanic collision of a supernova shock wave with space gas.

The shock wave is from Supernova 1987A, the brightest stellar explosion seen since 1604. It is located about 167,000 light-years from Earth in the Large Magellanic Cloud (see the *Space Watch* column on page 72 for photos).

Although this supernova was detected Feb. 23, 1987, astronomers are just now beginning to witness its tidal wave of energy reaching the "shoreline" of the immense light-year wide ring.

Energized by the 40-million mile per hour sledgehammer blow, a 100-billion mile wide knot of gas in one area of the ring has already begun to glow as its temperature surges from a few thousand degrees to a million degrees Fahrenheit.

"We are beginning to see the signature of the collision, the hammer hitting the bell. This event will allow us to validate ideas we have built up over the past ten years of observation," says Robert Kirshner of the Harvard-Smithsonian Center for Astrophysics (CfA) in Cambridge, Massachusetts.



A Supernova collides with space gas—and now scientists are watching the show. See Space Watch on p. 72 for full color reproductions.



By lighting up the ring, the supernova is exposing its own past, Kirshner explained. He expects the entire ring to become ablaze with light as it absorbs the force of the crash.

Data from the event may answer vital questions of the supernova. Astronomers want to know: What was the progenitor star? Was it a single star or binary system? Are a pair of bizarre outer rings attached to an invisible envelope of gas connecting the entire system?

"We have a unique opportunity to probe structure around the supernova and uncover new clues to the final years of the progenitor star before it exploded," says Richard McCray of the University of Colorado in Boulder, Colorado.

Though scientists may never solve the paradox of what happens when an irresistible force meets an immovable object, the supernova collision is the closest realworld example yet.

"We'll see new physics of shock interactions," says McCray.

The gas ring was formed 20,000 years before the star exploded. One theory is that it resulted from stellar material flung off into space as the progenitor star devoured a stellar companion. The ring's presence was given away when it was heated by the intense burst of light from the 1987 explosion. The ring has been slowly fading as the gas cools.

In spring of 1997 the Space Telescope Imaging Spectrograph (STIS) measured for the first time the speed of the supernova debris pushing along the shock wave.

"The STIS lets you see the invisible stuff," says George Sonneborn of Goddard Space Flight Center in Greenbelt, Maryland. "We see the shock happening everywhere around the ring."

### Astronomers study strange glow in the Universe

Astronomers are studying a strange infrared glow in space believed to be radiating from dust warmed by all the stars that have existed from the beginning of time.

They call it "fossil radiation." And it

may help to explain how stars and galaxies were born.

The discovery culminates several years of data analysis from the Diffuse Infrared Background Experiment aboard NASA's Cosmic Background Explorer (COBE), launched in 1989.

"This is another big step in bringing cosmology to a science based on observation as well as theory," says Michael Hauser of the Space Telescope Science Institute, Baltimore, Maryland, principal investigator on the Diffuse Infrared Background Experiment.

The discovery of unknown starlight in the Universe implies that stars may have


been missed in previous studies of the Universe, such as the Hubble Deep Field. The missed stars may have been obscured in space dust. Or they may have been born in the very early Universe not yet reached by telescope.

Their existence is now revealed by telltale dust that absorbs and re-radiates their light at infrared wavelengths.

Finding the infrared background was not easy. It is masked by infrared light from dust in our solar system, stars, interstellar dust of the Galaxy, and, for groundbased instruments, emission from the Earth's atmosphere and from the instrument itself.

The discovery was made through observations from space, using instruments cooled to within a few degrees of absolute zero.

Astronomers first had to identify and subtract the infrared glow from objects in our Galaxy. Galactic dust has a telltale structure and varies in appearance. Solar



NASA's Cosmic Background Explorer (COBE), launched in 1989.

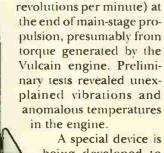
dust varies in brightness as Earth orbits the Sun. Stellar light was isolated through a model based on stars in the Galaxy. Astronomers subtracted the light from these sources and found a smooth background of residual infrared light previously unknown. It was found in the 240 and 140 micrometer wavelengths, in "windows" near the poles of the Milky Way with a clear view across billions of lightyears.

The discovery will bring further studies of the early formation of stars and galaxies. using infrared telescopes on new space missions, hopefully reaching beyond interplanetary dust.

## ARIANE 502 rolls uncontrollably in tests

Engineers are searching for solutions to the mystery that sent Ariane 502 into an unexpected roll during a recent test flight. The ship began rolling (about 5





A special device is being developed to measure roll torque during future Vulcain firing tests.

Meanwhile, engineers plan to install a second attitude control system on the Ariane 503 launcher, on the lower part of the vehicle equipment bay, to counter roll torque in flight.

### ESA unveils XMM spacecraft

Looking like a black pillar more than 10 meters tall, Europe's largest scientific spacecraft stands in a European Space Agency (ESA) test bay in the Netherlands where it is being prepared for launch sometime in 1999.

European scientists say the XMM (Xray Multi-Mirror) promises to revolutionize the study of X-rays coming from the Universe. Its innovative telescopes are designed to capture more X-rays per hour than ever before, and to enable astronomers to quickly analyze sources of cosmic X-rays previously beyond their reach.

Cosmic X-rays originate in places like black holes, exploding stars, stars interacting with each other, and the central regions of clusters of galaxies.

The XMM will combine X-ray telescopes and optical monitoring devices to uncover the secrets of gamma-ray bursters: extraordinary explosions in space that mystify astronomers.

As seen at ESTEC today, the spacecraft stands upside down in the test bay. Its front end, where the mirror modules of the X-ray telescopes pass through the satellite's service module, is closest to the ground. At the top is the section containing detectors at the focus of the X-ray telescopes. A pair of cones will carry heat away from the detectors.

The ship's appearance is dominated by a long tube that spans the telescopes' focal length, and by the black thermal blanket that will protect the spacecraft from unequal heating on the sunny and shaded sides.

"You have to imagine the big tube filled with focused X-rays en route to the detectors," says Robert Laine ESA's project manager for XMM. "That's the whole purpose of the mission, and our chief preoccupation has been with the three multi-mirror modules that accomplish it. Critics thought we were too ambitious, trying to nest 58 precisely formed mirrors together in each module.

"No one had ever attempted such a feat before. It wasn't easy, but XMM's telescopes are even better than we had hoped."

Focusing is achieved by glancing Xrays off a carefully shaped mirror, like a

bucket without a bottom. In a singlemirror telescope, most of the incoming X-rays miss the mirror. To catch more of them, designers nest multiple mirrors inside one another.

Before XMM, astronomers had to choose between many mirrors with relatively poor focusing, or a very few mirrors with sharp focus. With 58 precision-made mirrors in each of its three X-ray telescopes, XMM combines enormous gathering power with accurate focusing.

In flight, XMM will travel more than 100,000 kilometers to clear the Earth's radiation belts, and will be controlled by ESA's satellite operations centre (ESOC) from Darmstadt (Germany) and Villafranca (Spain) via ground stations in Perth (Australia) and Kourou (French Guiana).

### And finally...

A new development in the so-called dumbing down of America: A man apprehended by police in Key West, Florida, has accused NASA of stealing his brain waves.

The man reportedly was arrested for refusing to pay his hotel bill. He argued with police that he could not come up with the money because NASA's satellites had tapped his thought processes and rendered him unable to earn a living.

And all this time we thought that NASA's smarts came from scientists and engineers.  $S_{T}$ 

Sources: European Space Agency, Houston Chronicle, Key West Citizen, NASA



European Space Agency's XMM spacecraft.

# Call ANYWHERE via Satellite! For as little as \$3.50/minute\*

New low usage rates, new low prices on the O'Gara Sat Phones make it easy to step up to worldwide satellite communications!



About the size of a normal desk telephone, the new O'Gara **MOBILFONE** is a lightweight and practical solution to global communications by voice, fax, data or even e-mail. When the case is closed, it take up less than half the size of a briefcase and is durable enough for world travel due to its rugged magnesium casing. *Note: Requires purchase of pre-paid phone card.* 

- User-friendly, the Mobilfone has a menu-driven operation system, phone book memory and mailbox .
- You will stay continually in touch with the Mobilfone's 48-hour standby and 2.5-hour talktime.
- Comes complete with detachable antenna and 5-meter extension cable with optional 10- and 20-meter cables available.
- Uses sophisticated spot beam satellite technology (see Compact-M below for greater coverage).

Order PHN06, only \$4495<sup>00</sup> plus \$20 UPS 2nd Day Air Shipping

Note: No returns of this product will be authorized except for units that arrive to customers in damaged condition.

# O'Gara Compact-M Sat Phone

No matter where your travels take you in the world, with the new O'Gara COMPACT-M Inmarsat phone you're never out of touch. You can easily pack the power of instant global satellite communications inside your briefcase, and the Compact-M is as easy to use to use as your office or home phone. Rates as low as \$4.25 per minute (requires purchase of pre-paid phone card).

Unlike the Mobilefone, the Compact-M can operate in both global and spot beam transmission modes and is not limited to the lower bandwidth restrictions of the mini-M systems. It also works with first, second, and third generation satellites (spot beam models only work with third generation). The result is greater coverage area, better voice quality and higher data throughput. Relies on proven technology—the only Inmarsat-M terminal utilizing pre-paid smart cards!

## Order PHN05, only \$4995<sup>95</sup> plus \$20 UPS 2nd Day Air Shipping

Note: No returns of this product will be authorized except for units that arrive to customers in damaged condition. THE VERSATILE MOBILFONE

### **OPTIONAL ACCESSORIES:**


ACC 54	AC-DC Converter	5.00
ACC 60	Antenna Wall Mounting Bracket	0.00
ACC 61	Antenna Cable 10 meters	0.00
ACC 56	Soft Carrying Case	5.00
ACC 57	Hard Transit Case	
ACC 63	Rechargeable Internal NiCD Battery Pack \$12	8.00
ACC 53	External NiMH Battery	
	(7 days listen/8.25 hrs talk)	5.00
ACC 55	12 VDC Minicharger for above	0.00
ACC 64	Universal AC/DC Converter, Battery Charger S33.	5.00
ACC 62	Antenna Cable 20 meters	0.00

\* Phone rates vary according to the model and the calling plan chosen. O'Gara's Mobilfone Plan 1 permits worldwide calling for \$3.50 per minute. Plan 2 has a variable geographic rate ranging from \$2.95 per minute for calling to the U.S. and Canada to \$3.95 for calling certain specified countries. Bates for the Compact-M beiow are as low as \$4.25 per minute.



PHN05A	PHND5A same as above but with remote			
	antenno connection	\$5,145.00		
ACC58	Remote antenna for PHN05A	\$1,395.00		

GROVE ENTERPRISES, INC. 1-800-438-8155 US & Canada; ₹04-837-9200; FAX 704-837-2216 7540 Highway 64 West, Brasstown, NC 28902 E-mail: order@grove.net; World Wide Web: www.grove.net World Radio History



# Globalstar and Iridium are Poised to Launch Competing Worldwide PCS Satellite Systems

By Philip Chien

elcome to the future of telecommunications. The countdown is on, and if everything goes as planned, 1998 and 1999 will probably go down in the history

books as the years of the "Personal Communications Satellite" (PCS).

The first two big contenders for the "Big LEO" PCS market– Iridium and Globalstar–are poised to begin on-orbit operations of their satellite systems in 1998 and 1999 providing personal satellite communication capability worldwide.

Both PCS systems will use similar concepts, a large number of small, low altitude satellites to cover most of the world and provide cellular phone services to unserved areas.

Iridium will require 66 satellites in 11 orbital planes with six satellites per plane, and that will be enough to provide global coverage. Globalstar will use only 48 satellites, arranged as eight planes with six satellites per plane. Globalstar's satellites have a lower inclination than Iridium and can only service areas between 70 degrees north and south. The Globalstar consortium has purposely decided to ignore the far polar regions, considering them to be uneconomical at the present time.

The Iridium constellation will have an orbital altitude of 780 km while Globalstar will orbit at a higher altitude of 1,414 km. Higher altitude orbits require more powerful launch vehicles for a given size satellite and require more sensitive receivers and more powerful transmitters. The benefits of higher altitude satellites include larger footprints, therefore a smaller number of satellites.

One of the key differences between Iridium and Globalstar lies in the operating philosophy. Iridium will be highly dependent on cross-satellite links while the Globalstar constellation will use none. Cross-satellite links permit a smaller number of ground stations and lower operational costs, but more expensive satellites.

Globalstar satellites will only communicate with the user's

handsets and the gateway stations. Globalstar will depend on its planned network of 38 worldwide ground stations, but this requires much less sophisticated satellites. While the gateway stations will require continuous operation and maintenance costs it's always easier to upgrade systems on the ground than systems in space. Each gateway will have four tracking antennas and will be operated by a local Globalstar partner, typically the local cellular phone company or the country's telecommunications authority.

The Globalstar satellites will operate in the "bent pipe" mode–whatever is received by the satellite on its uplink is amplified and retransmitted with minimal onboard processing on the downlink. In effect users are connected to the gateway stations with a long wireless "extension cord." The gateway stations will interface the user with existing public telephone networks, minimizing those costs.

Consider this unusual senario. If somebody uses a Globalstar telephone to contact another Globalstar user in the same town, then the call's routing would go from the user's handset to an orbiting satellite, down to a ground station, back up to the same satellite, and then to the other user. If the other user is at a distant location which isn't served by the same ground station then the gateway-to-gateway routing would be through conventional phone network links.

The more likely scenario is that somebody calls from a Globalstar phone to a landline location (or vice versa) where the user's call goes through a satellite to the gateway station and then via the phone networks to its ultimate destination.

Besides voice, the Globalstar system will be capable of handling data transmissions, faxes, position reporting, paging services, and other similar medium-bandwidth applications. Globalstar satellites will be intelligent enough to determine a handset's location to within a mile.

In many countries phones are strictly regulated (e.g. who's allowed to own phones, who is and isn't permitted to make international phone calls, etc.). Each country's telecommunications authority will determine what is and isn't allowed within its borders.

### The Primary Marketplace


The primary market for these satellite telephone systems is the high-end businessman who travels to areas which aren't




Above, the Boeing Delta II launch vehicle lifts off on Feb. 14 carrying the Global 1 satellite. Happy Valentines ...

Below, the Globalstar 48-satellite low earth orbit (LEO) constellation will bring worldwide wireless communications services to over 98% of the world's population. served by cellular phone services. But Globalstar is also aiming its efforts towards the opposite end of the market-the three billion people in the world who have never used a telephone! One of the most esoteric applications will be to bring telephone capabilities into third world countries and other areas which aren't supported by landlines. In many cases it's more economical to use satellites than to lay wire or fiber optic cable.

Ironically, the market *least* likely to use Globalstar will be high technology areas which already have existing cellular phone networks, including almost all of the United States. Clearly it's less expensive to use existing cellular networks, and Globalstar handsets will automatically default to local cellular service. The handsets will be compatible with both analog and digital cellular systems. If there is no cellular service available, then the handsets will automatically make contact through the orbiting satellite network. The Globalstar handsets will be built by





It's an irony of the electronic age that three billion people who have never used a phone before may get their "rites of passage" with Globalstar PCS field units.

Globalstar will enable international travelers to make and receive calls or faxes at a unique telephone number through their satellite-based mobile handsets virutally anywhere in the world. that it not interfere with existing users. Globalstar has promised that it will deactivate the satellite cells close to radio astronomical telescopes when notified of any interference problems.

The user handsets will transmit to the satellites on L-band (1610-1626.5 MHz). The satellite then transmits the user signal to a gateway on C-band (6875-7055 MHz). The return signal from the gateway to satellite is also on C-band (5091-5250 MHz). Finally, the signal is received by the user handset on S-band (2483.5-2500 MHz). But, in effect, the handsets are dual band radios which can only communicate with the gateways via the satellites when outside the range of terrestrial cellular telephone networks.

All of the signals will be encoded using digital CDMA (Code Division Multiple Access) spread spectrum technology which was pioneered by Qualcomm. CDMA can be likened to a large party in which multiple conversations take place without interfering with each other. In comparison, a more conventional FM transmission with a dedicated frequency would be the equivalent of placing each pair of party guests into a separate room.

### QUALCOMM, Orbitel Mobile Communications Ltd., and TELITAL S.r.I.

There are many cases where Globalstar won't be usable. If a country refuses to permitaccess, the handsets will be intelligent enough to realize that they're in unsupported regions. If the antenna is blocked (e.g., inside a building), if you're above 70 degrees in latitude or in a distant ocean region where you're out of range of a gateway, then you won't be able to use Globalstar.

### Radio Astronomy Interference

The Globalstar assigned frequencies are close to a frequency allocation designated for radio astronomy purposes. Globalstar's license requires



CDMA offers many advantages besides shared bandwidth, including encryption and clearer signal quality. The satellites and handsets automatically adjust bandwidth and power to whatever levels are required for clear service.

## Globalstar Ground Network

Globalstar operates two SOCCs (Satellite Operations Control Centers) and eight GOCCs (Ground Operations Control Centers). The primary SOCC is located at Globalstar's corporate headquarters in San Jose, California. The backup SOCC is located in El Dorado Hills, California. The SOCCs are responsible for controlling the satellites in orbit. Commands from the SOCCs can also be sent to the satellites via the gateway stations.

The GOCCs are responsible for planning and controlling the satellite utilization and coordinating gateway activities. The GOCCs also monitor the systems performance and will handle day-to-day chores like billing the telecommunications providers. The GOCCs will also be to reconfigure the gateways to optimize satellite usage over certain high-traffic areas (e.g. more populated zones, special events which temporarily increase demand, etc.)

Each telecommunications gateway station will cost between \$2 and \$5 million, depending on its capabilities. A typical gateway station will have four tracking antennas which will follow the satellites from horizon-to-horizon. The stations will interface the satellites to existing telecommunications networks. In virtually all cases, the gateways will be operated by the local country's telecommunications authority.

One item still to be determined is how international usage will be handled in "delicate" areas. For example, one of the first gateway stations is under construction in South Korea. From its location it will be able to service customers in much of the Far East, including Japan, parts of Eastern Russia, and the entire Korean peninsula. But what if a businessman in North Korea wants to use his Globalstar phone to call somebody? Clearly the North Korean telecommunications authority will want its share of the action since that's where the call's originating. But how North Korea will feel about that particular call being routed through a gateway station located in its adversary's territory is a matter which hasn't been decided.





Who Will Operate Globalstar?

As a rule, these large satellite constellations are operated and funded by a consortium of aerospace and telecommunications companies. Each partner contributes its expertise, whether it's spacecraft components, handsets, specialized voice processing integrated circuits, communications infrastructure, or launch vehicles, and each gets a portion of the consortium's ownership. In many cases a partner is also the Post and Telegraph in a country in exchange for access to that country's market.

Globalstar was founded by Loral Corporation and QUALCOMM Inc. Other companies with partnership interests in Globalstar are AirTouch Communications-San Francisco, California; Alenia Spazio-Rome, Italy; Alcatel NV-Paris, France; DACOM Corporation-Seoul, Korea; Daimler-Benz Aerospace AG-Munich, Germany; Elsag Bailey-Genoa, Italy; France Telecom-Paris; Hyundai Electronics Industries Co., Ltd-Seoul, South Korea; Space Systems/Loral-Palo Alto, California; and Vodafone Group plc-Newbury, England. These international communications companies have exclusive agreements to wholesale Globalstar services in their assigned countries.

Each of the Globalstar satellites is valued at \$13 million. The total space segment (launch vehicles, satellites, insurance, etc.) is valued at \$1.4 billion, with a total Globalstar

investment of \$2.5 billion. That investment will be repaid 55 cents at a time-the wholesale rate for each minute. Globalstar's partners will not

sell directly to end users, pre-

ferring to sell its services to the local telecommunications firms in each country. Currently Globalstar's partners have permission to provide service to 115 countries covering much of the world. India is the most populated country not to have granted authority. Globalstar projects a market of three million users by 2002; the system will have a maximum capacity of seven million users.

In its buzzword-compliant, userfriendly, corporately-approved statement, Globalstar claims: "Globalstar's strategy for successful operation is based upon: leveraging the marketing, operating and technical capabilities of its strategic part-

ners; employing a system architecture designed to minimize cost and technological risks; and offering potential users worldwide low-cost, high quality telecommunications services."

### The Globalstar Satellite

The satellites are trapezoidal to maximize the available space within different launch vehicle fairings. Globalstar is using three different launch vehicles-the U.S. Delta, Ukrainian Zenit, and Russian Soyuz launchers to minimize costs while maximizing the likelihood of filling their constellation on schedule. Even if a Zenit vehicle with twelve satellites was lost in a launch accident there would still be enough satellites in orbit to permit services to start on schedule. The more reliable Delta launches were purposely scheduled up front to ensure some satellites in orbit for initial testing.

Each satellite weighs 450 kg. The solar arrays generate two kilowatts of power at launch, which gradually degrades to 1.1 kilowatts. The planned lifetime is seven years.

The flat antennas are fixed to the Earthfacing side of the satellite. The phased array design projects a pattern of 16 spot beams on the Earth's service, covering a service area, or "footprint" of several thousand kilometers in diameter. In addition each satellite has four GPS antennas for location determination, two-axis attitude determination, and timing.

The satellites are being built by a multinational consortium led by Space Systems Loral. Final satellite assembly is being performed by Alenia Spazio in Rome, Italy. Aerospatiale Espace and Defense in Paris, France, is responsible for the satellite structures and portions of the thermal control system. Alcatel Espace in Paris, France, is responsible for the payload modules and transponders. Daimler-Benz aerospace in Germany is responsible for the power systems, solar arrays and attitude and orbital control subsystems. Hyundai in Seoul, South Korea, manufacturers the satellite's electronic subsystems.

The large number of companies investing in the project minimizes each individual company's risk, and permits an extremely rapid production schedule–one satellite every 10.3 days. But it does bring its own logistics problems–imagine having several satellite components stuck in customs.

The final assembly plant in Rome, Italy, operates more like a car assembly plant than a satellite factory. Eight specialized teams are located throughout the building and the satellites move from stationto-station on roll-around carts. At one station the wiring harness is installed. At another the communications payload is integrated. Finally the assembled satellite is tested in a thermal vacuum chamber and vibration stand to verify that it can handle the space and launch environments. Ultimately the satellites are shipped to either Cape Canaveral, Florida, or Baikonur, Kazakhstan, for launch. A current launch schedule is presented in Table One.

### The Globalstar Launchers

A Delta 7420-10 launch vehicle can launch four Globalstars at a time. This is an unusual Delta configuration which has only four solid strapon motors instead of the usual nine. The only previous Delta with four solids was Delta 109, flying the GEOS-C satellite out of Vandenberg Air Force Base

TABLE 1: Current Globalstar Launch Schedule							
Expected Launce Date	Launch <u>Vehicle</u>	Launch <u>Provider</u>	Number of Satellites	Launch Site			
*Feb 14, 1998 Apr 24, 1998 3rd Quarter 98 4th Quarter 98 4th Quarter 98 1st Quarter 99 1st Quarter 99 2nd Quarter 99	Delta Delta Zenit Zenit Zenit Soyuz Soyuz Soyuz	Boeing Boeing NPOYuzhnoya NPOYuzhnoya Starsem Starsem Starsem	4 4 12 12 12 4 4 4 (1) 4 (1)	Cape Canaveral, FL Cape Canaveral, FL Baikonur, Kazakhstan Baikonur, Kazakhstan Baikonur, Kazakhstan Baikonur, Kazakhstan Baikonur, Kazakhstan Baikonur, Kazakhstan			
т	OTAL 56		* = Already	/ Launched			

on April 9, 1975. The wide 10 foot fairing is the same composite fairing used for the Iridium launches. On Delta launches the Globalstars are stacked in two "decks" with two satellites on each deck.

The first Globalstar launch took place on February 14, 1998, after several frustrating weather delays. The second Globalstar launch is scheduled for April 24, 1998. Space Systems/Loral has options for an additional eight Delta launches, but they do not have any current plans to use those launch options.

The higher performance Zenit-2 can launch twelve Globalstar satellites at a time. Since this is more than the number of satellites in an orbital plane, a special launch technique will be used. The Zenit will place the satellites into 900 km orbits. At predetermined time, groups of four satellites will be raised to their operational altitude. The remaining satellites will remain in their parking orbit until orbital mechanics moves them into the proper plane to be raised up to their proper orbital slots. It will take up to two months after launch before all 12 of the satellites on a Zenit launch reach their operational locations.

Zenit Globalstar launches are currently scheduled for July 15, September 15, and early December of 1998.

The Zenit launcher has a much wider fairing, so satellites are arranged as three decks with four satellites on each deck.

Globalstar purchased its Soyuz launchesthrough the French Starsem firm which has Soyuz marketing rights. Each Soyuz launch will carry four Globalstar satellites. The Soyuz launches are scheduled for February through April 1999. The Soyuz dispenser mounts three satellites on one deck with an additional satellite on top.

Besides the 48 operational satellites and eight on-orbit spares, an additional eight ground-spare satellites are being built. The spares will be "stored" in a 920 km storage orbit. Orbital mechanics will rotate the storage orbit underneath the operational satellites, permitting spare satellites to enter service fairly quickly. These satellites can be used to replace failed satellites or as required to replenish the constellation.


The future of telecommunications is almost here. By the middle of 1999, Globalstar will be able to offer high quality, 21st century telecommunications to the world. Sr



# NEW: VIKING SATELLITE SYSTEM FOR LAPTOPS AND PC'S

Viking is an advanced PC Card satellite decoder and miniature digital receiver for your laptop and PC. Designed for rugged Marine environments where RF noise causes other systems to fail.

CPS technology and advanced display and



analysis tools. Call for more information and our full line of high performance WeatherFAX products.

OFS WeatherFAX, 6404 Lakerest Ct., Raleigh, NC 27612 Phone/FAX: (919) 847-4545 Email: jdahl@worldnet.att\_net

# Zenit Launch Vehicle Marks Lucky 13th Year

hen it was introduced to flight status in 1985 the twostage Zenit launch vehicle was the first completely new vehicle to be introduced to the Soviet space program since the failed N-1 lunar booster in 1969: it was also the first completely new class of launch vehicle to be successfully flown since the introduction of the R-36-O FOBS launcher in 1966 which would later be adapted as the two-stage Tsyklon launch vehicle.

It was hoped that the Zenit-2 (twostage version) would act as a replacement for the Soyuz-class launch vehicle, being capable of flying heavy photo-reconnaissance satellites, the Zarya multi-manned space station ferry (which later resurfaced as an early concept for the Freedom emergency-return spacecraft), and the Uragan military spaceplane.

Unfortunately, the introduction of the Zenit-2 coincided with the start of the Soviet Union's decline, and most of the programs planned for the vehicle were cancelled. In addition, the vehicle's launch record was not too good-and there are still recurring problems with the vehicle; as a result the launch rate has been slow.

Having said this, three-stage versions of the Zenit have been proposed for commercial launches to geosynchronous orbit from near-equatorial sites, and such a mission would allow the Zenit-3 to match the payload capability of the four-stage Proton-K when it is flying from the more northerly Baikonur launch site.

### The History of Zenit

The basic two-stage version of Zenit (Zenit-2) which has flown bears the designator 11K77, and the original plan by the By Phillip S Clark



Yuzhnoye design bureau in the Ukraine was to use the first stage of Zenit for a whole family of launch vehicles with different payload capabilities.

It was hoped that 11K55 and 11K66 two-stage variants would be developedwith different second stages-for the launches of small satellites. In addition, the 11K37 was planned as a variable configuration launch vehicle, using clusters of two, four or six Zenit first stages (presumablyasstrap-on boosters), which would give a group of launch vehicles with a payload range of 30-60 tons to low Earth orbit.

Of the planned Zenit variants, only two have flown to date, with the threestage variant expected to debut during 1998 or early 1999 as part of the Zenit Sea Launch program. The Zenit-1 is a modification of the vehicle's first stage which was used in a cluster of four as the strap-on boosters of the Energiya launch vehicle. The Zenit-2 is the standard vehicle which has been flying since April 1985, and the Zenit-3 is the planned modification which will carry a (Proton class) Block DM third stage for geosynchronous orbit missions.

Work on the Zenit-2 launch vehicle was underway within the Yuzhnoye bureau in December 1974, with the official government resolution for the vehicle's development coming on March 16, 1976.

Work on the Zenit-1 was undertaken, starting in February 1977.

The first orbital attempt with a Zenit-2 came in April 1985 when a mock-up Tselina-2 ELINT satellite was launched, but failed to reach orbit: the next launch in June also failed to place its payload into orbit, although some debris from the highaltitude explosion of the vehicle did reach orbit. In October the first orbital launch was successfully completed when Cosmos 1697 was placed into orbit, but the next launch was an in-orbit failure.

The Zenit-2 was finally declared to be operational in December 1987.

### Description of the Zenit-2

The first Russian description of the Zenit launch vehicle was in a presentation entitled "Glavcosmos Operational Space Transportation Systems," presented at the second European Aerospace Conference "Progress in Space Transportation" in May 1989. Numerical details were given for the launch vehicle in this paper and they are summarised in Table 1.

When the data are analyzed the Russian figures for the dry and propellant masses of each stage do not match the figures quoted in the Russian paper. For the first stage the sum of the dry and propellant masses comes to 346,880 kg, while the paper quotes 352,700 kg-a difference of 5,820 kg: in the case of the second stage the calculated total is 88,900 kg and the quoted figure is 89,800 kg-a difference of 900 kg. Finally, the quoted mass of the vehicle without a payload is quoted as 445 tons: adding the dry and propellant masses gives 435,780 kg-a difference of 9,200 kg, while adding the paper's own individual stage masses gives 442,500 kg-a difference of 2,500 kg.

Referring to the second stage figures, the difference between the calculated 88,900 kg and the quoted 89,800 kg could be a result of something as simple as a typing error in the original Glavcosmos document. That would therefore give a calculated launch mass (without payload) of 441,600 kg (352,700 + 88,900 kg); 3,400 kg less than the quoted 445 tons.

It is not easy to reconcile the first stage difference of more than 5,800 kg, and therefore the question of what this represents cannot be answered.

Taking the launch vehicle's total mass, 445 tons is 3,400 kg less than the revised Glavcosmos figure (352,700 + 88,900 kg) and 9,200 kg less than the sum of the component parts. It is possible that 3,400 kg is the mass of the payload shroud.

Depending on the orbital altitude, the payload range of the Zenit-2 is from three tons to 13.74 tons when launched from

### TABLE 1

Details of the Zenit-2 Vehicle Released in 1989

Length	57 meters
Diameter	3.9 meters
Total mass without payloa	d: 445,000 kg (435,780)
First stage: 28,080 kg	dry mass, 318,800 kg
propellant mass, 352,7	00 kg total mass, kg
(346,880)	

Second stage: 8,300 kg dry mass, 80,600 kg propellant mass, 89,800 kg total mass ( 88,900)

Notes: The data in this table are taken directly from the paper *Glavcosmos Operational Space Transportation Systems*. The figures shown in parentheses are the arithmetical results of the addition rather than the totals quoted in the Russian paper.



Tyuratam. The limit is 13.74 tons to a 51 deg, 200 km orbit: for a flight to a Sunsynchronous 99 deg, 200 km orbit, the payload capability is 11.38 tons. Should the vehicle be flown from an equatorial site then the maximum payload mass to a low Earth orbit increases to 15.7 tons.

The stated launch mass of a Zenit-2 with a payload of 15.7 tons is 461 tons (thus suggesting that the mass of 445 tons includes the payload shroud). From Tyuratam the maximum launch mass would be about 459 tons.

All launches of the Zenit-2 have been from two pads at Tyuratam, but there have been long-delayed plans to introduce the vehicle for launches out of Plesetsk. The Tyuratam pads are designated 45L and 45R: 45R was destroyed during a launch failure in October 1990. The Plesetsk pads were planned to form complex 35, but because of the financial problems within the Russian space program it is unclear whether these pads will be finished or will ever be used for Zenit launches.

The same paper also gave the following accuracy of the Zenit-2 to launches into 200 km circular orbits:

altitude	±3.5 km
orbital period	±2.5 sec (±0.04 min)
orbital inclination	±2 arc-min (±0.03 deg)

In 1989 Glavcosmos issued a promotional film which shows some payload integration shots of the Zenit booster, as well as the booster being rolled out horizontally, raised to the vertical on the pad and launched.

The Zenit launcher's technical complex is designed to conduct the complete working cycle of the assembly, including check-out and test of the rocket stages after arrival at the launch site as well as the integration of the booster with the spacecraft. The technical complex (as described by the Soviets) includes:

- Assembly and test unit
- Technological block to prepare and store compressed gases and to locate thermostatic systems.
- The hangar for the transportation-installation facility and spacecraft prime mover
- Storage of spare parts for the launcher and technological [support] equipment

As with all Soviet launch vehicles, the integration and assembly is performed horizontally and the complete booster is transferred to the launch pad by rail for final testing, propellant loading and launch.

The assembly and test unit in the integration hall (hangar) is equipped with two bridge cranes and has two positions for the assembly, testing and mating of the launch vehicles and spacecraft.

During tests the pressurization of the launcher pneumohydraulic systems, the order and quality of operations of the onboard systems in the flight simulation mode, and the integration of the spacecraft with the booster are fully checked.

The time taken for the integration of a Zenit booster with its payload is said to be 80 hours and the number of specialists required to undertake the work is 60.

Once the booster has been transported to the launch complex the actual raising of the vehicle to the vertical is fully automatic, and all electrical couplings between the booster and the launch pad are completed automatically. In fact the human presence at the launch pad has been minimized almost to the point where no one is actually required.

The launch facilities at Tyuratam were built to allow up to fifteen launches each year, although the Zenit-2 has never approached this launch rate.

Using liquid oxygen and kerosene, the Russians are regularly stressing that the vehicle is "environmentally friendly," although the same comments can be made about the far older Vostok-Soyuz family of launch vehicles which has been operating since 1957.

The Russians have provided data for the down- and cross-range errors in the first stage debris landing zone. Depending upon the trajectory being flown, the impact point will be 860-1,100 km downrange from the launch site, with an error limit in downrange of  $\pm 25$  km and crossrange being  $\pm 15$  km.

The impact point for the payload fairing again depends upon the trajectory, but is 860-1,900 km downrange from the launch site with the error limit being  $\pm 55$  km downrange and  $\pm 30$  km crossrange.

Depending upon the mass of the payload, the maximum longitudinal overloads should be 4-6g and, transverse, they

should be 0.6g. During the stage separations the overloads should be 1.1g with a frequency of 9-12 Hz in the longitudinal direction and 0.4g with a frequency of 2-10 Hz in the transverse direction.

When launching payloads to a high circular orbit the Zenit-2 uses a somewhat inefficient launch profile. Taking a standard launch of a Tselina-2 ELINT payload as an example, the payload is to be launched into a 71 deg, 850 km circular orbit. An efficient launch profile would have the second stage of the Zenit-2 enter an initial transfer orbit with approximate parameters of 71 deg, 150-850 km; coast half way around this orbit; and, when approaching apogee in the southern hemisphere, the second stage engine (or the vernier system if it has sufficient thrust) would reignite to circularize the orbit.

The Zenit-2 does not follow this profile: rather it follows one which was tried and tested by the Meteor variant of the Vostok launch vehicle (8A92M) until it was retired in 1991. For Zenit the second stage is launched directly into an ascent orbit with a northern hemisphere apogee of 850 km (the southern hemisphere perigee is within the Earth's body): after the RD-120 second stage engine has been shut down the vernier engines continue to fire, providing the acceleration and attitude control. When an altitude of 850 km is reached the second stage and attached payload have

	Examples of Obje	cts Tracked	from Zenit-2	Launches	
International Designator	Object	inci deg	Period min	Altitude km	AoP deg
1994-023A	Cosmos 2278	71.01	101.97	849-855	66
1994-023B	Second stage	71.01	101.86	843-850	307
1994-023C	Motor cover	71.03	104.98	845-1,142	94
1994-023D	Motor cover	71.04	104.87	846-1,131	71
1994-023E	Motor cover	70.98	105.02	846-1,145	94
1994-023F	Motor cover	70.98	104.99	843-1,145	64
1994-074A	Resurs-01 1	98.05	97.98	661-663	93
1994-074B	Second stage	98.04	97.92	654-664	314
1994-074C	Motor cover	98.31	99.93	646-864	182
1994-074D	Motor cover	97.87	101.23	662-972	150
1994-074E	Motor cover	98.30	101.08	663-957	150
1994-074F	Motor cover	97.82	100.05	647-875	180

Note: Orbital data taken from *Worldwide Satellite Launches 1994*. AoP is the argument of perigee.

both the velocity and direction required to maintain a circular 850 km orbit.

Since the launch of the first Zenit-2 payloads into orbit, observers of the former-Soviet space program spotted a tell-tale characteristic of the launches which allowed Zenit missions to be distinguished from other launches using similar orbits (of course, this was in the days when there were no launch vehicles announced for Soviet launches). There were always four small objects tracked in orbit which had apogees which were significantly higher than those of the payload and the second stage, and the presence of these was a recognizable "fingerprint" for a Zenit-2 launch.

Initially the Russians and Ukrainians offered no explanations for these extra four objects when asked about them, but

TABLE 3

Summary of Zenit-2 Rocket Engines						
Design Bureau Yuzhnove	NPO Energomash	NPO Energomash	NPO			
Designator(s)	RD-171	RD-120	RD-8??			
Application stage verniers	11D521 First stage	11D123 Second stage	Second			
Development Period	1976-1985	1978-1985	1978-1985			
Oxidiser	liquid oxygen	liquid oxygen	liquid			
oxygen Fuel	kerosene	kerosene	kerosene			
Combustion Chambers	4	-1	4			
Thrust, kN: vacuum sea level	7,911 7,259	834	78			
Thrust, tons: vacuum sea level	806.7 740.3	85	7.95			
Exhaust Velocity, m/s: vacuum	3,350	3,432	3,350			
Specific Impulse, sec: vacuum	337	350	342			
Chamber Pressure, atm	250	166	78			
Burn Time, sec: normal maximum	140-150 165	200-315	300-1,100			
Engine Mass, kg: empty with propellant	10,663	1,125	370			
Base diameter, meters	3.99	1.954				
Height, meters	3.56	3.872				

more recent enquiries have allowed them to be identified. When the payload separates from the Zenit second stage, four solid propellant motors fire against the direction of motion in orbit to ensure a clean separation of the rocket stage and payload and also to push the rocket stage into a slightly different orbit. When the ignition of these motors takes place, a cover from each motor is separated by the force of the ignition, entering somewhat higher orbits-and these are the four extra objects seen with each launch.

Two examples of the objects tracked from Zenit-2 launches are shown in Table 2.

### **Rocket Engines for the Zenit-2**

There has been some confusion concerning the designator of the engine used on the first stage of the Zenit launch vehicle. Most Russian and Ukrainian literature refers to the RD-170 as the engine used on both the Zenit-1 strap-on boosters of Energiya and also on the first stage of the Zenit-2 launch vehicle. In 1991 this writer was told by a person from the West who regularly visits the Yuzhnoye bureau in connection with a proposed joint project with the Ukrainians, that the first stage engine for the Zenit-2 was actually designated RD-171 since it was a modifi-

> cation of the Zenit-1 engine. Since then some Russian literature has confirmed this, as has the *Sea Launch User Guide* issued by the Boeing Commercial Space Company in support of the Sea Launch program.

> The primary engine for the Zenit-2 second stage is the RD-120: like the RD-170 and RD-171 it was designed by NPO Energomash. The vernier engines for the second stage were developed by NPO Yuzhnoye, the bureau responsible for the overall development and manufacture of the Zenit launch vehicle.

> Table 3 provides a summary of the numerical data for the rocket engines used on the

### Zenit-2 vehicle.

It is planned to introduce an improvedperformance RD-172 engine for the first stage of Zenit, but it is not known when this will happen. This new engine will have a vacuum thrust of 8.307 kN (847 tons) and a chamber pressure of 255.6 atm.

# Planned Payloads for the Zenit-2

There were two proposed manned programs which did not reach flight status. One was a manned spaceplane called Uragan which was intended as a quick reaction orbital fighter, responding to any United States shuttle launches out of the Vandenberg launch site which the Russians might havesuspected of carrying either deployable or fixed military payloads which went beyond what the Russians felt was acceptable in orbit. Following the loss of the United States *Challenger* shuttle orbiter in January 1986 and the subsequent cancellation of the planned Vandenberg launches, the Russians quietly cancelled the Uragan program and transferred the cosmonauts who had been selected to either their own *Buran* shuttle program or

TABLE 4							
Launch Record of the Zenit-2 Launch Vehicle							
Launch Date	Payload	inci deg	Period min	Perigee km	Apogee km	Comments	
1985 Apr 13 Jun 21	Cosmos Cosmos	*Confirmed *64.41	l launch failur 89.88	197	Tselina-2 340	ELINT test Tselina-2 ELINT test: only debris reached orbit	
Oct 22 Dec 28	Cosmos 1697 Cosmos 1714	70.99 *70.99	101.97 94.78	850 163	854 853	Tselina-2 ELINT Tselina-2 ELINT:	
1986 Jul 10 Oct 22 sphere	Cosmos 1767 Cosmos 1786	64.88 64.88	88.52 113.29	196 190	207 2,564	Purpose unknown Atmospheric density	
1987 Feb 14 Mar 18 May 13 Aug 1 nous Aug 28	Cosmos 1820 Cosmos 1833 Cosmos 1844 Cosmos 1871 Cosmos 1873	64.83 71.01 71.01 97.03 64.84	88.82 101.94 101.95 88.27 88.82	180 849 849 179 177	252 852 853 199 255	Purpose unknown Tselina-2 ELINT Tselina-2 ELINT First Zenit Sun-synchro- attempt Purpose unknown	
1988 May 15 Nov 23	Cosmos 1943 Cosmos 1980	71.01 71.00	101.96 101.99	849 849	851 854	Tselina-2 ELINT Tselina-2 ELINT	
1990 May 22 Oct 4	Cosmos 2082 Cosmos	71.00 * Confirme	101.97 d launch failur	849 e	855 Tselina-2	Tselina-2 ELINT ELINT	
1991 Aug 30	Cosmos		* Confirme	ed launch failur	e	Tselina-2 ELINT	
1992 Feb 5 Nov 17 Dec 25	Cosmos Cosmos 2219 Cosmos 2227	71.01 71.02	* Confirm 101.97 101.96	ed launch failur 849 849	e 855 854	Tselina-2 ELINT Tselina-2 ELINT Tselina-2 ELINT	
1993 Mar 26 Sep 16	Cosmos 2237 Cosmos 2263	71.02 71.00	101.95 101.96	849 849	853 855	Tselina-2 ELINT Tselina-2 ELINT	
1994 Apr 23 Aug 26 Nov 4 Nov 24	Cosmos 2278 Cosmos 2290 Resurs-01 1 Cosmos 2297	71.01 64.81 98.05 71.00	101.97 89.55 97.98 101.97	849 212 661 849	855 293 663 854	Tselina-2 ELINT Photoreconnaissance Remote sensing Tselina-2 ELINT	
1995 Oct 31	Cosmos 2322	71.02	101.94	849	852	Tselina-2 ELINT	
1996 Sep 4	Cosmos 2333	71.01	101.94	849	852	Tselina-2 ELINT	
1997 May 20	Cosmos	* Confirme	d launch failur	e Tselina-2 EL	.INT * Laund	ch vehicle failure	

to the Soyuz-TM/Mir program.

The second proposal for a manned payload atop Zenit-2 involved a large space station ferry craft called Zarya which could carry a crew of five to six people. The Zarva program was authorized in the second half of the 1980s, but work on the vehicle was subsequently halted because of budget cut-backs. Zarya was planned to act in both manned and unmanned modes, so that it could either carry a crew to a space station or it could be a dedicated resupply spacecraft.

The main descent module would have the same general shape as the Soyuz, but would have a base diameter of 3.7 meters (Sovuz is about 2.3 meters): instrumentation, etc, would be modifications of proven Soyuz systems where possible. The launch mass of the craft would be about 13 tons and with a full crew complement it could carry a cargo of 1.5 tons: on unmanned missions the cargo load would be about 3.75 tons. After re-entry the main parachute would deploy to slow down the craft, and as the ground approached, a radio-altimeter would ensure the deployment of landing legs and a retro-rocket firing to cushion the landing. This would (hopefully!) ensure that the landing was always stable and that the spacecraft would not roll over after landing. It was intended that each Zarya spacecraft be capable of flving 10-15 times.

Details of the "Soyuz-derived" rescue vehicle which were proposed for Freedommissions strongly suggest that it would have been a direct descendent of Zarya, if not Zarya itself. The rescue-Zarva would be launched with a mass of 12 tons aboard a Zenit booster, or if carried aboard a space shuttle the mass could be reduced to 10 tons, because less propellant would be required for in-orbit maneuvers. The reduced mass for a Zenit launch was because Zarya was intended to be launched unmanned and mainly empty in order to dock with *Freedom*.

In reality, the overwhelming number of Zenit-2 launches have carried the 3,200 kg Tselina-2 ELINT satellites (all within the Cosmos program), using 71 deg, 850 km circular orbits.

During 1986-1987 there were four launches of 10-11 ton satellites which have never been satisfactorily explained. It has been variously suggested in the West that they might have been test payloads for either the Uragan spaceplane program (before it was cancelled) or a large photoreconnaissance satellite. However, these flights remain a complete mystery in reality.

The first actual flight (and, up to February 1998, the only flight) of a photoreconnaissance satellite on a Zenit-2 was the 10.6 tons Cosmos 2291, launched in August 1994. In November that year a Zenit-2 was used to launch the latest Resurs-O1 satellite to a Sun-synchronous orbit.

#### TABLE 5 Summary of Zenit-2 Launch Vehicle Failures Launch Date Satellite Comments Apr 13, 1985 Cosmos No details available Jun 21, 1985 Cosmos Second stage vernier exploded 511 seconds after launch: debris reached orbit Dec 28, 1985 Cosmos 1714 Payload shroud failed to separate, stage vernier exploded Oct 4, 1990 First stage engine exploded 3-5 seconds Cosmos after launch: pad 45R destroyed Aug 30, 1991 Cosmos Second stage engine failure Feb 5, 1992 Cosmos Second stage engine failure May 20, 1997 First stage engine exploded seconds after Cosmos launch

### Zenit-2 Launch Record

Table 4 presents a complete launch listing for the Zenit-2 vehicle, through to the beginning of 1998. Sometimes Russian or Ukrainian launch statistics also include eight extra "Zenit flights," which represent the two flights of Energiya, each with four Zenit-1 strap-on boosters: these flights are excluded from this listing.

This launch record does leave a lot to be desired from a reliability point-of-view, especially since marketing literature for the vehicle was initially inaccurate (at best; dishonest at worst) in terms of acknowledging launch failures. The flight of June 1985 placed three pieces of short-lived debris into orbit, and initially it was unclear to western observers whether this was a launch failure or an intended suborbital mission which had (accidentally?) orbited the debris. Later it became known that there had been a launch in April 1985 and that this also did not reach orbit. As a result some western writers (including this one) speculated that these might have been test flights which were intentionally sub-orbital.

It is now known from reliable Russian sources that the April and June 1985 launches were actually orbital attempts which failed. However, when Yuzhnoye issued their Zenit user's manual, they repeated the western suggestions that these were sub-orbital test flights, presumably in an attempt to hide the fact that three of the first four launches were failures.

The Yuzhnoye manual also claimed that Cosmos 1714 was intended to enter its eccentric orbit as the operational one, although western analysis showed that this was an intended Tselina-2 launch which had failed to enter the planned circular orbit.

The Ukrainian literature claims that Cosmos 1714 was intended to operate in its eccentric 163-853 km orbit in order to equate it with the flight of Cosmos 1786. Without access to internal Russian and Ukrainian documentation it is not possible to disprove this claim: however, the evidence based upon orbital analysis indicates that the claims of a successful mission are not true.

Table 5 provides a summary of the Zenit-2 launch failures. From 28 launches there have been seven which failed to either reach orbit at all or (on one occasion) failed to reach the correct orbit. This gives the Zenit-2 a success rate of only 75 percent-hardly a record which one would expect for a commercial launch vehicle which has flown for more than a decade, even though the launch rate has been low.

Following the successful return to flight in November 1992, the next two Zenit-2 launches involved malfunctions, although the satellite payloads do not appear to have been damaged.

Cosmos 2227 was launched on December 25, 1992, and approximately 24 hours

TABLE 6					
Numerical Data for the Zenit-3SL Rocket Stages					
Stage	Zenit Stage 1	Zenit Stage 2	Block DM-SL Stage 3		
Length (meters) Diameter (meters) Fueled mass (kg) Fuel mass (kg) Oxidizer mass (kg) Dry mass (kg) Engine thrust (tons)	32.9 3.9 353,800 88,200 232,000 33,600*	10.4 3.9 90,500 22,600 58,300 9,600*	6.2 3.7 17,200 4,300 10,300 2,600*		
vacuum sea level	803.9 737.4	85	8.5		

Notes These data are taken directly from the Sea Launch User's Guide, Table 2-2 and 2-3, with the exception of the figures marked \* which are derived by simply subtracting the combined fuel and oxidiser masses from the fuelled masses as appropriate.

after launch the second stage partially disintegrated in orbit: there were two further disintegrations later on December 26 and a fourth one on December 30, resulting in a total of 219 pieces of debris. The debris events were caused by an overpressurisation of the propellant tank due to evaporating liquid oxygen. The next launch on March 26, 1993, placed Cosmos 2237 into orbit: two days later the Zenit-2 second stage disintegrated in orbit, with 29 pieces of debris being tracked. Again, the satellite does not appear to have been affected and the cause of the disintegration appeared to be the same as with the Cosmos 2227 rocket body disintegration.

Following these debris events the Russian and Ukrainians have started to vent the unused propellants from the Zenit-2 second stages after separation of the payload: this action should prevent any similar debris events from subsequentlylaunched rocket stages.

### The Zenit-3 Launch Vehicle and the Sea Launch Proposal

The Zenit-3 was first described by the Soviets in 1989 as a future variant of the basic Zenit-2 vehicle. The first launch of a Zenit-3 was then scheduled for about 1993 from the Soviet Union.

The Zenit-3 takes the basic Zenit-2 and adds a third stage which is derived from the Proton-K launch vehicle's Block DM class fourth stage. Like the first two stages of the Zenit-3, the Block DM uses liquid oxygen and kerosene, although some variants have used liquid oxygen and syntin which give a somewhat better performance.

When launched from Tyuratam the Zenit-3 was described as being capable of launching 3,820 kg to geosynchronous transfer orbit or 600 kg to a geosynchronous orbit. A near-equatorial launch would permit 4,500-5,900 kg to enter geosynchronous transfer orbit and 1,900-2,400 kg to geosynchronous drift orbit. The upper limit of the drift orbit capability was a close match for the maximum mass which the far larger four-stage Proton-K could launch to the same orbit from Tyuratam.

The Zenit-based Sea Launch program is a joint venture which involves Boeing Commercial Space Company (United States), NPO Energiya (Russia), NPO Yuzhnoye (Ukraine), Yuzhmash (Ukraine) and Kvaerner A.S. (Norway):

together they make up the Sea Launch Limited Partnership.

The first flight of the Zenit-3SL vehicle is currently expected in late 1998.

Numerical details of the three stages which comprise the Zenit-3SL are given in Table 6. It will be recalled that the numerical data for the first and second stages of the Zenit-2 literally did not add up and that data is combined with the relevant

TABLE 7			
Comparison of 1989 Zenit-	2 Data and	1996 Zenit-3SL Data	
Stage 1: total mass (tons) propellant mass (tons) derived dry mass (tons) quoted dry mass (tons)	Zenit-2 352.7 318.8 33.9 28.08	Zenit-3SL 353.8 320.2 (232.0 + 88.2) 33.6	
Stage 2: total mass (tons) propellant mass (tons) derived dry mass (tons) quoted dry mass (tons)	89.8 80.6 9.2 8.3	90.5 80.9 (58.3 + 22.6) 9.6	

	TABL	L O			
Flight R	lecard of the Proton-I	K Block DN	Fourth St	ages	
Variant	Period of Operation	Proton-K Failures	Stage 4 Failures	Stage 4 Successes	Total Flight
USSR/CIS Domestic Fourt	th Stages				
Block DM	1974-1988	5	1	58	98
Block DM-2	1982-date	3	4	84	91
Block DM-2M	1994-1996	5 3 0 8	4 0 5	3	3
Block DM-5	1997	0	0	1	1
	Sub-totals	8	5	146	159
Commercial Fourth Stages	5				
Block BM1	1996-date	0	0	1	1
Block DM2	1997-date	0	0	2 3 1 7	1 2 4 1 8
Block DM3	1996-date	0	0	3	4
Block DM4	1997-date	0	0	1	1
	Sub-totals	0	1	7	8
Overall totals		8	6	153	167

Zenit-3SL data in Table 7. The newly-derived dry masses obtained from simple subtraction are in good agreement when one compares the original 1989 and the new 1996 data, and the differences can be explained by evolution of the Zenit launch system since the first flights in 1985, possibly combined with modifications especially for the Zenit-3SL variant. In flight the separation of the first and second stages is accomplished by firing small solid propellant thrusters located at the top of the first stage. The Block DM-SL is capable of restarting seven times in orbit.

Since the Zenit-3SL is planned for launch from a mobile, sea-based mobile platform, the launch site will be varied to some extent. In practical terms there are considerations like the rocket stage impact points, weather, access and command ship transit times which restrict the actual

> location. Two potential launch sites are under consideration in the Pacific Ocean: one off Long Beach, which would allow access to orbital inclinations greater than 45 deg, and one close to Kiritimati Island, which would permit access to all orbital inclinations.

> The maximum performance for a Zenit-3SL mission to geosynchronous transfer orbit is 5,250 kg.

## The Block-DM Family Launch Record

It is probable that the Block DM-SL being used for the Sea Launch program will be derived from the commercial Block DM family which has been flying aboard the fourstage Proton-K vehicle. These stages in turn derive from the Block DM variants which have seen long service in the domestic Soviet/CIS space program over the years.

Table 8 provides a summary of the flight records of the various Proton-K Block DM stages which have flown to date. Failures which are due to the basic three-stage Proton-K not reaching orbit and in-orbit fourth stage failures are shown as separate items. For domestic launches, if one excludes failures to reach orbit, the original Block DM had a success rate of 98 percent, while the Block DM-2 has a success rate of 95 percent. Overall, the domestic Block DM has had a success rate of 97 percent (146 successes from 151 orbital missions).

Of course, the commercial modifications of the Block DM have been used less frequently, and thus the failure of the Block DM3 stage on the AsiaSat 3 launch affects the statistics more than it would if there had been more launches. Overall, from the eight commercial launches, the stages have a success rate of 88 percent. Taking all of the

domestic and commercial Block DM launches together, the stage has a success rate of 96 percent.

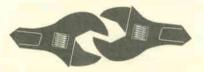
### **Final Thoughts**

The Zenit launch vehicle system has been under-used compared with the plans which were in place when it was introduced in 1985, when the Soviet Union still existed and space budgets almost guaranteed a blank check. In reality, the number of launches has been relatively small: in recent years only averaging one or two annually.

Additionally, the vehicle has continued to experience failures with the first and second stage propulsion systems: of the first four flights, three were failures, and during 1990-1992 there were three consecutive launch failures.

While Zenit will continue to fly in support of the domestic space program, but with a low launch rate, whether it will be successful as a commercial three-stage vehicle with the addition of the reliable Block DM class upper stage remains to be seen.

The Zenit-3SL third stage can be 100 percent reliable, but with unreliable first and second stages demonstrated within the CIS domestic program one cannot be certain that this unreliability will not carry forward to the Sea Launch program. Sf



# UNDER CONSTRUCTION: The KD2BD 9600 Baud Modem, Part III

### By John A. Magliacane, KD2BD magliaco@email.njin.net

n the final part of this construction series, we will discuss the alignment, testing, and use of the KD2BD 9600 Baud Modem we have just built.

### **Modem Construction**

The KD2BD 9600 Baud Modem was constructed on a single perforated circuit board measuring  $4.5" \ge 4.5"$  inches (11.5  $\ge 11.5$  cm) using point-to-point wiring between individual component leads. Perforated circuit board construction is a simple, yet effective method of prototyping electronic circuit designs, and takes only slightly greater construction time compared to building a kit from a printed circuit board design.

Integrated circuit placement is shown in Figure 1. This layout is by no means sacred, but is included as a guideline for construction. All dual in-line package (DIP) integrated circuits should be installed in low-profile sockets to ease construction and allow initial circuit testing to be performed without the risk of damaging any of the ICs used in the modem. The two low-power voltage regulator chips and all transistors may be safely wired in without the use of sockets.

### **TNC** Interfacing

The KD2BD 9600 Baud Modem was designed to interface with an MFJ modem 1270B terminal node controller (TNC).

	TAB	LE 1		
Integr	ated circuit	power co	onnectio	ns
Reference	Number	<u>+12v</u>	<u>+8v</u>	GND
U1, U2, U4, U9	TL084	Pin 4		Pin 11
U3, U6	CD4070B	Pin 14		Pin 7
U5, U15	CD4013B	Pin 14		Pin 7
U7, U16	CD4006B	Pin 14		Pin 7
U8	D4046B		Pin 16	Pin 8
U10	CD4016B	Pin 14		Pin 7
U11	LM3914	Pin 3		Pin 2
U14	CD4040B	Pin 16	**	Pin 8

The 1270B is a TAPR TNC-2 clone, and as such, uses a standard modem disconnect header arrangement to interface with external modems. Figure 2 shows how connections are made between the KD2BD 9600 Baud Modem and the MFJ-1270B or other TNC-2 clone. Users of TNCs by other manufacturers should consult technical literature pertaining to their specific TNC to determine the proper modem disconnect header connections that need to be made between the TNC and an external modem such as the one described here.

### Alignment and Testing

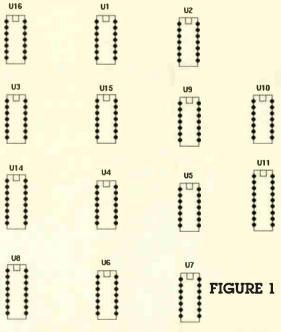
After all circuit components and IC sockets have been wired on the circuit board, alignment and testing of the modem can begin. Before installing any integrated circuits into their sockets, verify that connections made for +Vcc and GND are correct for each chip. Table 2 indicates the DC power connections for each

integrated circuit in the modem, and may be used as a reference. This test may be made using an ohmmeter. Also verify that a short does not exist between +Vcc and GND.


If all connections check out correctly, apply 12 volts DC to the modem and verify that the output voltage of each voltage regulator is correct and that the proper+Vcc voltage is being fed to each chip socket using a voltmeter. Table 1 may again be used as a reference. U8 is the only chip that is supplied with +8 volts. All others are supplied with 12. If all is found to be correct, power can be removed, and all chips may be carefully inserted into their proper sockets.

Connect the modem to the host TNC and connect power to the modem. Adjust both R70, the FSK deviation control, and R71, the FSK Center Frequency adjust control, to mid-position. An oscilloscope attached to the FSK Output connection of the modem should display a pseudorandom serial data stream. If a high impedance audio amplifier and speaker or audio signal tracer is placed at this point, a hissing sound should be heard if the modulator is working properly.

Audio loop back testing can be accomplished by connecting the modem's FSK Output to the modem's FSK Input connection. This permits alignment and testing of the demodulator using the modulator section of the modem as a test signal source. With a high impedance voltmeter, measure the DC voltage at U1A pin 1 with respect to ground. Adjust the Slicer Level control, R7, until the voltage seen at U2A pin 2 is the same as what is seen at U1A pin 1. Temporarily remove the audio loop back connection, and connect a frequency counter to pin 3 of U8. Adjust R23 until the counter reads 9600 Hz. Reconnect the audio loop back



Parts placement of DIP ICs used in the KD2BD 9600 Baud Modem.



connection. At this point, the Data Carrier Detect (DCD) LED should be lit and the Signal Quality meter should show significant up-scale deflection.

connections for other TNCs.

With a dumb terminal or computer running a terminal emulation software package connected to the TNC, set the TNC's full-duplex parameter ON (FULLDUP ON). Proper operation of the modem may be had by trying to establish a connection with the callsign assigned to your TNC. The throughput experienced should be flawless.

1.

### TNC-2 Modem Transceiver Disconnect Interfacing

Proper interfacing between any 9600 baud FSK modem and transceiver will vary depending on the transceiver circuit design and the make and model of the transceiver. Mike Curtis, WD6EHR. authored a 9600 Baud Packet Handbook that describes 9600 baud packet communications, including modem connection points as well as modifications to popular transceivers. Mike's handbook was widely distributed electronically via packet radio BBSs several years ago, and is probably available today via the Internet.

Many Internet sites contain 9600 baud circuit modifications and connection points for 9600

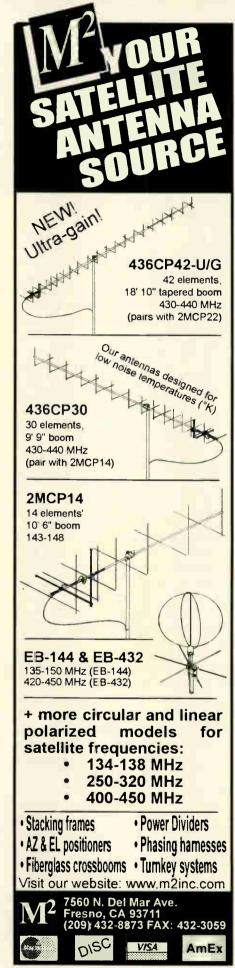
baud modems for many different types of transceivers. The proper transceiver interfacing methods or transceiver circuit modifications are left to the expertise of the reader, but the following general information should be of use regardless of the specifics of the radio transceiver used in conjunction with this modem.

14

FSK signals are tapped off from the receiver's FM detector prior to any deemphasis circuits or DC blocking capacitors. The input impedance of the KD2BD 9600 Baud Modem is high, so the modem

(Continued on page 60)

Varactor Bias FIGURE 3 TX Data From Modem To Oscillator 47k A simple RC isolation network is required to 10005 connect the FSK Output of the KD2BD 9600 Baud Modem to the varactor of an FM voice transmitter to generate an FSK signal at **RF** frequencies. Isolation Networ



World Radio History

23



By Lawrence Harris lawrenceh@peverell.demon.co.uk

## **Decoding Weather Satellite Imagery**

y own receiving station is a converted garage within the bottom level of our house. When we gave up the car (yes, this can happen), Marion, my wife, suggested that I move my receivers and computers from the downstairs passage-way into the new room-and I needed no persuasion. Re-routing the antenna cables produced a very comfortable "shack" where I now have at least one scanner almost permanently monitoring selected frequencies. Many of my visitors are from the media, and all express amazement that one can actually listen-in to the satellites, and even collect "live" pictures. I find their surprise to be surprising, now that satellite television is fairly commonplace.

For those unfamiliar with the monitoring of satellites in general, and weather satellites in particular, it is important to make a significant distinction at this point. There is a big difference between "monitoring" and "decoding." My monitoring scanner is a 300-channel Radio Shack PR-2004 (known in the UK as a Tandy PR-2004). This can be fed by either a roof-mounted 137 MHz crossed dipole or by a discone (a wideband antenna) that sits in the loft, three levels up.

When I do monitoring, I have this receiver scan a narrow or wideband of selected frequencies, depending on which antenna I have connected. Using the discone and a wideband preamp, I can log several easily identifiable satellites. Tracking software, updated with new Kepler element sets, allows me to monitor many satellites which transmit on frequencies to which I can tune.

For this purpose-monitoring-the scanner is perfect. Many other scanners are equally excellent, so it is not an easy choice for a newcomer to make when considering the purchase of a scanner. When the satellite is heard with this type of scanner, we hear less than half the full signal. General purpose scanners have their circuitry designed and optimized for the reception of utility transmissions, usually of terrestrial origin, and are therefore likely to have an

### Timestep Track II for Wi **FIGURE 1** NOAL12 NOAL14 N 68.96° 40.34° 2 -71.31° -22.47° -29.85°S 55.10°N NOAA14 NET.-5 40.34° 297.33° 295.92\* -13.16\* E1 -22.27 +++ +++ Disable 47.01°N 1.95°S Lat : 20:39:48 Long: 137.57°E 102.22°E 80.48°W 127.71°W 15/03/91 Rise + + + +++ NUM For Help, press F1

Meteor 3-5 footprint around mid-March-south-bound during the day

internal intermediate frequency (IF) bandwidth of about 15 kHz. The signal from the satellite contains information occupying some 35 kHz bandwidth, and it can occupy even more when the relative movement of the satellite (Doppler effect) is taken into account.

As a result of this, only a small amount of the information content of the signal actually gets through the receiver's electronics. The sound emanating from the speaker may seem quite powerful during a high elevation pass, but it is merely a distorted replica of the original rich melody generated by the onboard electronics and containing such a wealth of information.


Consequently, to actually "decode" the telemetry from weather satellites we must enter a new ball park. Special receivers, designed to minimize interference and to extract the complete image information, are a necessity if a quality picture is to be decoded from the telemetry. It is this subject-the design of weather satellite receivers versus general purpose receivers-which the beginner to weather satellite monitoring finds so daunting-and about which I am asked most often by enquirers.

To produce a quality image you must either construct or purchase a weather satellite receiver. Advertisements for some of these are carried in *Satellite Times*, and *View from Above* will periodically refer to the appropriate manufacturers.

### Meteor 3-5 rests

While NOAA's 12 and 14 satellites transmit continuously on 137.500 and 137.620 MHz respectively, the Meteor 3-5 weather satellite, controlled by the Commonwealth of Independent States, operates in a different manner.

The plane of its orbit slowly rotates with respect to the sun, so there are regular periods when this plane coincides with local twilight–the day/night boundary. At such times, the satellite's power systems receive a reduced amount of solar illumination, and on some of these occasions the satellite controllers switch off the APT transmitters–137.850 MHz goes silent. When I do monitoring, I have this receiver scan a narrow or wideband of selected frequencies, depending on which antenna I have connected. Using the discone and a wideband precmp, I can log several easily identifiable satellites.



Meteor 3-5 1520 UTC Nov 27, 1997


A message from Mike Kenny of Satellite Engineering, Bureau of Meteorology, in Melbourne, Australia, informed the weather satellite newsgroup on the Internet that Meteor 3-5 would be switched off between February 10 and March 10. This is the current period during which its orbital plane crosses the twilight zone. By mid-March the satellite is passing south-bound during the day, and experiencing increased levels of illumination-see figure 1.

To illustrate the twilight illumination effect I delved into my recent records to identify one of the first and last Meteor images from the November 1997 to February 1998 season.

Figure 2 shows the twilight region on the eastern side of the image as Meteor 3-5 was moving northwards into evening twilight during late November. Figure 3 shows the twilight region on the western side of the image during early February, when Meteor 3-5 was moving northwards into the morning twilight. The images themselves show some jitter, presumably caused by wear-and-tear of the scanning equipment on the satellite.

### One small zero for a GOES

On February 2 at approximately 1500 UTC, the Information Processing Division (IPD) implemented a change in all the WEFAX header annotations to accommodate a two character satellite ID requirement if and when GOES-10 becomes operational. The change will be implemented for the current satellites. GOES-8 is now GOES-08 and GOES-9 is GOES-09. The Binary Coded Header remains the same.



Meteor 3-5 1008 UTC on Feb 9, 1998

### ESA and EUMETSAT fund METOP and EPS

The European Space Agency (ESA) and Europe's weather satellite organization (EUMETSAT) have released an "Authorization To Proceed," to the European industry allowing all planned activities to start on the METOP spacecraft. METOP is the METeorological Operational Polar satellite system, the European contribution to the polar satellite constellation. EPS is the EUMETSAT Polar System, which comprises the space segment, launches and operations related to the METOP satellites.

The instruments on METOP will pro-



Fengyun-2 evidently scans the earth every hour-including those hours when the sun is on the other side of the earth (as seen from Fengyun-2)-resulting in some very dramatic imagery. Figure 5 shows the effects of such scans.

duce high-resolution images, vertical temperature and humidity profiles, and temperatures of the land and ocean surface on a global basis. Also on board the satellites will be instruments for monitoring ozone and wind flow over the oceans. This instrument payload will be of significant value to meteorologists and other scientists, particularly those studying the global climate. The first launch–METOP-1–is planned for 2003 as part of an international joint system in cooperation with the USA.

### Regular pictures from Fengyun-2

I recently reported on the work being done by NASA to get images from the Chinese geostationary weather satellite Fengyun-2 on to the web for use by meteorologists and researchers. Patrick L. Coronado of NASA's Goddard Space Flight Center told me that his group was working to achieve this objective. Dr. James C. Dodge is the Program Manager of the Global Data Integration and Validation Science Division, at the Office of Earth Science, NASA Headquarters, and he contacted me to advise of test images available for me to view on a recently setup Internet site.

Access is currently available via a link on Geoff Chester's web page at:


http://climate.gsfc.nasa.gov/ ~chesters/goesproject.html from where the option fulldisc GMS, FY and GOES is available. The link to FY leads to a selection of Fengyun-2 images, including both visible and infra-red imagery of 4 km resolution.

Jim told me that they had just begun experimental reception of Fengyun-2 imagery and that they expect to begin routine operations around March. The Chinese are not yet calibrating their images, but NOAA is helping them. Jim expects image navigation, which is already reasonable, to improve when the Chinese begin a routine official direct broadcast service. Jim has

agreed to inform me as this service becomes fully operational.

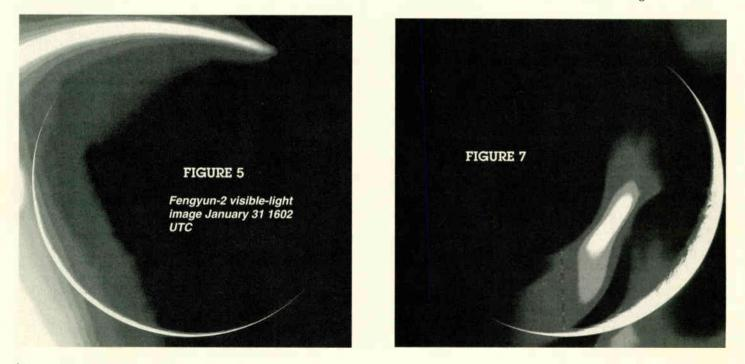
Fengyun-2 evidently scans the earth every hour-including those hours when the sun is on the other side of the earth (as seen from Fengyun-2)-resulting in some very dramatic imagery. Figure 5 shows the effects of such scans.

The Peoples' Republic of China founded the National Satellite Meteoro-



logical Center (SMC) on July 1, 1971, as a scientific research and operational facility affiliated to the State Meteorological Administration.

To complete this sequence of Fengyun-2 images, I also collected the sunset and sunrise images-see figures 6 and 7-which show the crescent earth as seen at 1402 UTC with the sun near sunset and at 1902 UTC when the sun is rising.



Those who have experimented with the use of conventional cassette recorders for recording APT audio output (the subcarrier content) from a weather satellite receiver, will know that the input level (coming from the receiver) has to be set low enough to prevent the recorder's electronics from activating the automatic gain control (AGC).

From the UK, I can collect images directly from Meteosat-6, which also disseminates selected images from GMS-5, GOMS and GOES-8. GMS-5 covers areas not far from the longitude of Fengyun-2, so images at similar times show the weather systems from a different perspective.

### Correspondence


Mail from distant lands is always welcome, and several correspondents have e-mailed me during their travels abroad. A message from Ben Ramsden in Malavsia told me he had successfully received polar orbiting weather satellite pictures. He purchased a Minidisk recorder/player to record the receiver's audio on location. Being

smaller than a traditional "Walkman" and having a built-in rechargeable battery, they are potentially ideal for mobile usage during weather satellite monitoring. Ben's main concern was whether the analog-to-digital (A/D) and D/A conversion would degrade the receiver's audio signal in a way which might be detrimental to picture quality.

Those who have experimented with the use of conventional cassette recorders for recording APT audio output (the subcarrier content) from a weather satellite receiver, will know that the input level (coming from the receiver) has to be set low enough to prevent the recorder's electronics from activating the automatic gain control (AGC). Too high a signal and the recorder filters out a portion of the spectrum with consequent loss of detail.

Because of Malaysia's location, there are very few passes to choose between, and NOAA-12morning/evening passes are near dawn/dusk, so the visible image is either missing or of low level. Ben says NOAA-14 telemetry is "almost unreceivable" due to a local taxi company on or near 137.620 MHz, but Meteor 3-5 signals are OK if you monitor during daylight hours.

Ben comments that weather satellite



22MG 81 0000 8991 MA

GMS-5 (the GMSS infra-red format transmitted by Meteosat-6) on Jan 30 at 0900 UTC Note the active weather system over northwest Australia, seen by both GMS-5 and FY-2.

monitoring has an uncertain legal position in Malaysia, so he doesn't wish to stand in high places with funny aerials.

Ben suspects that the NOAA-14 image lacks detail in certain areas having similar color. He commented that edges show up very well; northern Malaysia, Thailand, Cambodia, Laos and Vietnam "are very clear," including lakes and river estuaries. Ben expects to be "moving on" soon, so plans to get a few more images before leaving.

### Frequencies


NOAA-14 transmits APT on 137.620 MHz NOAA-12 transmits APT on 137.500 MHz NOAAs transmit beacon data on 137.770 or 136.770 MHz

METEOR 3-5 transmits APT on 137.850 MHz when in sunlight (except for scheduled rests)

**OKEAN-4** and SICH-1 sometimes transmit APT briefly on 137.400 MHz

GOES-08 and GOES-09 use 1691.0 MHz for WEFAX ST

Ben Ramsden's NOAA-14 image from January 31 0750 UTC from Pinang, Malaysia





magliaco@email.njin.net

# Money Talks, Spectrum Walks

n late January, the Telecommunications Authority in the country of Guatemalaauctioned off four frequencies between 430 and 435 MHz for commercial use, despite their use by amateur radio operators in that part of the world. Amateurs in the region have been trying to convince authorities not to auction spectrum that is shared by amateurs to commercial users for over a year, but as is often the case, the money that could be gained through such a frequency auction spoke much louder than reasonable arguments by hams against the selling of spectrum

rights to the highest bidder. Mexico also recently lost UHF amateur band spectrum to commercial interests, and this appears to be the disturbing trend.

Although the 430 to 435 MHz spectrum loss in Guatemala does not directly effect OSCAR satellite communications, a precedent has now been set, and just as arguments against such an auction by amateur radio operators largely fell on deaf ears, there is no guarantee that frequencies within the 435 to 438 MHz UHF amateur satellite sub-band will not be auctioned off to the highest bidder in the future.

The implications of frequency auction involving spectrum used by OSCAR satellites are staggering. While commercial interests buying rights to UHF spectrum are primarily concerned with short-range communication services, it is well known that even low-power transmissions can be relayed half a world away via a transponder




Image of a 10-person Jamesway uploaded to the KITSAT-OSCAR-25 satellite by Andre Phillips, VK0MAP, during his recent stay at the South Pole. A heating unit is visible to the right.

carried on-board a communication satellite in earth orbit. Clearly, something needs to be done to prevent future spectrum grabs that affect worldwide amateur satellite communications if OSCAR satellites are to continue to utilize spectrum that is not exclusively allocated to the amateur radio service.

The situation is not all doom and gloom, however. Frequency allocations used in amateur radiosatellite communications did fare well at the World Radio Conference held in Geneva, Switzerland, late last year. WRC97 delegates did agree to upgrade the Earth Exploration Satellite Service from secondary to primary at 1215 to 1300 MHz. This service should have only minimal impact on amateur use of 1240 to 1300 MHz, but more to the point, the presence of these satellites reduces the possibility that other, less-compatible services might later be introduced into this band.

### More South Pole Activity on the Pacsats

Andre Phillips, VKOMAP, was active on the KITSAT-OSCAR-25 satellite from the South Pole in late January and early February this year. Andre is a New Zealander who is no stranger to the Antarctic. He has traveled to the South Pole on a number of occasions in the past, and helda keen interest in communicating via the digital OSCAR satellites from the southern polar region of the globe.

During his latest stay, Andre exchanged many messages and several image files with amateurs around the world via the KITSAT-OSCAR-25 satel-

lite. One such message is shown in Table 1. Figure 1 is an image Andre uploaded to KO-25 showing a ten person "Jamesway" accommodation module. Andre reported that such modules have a very basic construction, are surprisingly comfortable with each module having its own heating system, and are only used during the summer. Andre concluded his satellite activities and returned home in mid-February.

### SEDSAT-1 Slated for July Launch

The Students for the Exploration and Development of Space Satellites (SEDSAT-1) is a student project whose goals are to design, build, and fly a microsat class satellite. The project is managed and primarily composed of students from the University of Alabama's (Huntsville) (UAH) Students for the Exploration and Development of

Of particular interest to amateur radio operators is the fact that SEDSAT-1 will carry an analog and a digital communications transponder in addition to a high-resolution earth imaging camera. Table 2 lists the tentative frequencies to be used by SEDSAT-1.

### TABLE 1

A message sent to John Magliacane, KD2BD from Andre Phillips, VK0MAP via the KITSAT-0SCAR-25 satellite during his stay at the South Pole earlier this year:

To : KD2BD From: VK0MAP Time: 025819UTC Date: 22 Jan 1998

South Pole Station Antarctica

Hello John,

Thanks for the brief mention in SpaceNews and it would have been fun to chat direct with Ron when he was down here. Most of your article comments apply to this station as well. The rig here is a Kenwood TS-790A with PacComm Tiny 2. It all works very nicely I must say. The up/downlink antennas are a couple of Lindenblads fashioned from no. 8 fencing wire and they do an excellent job. I get a solid 5+ minutes of connect time per pass. At the Pole UO-22, KO-25 and POSAT all rise to an elevation of 34 degrees, and KO-23 to 12 degrees.

As I write there is a Herc taking off outside. They pass only a few hundred feet from my window and are an impressive sight, especially when occasionally generating condensation trails right from ground level. We get 2-5 Herc flights in per day.

#### 73's Andre VKOMAP/VK5AAP/ZL3AW

Andre Phillips Dept of Astrophysics & Optics UNSW, Sydney, NSW Australia, 2052 ph: (61.2) 9385-5003, fax: 9385-6060

WWW: http://www.phys.unsw.edu.au/astro.html (UNSW Astrophysics) http://www.phys.unsw.edu.au/~mcba/aasto (AASTO project) http://www.phys.unsw.edu.au/~mgb/jacara.html (Antarctic astronomy)

Space (SEDS) organization. The project manager is Dennis Wingo, KD4ETA, a physics student at UAH, and a staff member of the UAH Center for Space Plasma and Aeronomic Research and the Consortium for Materials Development in Space.

Of particular interest to amateur radio operators is the fact that SEDSAT-1 will carry an analog and a digital communications transponder in addition to a highresolution earth imaging camera. Table 2 lists the tentative frequencies to be used by SEDSAT-1.


SEDSAT-1 was originally to be deployed from the space shuttle on mission STS-85 from a cannister attached to a 12-mile (20km) tether. The tether deployment would have released SEDSAT-1 into an orbital altitude much higher than that of the space shuttle, but problems experienced with tether experiments carried onboard previous space shuttle missions forced NASA to cancel the tether deployment system for SEDSAT-1.

Instead, SEDSAT-1 will be launched on a Delta-II Booster rocket that will place the spacecraft into a 500 km x 1000 km low-earth orbit having an inclination of 31 degrees. This orbit is expected to provide a much longer orbital lifetime than what would have been possible through the space shuttle tether deployment. The lower orbital inclination, however, will limit the communications access to temperate latitudes of the earth.

SEDSAT-1 differs from previous satellites carrying digital transponders in that it will make use of an uplink in the 23-cm



Early SEDSAT-1 logo showing deployment through a tether attached to the space shuttle. The satellite will instead be launched on a Delta-II Booster rocket in July.



Stacy Mills, W4SM, reports that AMSAT-OSCAR-10's signals have improved and are quite strong even at apogee, except for periods of deep signal fading which can be largely corrected by changing the ground station's antenna polarization.

amateur band rather than the 2-meter band. Ten to 25 watts of transmitter power plus a medium gain antenna system capable of tracking the satellite across the sky are recommended for successful communications with the satellite.

During periods of 9600 baud operation, a standard 9600 baud FSK modem, such as the KD2BD 9600 Baud Modem described in Satellite Times, will permit access to the digital communication transponder carried onboard SEDSAT-1. Higher downlink rates will be used primarily for transmitting digital imcaptured ages by SEDSAT-1 earth imaging camera to ground stations wishing to receive them.

### AMSAT-OSCAR-10 Doing Better

StacyMills,W4SM,reports that AMSAT-OS-CAR-10'ssignalshave improved and are quite

strong even at apogee, except for periods of deep signal fading which can be largely corrected by changing the ground station's antenna polarization. These findings suggest strongly that AMSAT-OSCAR-10 has switched (glitched) itself to its high-gain antennas. There is probably a component of Z-axis wobble accounting for the signal fading. As illumination improves, the FMing heard earlier in the year seems to have disappeared. The switch to the high-gain antenna would also explain the often poor signals near perigee when the squint angle is particularly bad and the high-gain antennas are pointed away from the earth.

AMSAT-OSCAR-10's apogee has moved and is currently located in the northern hemisphere (ArgP > 180). AO-10's apogee



Exterior via of the SEDSAT-1 satellite. Solar cells will be mounted on each facet of the spacecraft to power the spacecraft electronics.

will continue to rise higher to the north for the rest of 1998, peaking at ArgP = 270 in December.

### FUJI-OSCAR-20 Memory Glitch

A memory error was detected in the onboard computer system of the FUJI-3 (FO-29) satellite in January. FO-29's spacecraft operating software was reloaded, but the process took longer than expected due to a poor uplink budget efficiency. All previously published operating schedules for FUJI-OSCAR-29 have been canceled because of this problem, and until the situation is fully resolved, the satellite is expected to remain in analog mode (Mode JA) continuously until further notice.

### Mir Amateur Radio Status

Miles Mann, WF1F, reports that the Mir packet radio Personal Message System (PMS), and the SAFEX-II repeater were turned off recently as a result of difficulties being experienced with the amateur radio hardware on Mir plus the crew's very busy work schedule. The operating parameters programmed into the terminal node controller on Mir were lost in December last year and need to be correctly reset. Ground stations should avoid using the Mir PMS under these conditions until the TNC has been properly reprogrammed.

Look for announcements made in AMSAT NewsServicebulletinsand in weekly *SpaceNews* reports for the latest information on the amateur radio activity taking place from the *Mirspacestation*.

### TABLE 2

### **SEDSAT-1** Frequencies

Mode A Linear Transponder: Uplink:145.915 to 145.975 MHz Downlink:29.350 to 29.410 MHz

Mode L Digital Transponder: Uplink:1268.250 to 1,268.100 MHz accepting digital FSK data at rates of 9.6, 19.2, 38.4 and 56 kbit/sec.

Downlink: 437.850 to 438.000 MHz transmitting digital FSK data at rates of 9.6, 19.2, 38.4 and 56 kbit/sec.

Tentative frequency for use by the SEDSAT-1 satellite slated for launch in July. The RF output of each transponder will be 3 watts average and 15 watts peak.



# BRITAIN'S BEST SELLING RADIO MAGAZINES



Every month Short Wave Magazine has essential information on scanning, decoding, maritime beacons, propagation, satellites, broadcasting and much more. In fact it has all the information a short wave listener could possibly want.



*Practical Wireless* has features on new products, antennas, packet radio, HF band, vintage radio construction and many other topics as well. It's the monthly magazine no radio amateur should be without.

Buy both of Britain's best selling radio magazines in the U.S. from Grove Enterprises, Inc. **PW - \$45, SWM - \$45. Together - \$80.** Call to order: 1-800-438-8155. Fax: 704-837-2216. Visit our web site at www.grove.net



kstein@erols.com

# **ARIA Performs Last Atlas Tracking Support**

he U.S. Air Force Advanced Range Instrumentation Aircraft (ARIA), from the 452nd Flight Test Squadron based at Edwards Air Force Base, California, performed their last tracking support for Lockheed Martin's Atlas launch vehicle on January 29, 1998.

The Air Force successfully launched the Lockheed Martin Atlas 2A rocket carrying a classified military payload from the Cape Canaveral Air Station, Florida, on January 29, 1998. The mission, designated AC-109, carried a secret spacecraft designed and built by the U.S. National Reconnaissance Office (NRO).

The Atlas vehicle left Cape Canaveral and headed straight up the U.S. east coast shoreline in a northeast direction as tracking stations in Bermuda, Virginia (Wallops Island), and New Hampshire monitored downlink telemetry from the booster's S-band system (2203.0 MHz, and 2206.0 MHz).

The vehicle continued climbing into a high inclination orbit and soon headed out-of-range of all tracking stations and was picked up by two ARIA aircraft. The two ARIAs, EC-135 aircraft (converted Boeing 707s), were positioned to monitor the deployment of the NRO satellite about 70 minutes and 16 seconds after launch. Orbital information for NRO or Department of Defense payload is classified, so you won't find any NORAD two-line elements for these types of flights.

In the future, Atlas tracking support will be performed by NASA's Tracking and Data Relay Satellite-1 (TDRS-1), or a tracking station located on Ascension Island in the Atlantic Ocean.

The ARIAs are a personal favorite of mine to monitor in the HF band. If you have an HF receiver with upper side band (USB) you can sometimes catch the ARIA's supporting satellite and missile launches from numerous sites around the world. Here are some of frequencies used by ARIA:

### Pacific Missile Range HF Frequencies

Mode is upper side band (USB) and frequency in kHz.

3162	4486	4760	5700	5822	6820	6889	7705
9029	9212	10272	1035	52 105	510 10	660	
10804	1151	0 132	18 13	3756 1	3900	14987	15021
15763	1579	3 174	28 19	9303 1	9640	20261	22760

Common callsigns heard in these HF nets include: Abnormal 10, Abnormal 20, ARIA 1, ARIA 2, and ARIA Control.

### Update on NASA's Mir VHF Network

NASA's network of *Mir* VHF groundstations (Dryden Flight Research Center-DFRC, Wallops-WPS, and White Sands Complex-WSC) now provide "VHF-1" support to the *Mir* complex (139.208 MHz uplink/143.625 MHz downlink) and "VHF-2" support to the Soyuz spacecraft (130.167 MHz uplink/121.750 MHz downlink).

### Mir VHF-1 Support

DFRC has two fully redundant systems (quad Yagi prime and dual Yagi backup). DFRC plans to replace the dual Yagi with a quad Yagi if the level of support justifies the upgrade. WPS installed a quad Yagi as their new prime system in June 1997. The original single Yagi has been retained for backup. The WSC system was installed in June 1997. WSC has a quad Yagi with dual equipment strings. WSC may be upgraded to add a second quad Yagi for backup if there is a requirement for full redundancy.

### Soyuz VHF-2 support

All three stations implemented a capability to "only" monitor Soyuz downlink in June 1997. Stations do not have clearance to transmit on VHF-2, unless there is an emergency. DFRC has a quad Yagi prime with a single Yagi as backup. WPS and WSC have a single Yagi with no backup.

Currently WPS and WSC are scheduled to support *Mir* VHF communications for all passes above 5 degrees. WPS and WSC average between 12 to 14 passes daily (6 to 7 per station). DFRC is only scheduled on request from Mission Control Center-Moscow (MCC-M). All three stations support *Mir* passes even during crew sleep periods in case of an emergency. Future plans could see all three sites automated for remote operations to free up staff and resources for other projects.

	T	ABLE ONE	
Six Month Pass	Summary (As o	f August 20, 199	7)
	DFRC	<u>WPS</u>	<u>wsc</u>
March	35	69	N/A
April	11	45	N/A
May	40	57	N/A
June	41	102	35 (since 6/25/97)
July	63	206	134
August	10	118	84
Site Totals	200	597	253
Grand Total	1.050		Statute the still

How many Mir passes do you monitor per month?

### Change on 75 Meter AMSAT Net

After eight years of service as Net Control Station (NCS) of the East Coast 75 meter AMSAT net, Ron Long, W8GUS, is retiring to pursue other activities.

Ron has groomed his successor, Al Tribble, W3STW, well. Al has been serving as Assistant NCS for some time now. As a reminder, this net meets on or about 3.840 MHz each Tuesday evening at 9:00

Orbital Sciences Corporation (OSC) successfully launched their second Taurus launch vehicle on February 10, 1998, carrying the U.S. Navy's Geosat Follow-On (GFO) satellite along with two Orbcomm satellites.

p.m. Eastern time (0200 UTC). It is followed at 9:00 p.m. Central time (0300 UTC) by the Mid-America AMSAT Net, and at 9:00 p.m. Pacific time (0400 UTC) by the West Coast AMSAT Net.

### New GEOSAT Follow-on Satellite Launched

Orbital Sciences Corporation (OSC) successfully launched their second Taurus launch vehicle on February 10, 1998, carrying the U.S. Navy's Geosat Follow-On (GFO) satellite along with two Orbcomm satellites. The launch took place at 5:20 a.m. Pacific time (1320 UTC) from Vandenberg Air Force Base (VAFB), California, launch pad 576E.

The 368-kg GFO satellite, built by Ball Aerospace & Technologies Corp. (BATC), will perform precision ocean altimetry by measuring variations in sea surface elevation which result from geotropic ocean currents. GFO has a design life of eight years, operating in a 779 x 790 km orbit inclined 108 degrees to the earth's equator.

The San Diego-based Space and Naval Warfare Systems Command (SPAWAR) Meteorological and Oceanographic Systems Program Office is responsible for the acquisition and launch of GFO. The first commands by NAVSOC, Laguna Peak, California, were successful and initial telemetry was received and being evaluated.

The three payloads started separating from the Taurus third stage about 14 minutes after launch, out-of-range from any ground stations. A playback of telemetry containing spacecraft separation data was to be downlinked to a ground station in McMurdo, Antarctica, about 30 minutes after launch, but "no RF signal was observed" on the 2288.5 MHz S-band downlink. Later, the U.S. military's North American Aerospace Defense Command (NORAD) confirmed separation of all three payloads from the Taurus vehicle. McMurdo's lack of acquisition is being investigated.

### **Mission Downlink Frequency Assignments**

137-138.0 MHz	Orbcomm Telemetry
150.000 MHz	GFO Doppler Beacon
401.1 MHz	Orbcomm Doppler Beacon
450.0 MHz	GFO Doppler Beacon
2207.5 MHz	GFO Telemetry
2269.5 MHz	Taurus Telemetry
2288.5 MHz	Taurus Telemetry
5765.0 MHz	Taurus Tracking Transponder
13495.0 MHz	GFO Radar Altimeter

### X-33 Range Operations Under Development

NASA's X-33 Technology Demonstrator remains on schedule for its first flight in March 1999 from Edwards Air Force Base, California. High-mach flights will end at Malmstrom Air Force Base, Montana, and low-mach flights will end at Michael Army Air Field, Utah. NASA's Dryden Flight Research Center at Edwards Air Force Base, California, will provide mission control, telemetry, uplink, and range safety operations. Telemetry downlink and command uplinks are redundant at all landing sites.

The plan is still to have three flights to Michael Army Air Field,

Utah, and five flights to Malmstrom AFB. Reentry plasma RF signal attenuation is an issue; thus L-band support is still under investigation. The possibility of remote tracking sites at Michael Army Airfield is also being investigated.

### Low-Mach Flights

**Engine Cut-off** Downrange Altitude **Duration of Flight** Landing Site

#### **High-Mach Flights** Engine Cut-off

Downrange Altitude **Duration of Flight** Landing Site

175 seconds 100 miles 165,000 ft (31 miles high) 14 minutes

Michael Army Air Field, Utah

195 seconds 140 miles 250,000 ft (47 miles high) 24 minutes Malmstrom Air Force Base, MT

#### X-33 Test Frequency List Edwards AFB, California 116

canarao m bi oumormu	
116.400	Automatic Terminal Information Service
120.700	Tower
121,800	Ground Control
123.325	ARIA Dispatch
141,100	Army Aviation
236.600	Tower
239.800	Metro
267.800	ARIA Dispatch
269.900	Automatic Terminal Information Service
304.000	Command Post
318,100	Tower
339.900	Army Aviation
341.600	Metro
372.200	Pilot-to-Dispatcher
390.100	Ground Control
350.100	dround control

#### Michael AAF (Dugway Proving Ground), Utah 36 100 **Range Control**

0.100	riungo control
126.200	CTAF
134.100	Clover Control
248.200	Fire Sta
301.700	Clover Control

### Malmstrom Air Force Base, Montana

121.800	Ground Control
124.500	Tower
239.800	Metro
252.900	Tower
269.900	Automatic Terminal Information Service
271.900	Helicopter Operations
275.800	Ground Control
311.000	Command Post
321,000	Command Post
372.200	Pilot-to-Dispatcher

### And Finally ...

As mentioned earlier in the ST Downlink column, it was learned in early February that B.J. Arts-WTON, known as BJ to all of his friends, passed away in his home town of Hibbing, Minnesota. BJ had been very active on the satellites and the VHF bands. He will be missed by all of his friends around the world.

This month's column is dedicated to the memory of our good friend B.J. Arts, WTON.

### NASA's X-33 Technology Demonstrator remains on schedule for its first flight in March 1999 from Edwards Air Force Base, California. High-mach flights will end at Malmstrom Air Force Base, Montana, and low-mach flights will end at Michael Army Air Field, Utah.

### Satellite Listening Post Intercepts

All times are in UTC.

i di diffest	
AM	Amplitude Modulation
APT	Automatic Picture Transmissions
ARIA	Advanced Range Instrumentation Aircraft
bps	Bytes per second
CPSK/PM	Coherent Phase Shift Keying/Phase Modulation
DoD	Department of Defense
FM	Frequency Modulation
FSK	Frequency Shift Keying
М	MHz
Mil	Military
NASA	National Aeronautics and Space Administration
Navsat	Navigation satellite
NFM	Narrowband FM
NOAA	National Oceanographic and Atmospheric Administration
NRO	National Reconnaissance Office
Ops	Operations
Pax	Passengers
PKT	Packet telemetry
RHCP	Right hand circular polarization Skewed Differential Phase Shift Keving
SDPSK UHF	
USB	Ultra High Frequency Upper Sideband
000	opper oldeballd
K6820.0	ARIA CONTROL, ARIA 1, ABNORMAL 10 heard preparing to track
10020.0	launch of Delta/Iridium mission number 7 at 1300 using USB
	mode. (Keith Stein-Woodbridge, VA)
M121.600	
101121.000	NASA 923 (T-38 aircraft, tail number N932NA) heard cleared to
1404 750	Ellington Field, TX, AM mode. (Sandy-Denver, CO)
M121.750	Astronaut Bonnie Dunbar heard aboard space shuttle Endeavour
	talking with Anatoli Solovyov on Mir during leak checks before
	opening the Mir hatch, between 2143-2147, NFM mode. (Roger
	Iveson-Hawes, North Yorkshire, England)
M123.125	NASA 921 (T-38 aircraft, tail number N921NA) on the ground
	doing some radio checks with NASA Flight Ops. JOSA 708 calling
	NASA Flight Ops at 1700. They were inbound to Ellington Field,
	TX, with 4 pax (Chris Parris-Conroe, TX)
M124.200	NASA 8 heard (Beech 200, tail number N8NA) landing at Wash-
	ington National Airport, 2000, AM mode (Ronald Perron-Glen
	Burnie, MD)
M125.650	NASA 8 departed Washington National to Baltimore Washington
	International (BWI) at 1400, AM mode. M119.7 also heard .
	(Perron-MD)
M126.650	Weather 1, a LJ-35 aircraft, was in contact with Range Weather
	reporting a heavy cloud layer during launch countdown for Atlas/
	NRO mission, AM mode. (Al Stern-Satellite Beach, FL)
M136.640	1964-083D (965) Transit 5B5 satellite with a FSK sideband
	telemetry signal at 1448. This sideband is off the 136.650 MHz
	center frequency. (Van Horn-Brasstown, NC)
M137.620	1994-089A (23455) NOAA-14, afternoon pass at 1827 of its APT
107.020	downlink. A coherent transmission was noted on its 137.770
M127 7075	MHz beacon frequency for a brief period of time. (Van Horn-NC)
WI 37.7075	1995-017A (23545) Orbcomm FM 1/OSC 1 with a continuous,
	high power SDPSK at 4800-bps signal at 1520 UTC. (Van Horn-
144 40 005	NC)
M143.625	Pavel Vinogradov aboard Mir (1986-017A/16609) heard talking
	with Russian mission control between 2142 2147 NEM mode

with Russian mission control between 2143-2147, NFM mode,

(lveson-England)

- M145.800 Connected to the Russian *Mir* (1986-017A/16609) space station packet station (callsign ROMIR-1) at 2311, NFM mode. (Robert Bruno, FM5BW-Martinique)
- M145.825 Amateur radio satellite DOVE (also known as DO-17/1990-005E/ (20440) with a packet downlink at 1547, NFM mode. (Bruno-Martinique)
- M149.940 1992-073A (22207) Cosmos 2218 (Russian mil navsat) with usual FSK/FM downlink, but also heard the unmodulated tracking beacon on 399.840 MHz. The 399.840 beacon was slightly weak in signal strength at 1527 UTC (orbit number 26226). (Van Horn-NC)
- M149.970 1996-073A (24677) Cosmos 2336 (Russian mil navsat) with usual FSK/FM downlink at 1803 UTC (orbit number 5473). Also heard the coherent unmodulated carrier tracking beacon on M399.920. (Van Horn-NC)
- M150.000 1995-002A (23463) Tsikada (Russian civilian navsat) with usual FSK/FM downlink at 1737. Also heard the coherent unmodulated carrier tracking beacon on M400.000. 1994-041A (23179) Nadezhda 4 (Russian civilian navsat) with usual FSK/FM downlink at 1837 UTC with the coherent unmodulated carrier tracking beacon on M400.000. (Van Horn-NC)
- M235.400 NASA 920 (T-38 aircraft, tail number N902NA) calling inbound to NASA Maintenance about some minor problems with the aircraft. (Parris-TX)
- M255.400 NASA 901 (T-38A aircraft tail number N901NA) heard activating flight plan from Ellington Field, TX, to Navy Pensacola, FL, at about 1440, AM mode. (Parris-TX). NASA 966 (T-38A aircraft) requesting weather for Fresno International. (Sandy-Denver, CO)
- M259.700 Voice downlink heard from space shuttle *Endeavour* (mission STS-89) during launch and orbit 2, AM mode at 0255. (Stein-VA)
- M263.625 DoD Cape, Tantum 1 Whiskey and King 4 supporting launch of space shuttle mission STS-89 on a UHF military satellite downlink, NFM mode. (Magnus Hammarstedt-Ostersund, Sweden)
- M289.600 NASA 801 (C-21/BE-20 aircraft, tail number N801NA) heard landing, AM mode. May be from Dryden Flight Research Center (DFRC), CA, former astronaut Gordon Fullerton was the pilot. (Sandy-CO)
- M296.700 NASA 706 (ER-2 aircraft) heard above 60,000 feet at 1826, AM mode. Also heard on M138.900 and M321.300 (Rick-Sacramento, CA)
- M468.8250 1995-025A (23581) GOES (9) West time code, CPSK/PM Manchester coding format, 50 kHz bandwidth 100-bps signal, RHCP. Nice and strong on the Grove Scanner beam oriented west at 2015 UTC. This is a continuous downlink signal (Van Horn-NC)
- M468.8375 1994-022A (23051) GOES (8) East time code, CPSK/PM Manchester coding format, 50 kHz bandwidth 100-bps signal using RHCP. Much weaker signal off the back of the beam, but same signal signature as 468.825. On the Grove Scanner beam oriented west at 2015 UTC. This is a continuous downlink signal. (Van Horn-NC)
- G11.568 Shuttle/Mir docking "live" on NASA Select via Reuters digital transponder on Intelsat-K at 21.5 degrees west. (Iveson-England)

Keith Stein is the Associate Technical Editor for Launchspace Publications, Inc. (http://www.launchspace.com).

## INTRODUCTION

The Satellite Services Guide (SSG) is designed to keep the satellite listening enthusiasts up to date with the latest information available on a wide variety of hard-to-obtain space and satellite information. Many hours of personal observations and contributor reports have been compiled into this section. Errors are bound to happen, especially since services and elements sets change often, and geostationary satellites constantly change orbital positions. Care has been taken to check the accuracy of the information presented and it does represent the most current information available at press deadline.

## How to Use the Satellite Service Guide

The various sections of the SSG include:

- Satellite Radio Guide This is a listing of audio subcarrier services that can be heard with a standard C-band (3.7 -4.2 GHz) and in some cases a Ku-band (11.7-12.2 GHz) TVRO satellite system (no additional equipment is required). Services are broken down into various categories and provide the user with the satellite/transponder number and frequencies in megahertz of the various audio channels. These audio subcarriers are broadcasting on active TV channels that are either scrambled or not scrambled. You do not need a subscription for any of the radio services listed. Tuning in to an audio subcarrier will disrupt the TV sound, but not the TV picture. Listings with a 'N' are narrow bandwidth, 'DS' indicates discrete stereo.
- Single Channel Per Carrier (SCPC) Services Guide A SCPC transmitted signal is transmitted with its own carrier, thus eliminating the need for a video carrier to be present. Dozens of SCPC signals can be transmitted on a single transponder. In addition to a standard TVRO satellite system, an additional receiver is required to receive SCPC signals. Most SCPC signals will be found in the C-band.
- 3. Satellite Transponder Guide This guide lists video services recently seen from satellites transmitting in Cband located in the U.S. domestic geostationary satellite arc. A standard TVRO satellite system is required to view these services. White boxes indicated video services in the clear or non-video services. Gray shaded boxes indicated

video services that are scrambled using the VideoCipher 2+ encryption system and are only available via subscription. Black boxes are video services that are scrambled using various other types of encryption schemes and are not available in the U.S. Transponders that are encrypted have the type of encryption in use listed between the brackets (i.e. - [Leitch]). O/V indicates that wild feeds, network feeds and other random video events have been monitored on that transponder. (none) means that no activity of any kind has been observed on the transponder indicated.

- 4. Ku-band Satellite Transponder Services Guide This section of the SSG performs the same service as the C-band Satellite Transponder Guide listed above, but covers signals found in the Ku-band from 11.7 to 12. 2 GHz.
- 5. Amateur and Weather Satellite Two Line Orbital Element Sets — This section of the guide presents the current (as of press deadline) two line orbital element sets for all of the active amateur and weather satellites. These element sets are be used by computerized orbital tracking programs to track the various satellites listed.
- 6. Geostationary Satellite Locator Guide This guide shows the space catalog object number, International payload designator, common name, location in degrees east/west and type of satellite/frequency bands of downlinks for all active geostationary satellites in geostationary orbit at publication deadline.
- 7. Amateur Satellite Frequency Guide This guide lists the various amateur radio satellites (hamsats) and their frequency bandplans. Most of the communications you will hear on these satellites will utilize narrow bandwidth modes of operation (i.e- upper and lower sideband, packet, RTTY, morse code). Satellite Times would like to thank the officers and staff of AMSAT for this use of this chart in the magazine.
- 8. **Satellite Launch Schedules** This section presents the launch schedules and proposed operating frequencies of satellites that will be launched during the cover date of this issue of the magazine.

## Satellite Radio Guide

#### AUDIO SUBCARRIERS

An audio sub-carrier requires the presence of a video carrier to exist. If you take away the video carrier, the audio sub-carrier disappears as well. Most TVRO satellite receivers can tune in audio subcarriers and they can be found in the range from 5.0 to 9.0 MHz in the video carrier.

Audio frequencies in MHz, All satellites/transponders are C-band unless otherwise indicated. DS=Discrete Stereo, N=Narrowband, W=Wideband

Classical Music		
SuperAudio—Classical Collections WFMT-FM (98.7) Chicago, IL—Fine Arts WQXR-FM (96.3) New York, NY	G5, 21 G5, 7 S4, 14	6.30/6.48 (DS) 6.30/6.48 (DS) 6.20/6.80 (DS)
Satellite Computer Services		
Planet Connect, Planet Systems, Inc 19.2 kbps svc, Skylink, Planet Systems, Inc Superguide	G4, 6 G4, 6 G5, 7	7.398 7.264 5.48
Contemporary Music		
DWRR-FM (101.9) from the Philippines SuperAudio— <i>Light and Lively Rock</i> WPHZ-FM (96.9) Bremen (South Bend market), IN	G4,24 (Ku) G5, 21 G4, 15	6.80 5.96, 6.12 (DS) 6.48, 7.30 (DS)
Country Music		
SuperAudio—-American Country Favorites WOKI-FM (100.3) Oak Ridge-Knoxville, TN., ID-The Hit Kicker	G5, 21 G6, 7	5.04/7.74 (DS) 6.20
WSM-AM (650) Nashville, TN	C4, 24	7.38, 7.56
Easy Listening Music		
Easy Listening Music (English) Easy Listening Music (French) IAM Radio-easy listening music SuperAudio— <i>Soft Sounds</i> FOC mandated safe-harbor program audio-	T5, 14 T5, 14 G4, 6 G5, 21	6.80 6.20 7.69 5.58/5.76 (DS)
easy listening music United Video—easy listening music	G3R, 9 G5,2 C4, 8	6.80 6.80 5.895 (N)
Foreign Language Programming	_	
Antenna Radio (Greek) Apna Sangeet Radio India Arab Network of America radio network DZMM-AM (630), from the Philippines La Cadena CNN Radio Noticias (CNN Radio News in Span.) KAZN-AM (1300) Pasadena, CA—Asian Radio Radio Maria Radio Maria (Italian)—religious programming Radio Maria Radio Tropical SRC AM Network SRC FM Network Unidentified station-foreign language WCRP-FM (88.1) Guyama, PR (Spanish)—religious XEWA-AM (540) San Luis Potosi, Mexico (Spanish), ID-La VOZ de la America Latina— contemporary music	S4, 14 GE1, 16 GE2, 22 G4, 24 (Ku) G5, 17 G7, 10 G7, 10 G7, 10 GE1, 22 (Ku) G7, 10 GE1, 4 E2, 1 E2, 1 E2, 1 GE-1,22 (Ku) G4, 6 M2, 8 M2, 14	7.80 7.38 5.80 6.20 7.56 6.20 5.80 8.03 7.60 7.38 5.41/5.58 (DS) 5.80 6.53 7.38 7.38
Jazz Music	05.0	5 50/5 TC (DO)
KLON-FM (88.1) Long Beach, CA., ID- <i>Jazz-88</i> Superaudio— <i>New Age of Jazz</i>	G5, 2 G5, 21	5.58/5.76 (DS) 7.38/7.56 (DS)
WLVE-FM (93.9) Miami Beach, FL., ID- <i>Smooth-Jazz-Love-94</i> (Present as audio for Hero Teleport slate)	S4, 12	6.20/6.80
News and Information Programming	_	
Broadcast News Business Radio Network Cable Radio Network CNN Headline News CNN Radio News	E2, 1 C4, 10 G5, 2 C1, 21 G5, 22 GE3, 9 G5, 5	5.78 8.06 (N) 7.24 (N) 7.30 7.58 5.62 7.58
JSA Radio Network—news, talk and information	G5, 22 GE3, 13	6.30 5.01 (ch 1), 5.20
Virginia News Svc/WBVS-AM (670) Clairemont, VA WCBS-AM (880) New York, NY—news WCCO-AM (830) Minneapolis, MN	(ch 2) G5,11 G7, 19 G6, 15	5.94 7.38 6.20

## By Robert Smathers and Larry Van Hom

Ambassasor Inspirational Radio		
	GE3, 15	5.96, 6.48
Brother Staire Radio	G5, 6	6.48
HCB-FM (105.7) Houston, TX	C1, 10	7.28
alem Radio Network rinity_Broadcasting_radio service	GE3,17	5.01
/HME-FM (103.1) South Bend, IN, ID-Harvest FM	G5, 3 G4, 15	5.58/5.78 (DS) 5.58/5.78
VHVN-AM (1240) Charlotte, NC	G1R, 17	7.92
VROL-AM (950) Boston, MA (occasional Spanish)	GE3, 3	6.20
-musicChristian rock	G1R, 6	7.38/7.56
lock Music		
SuperAudio— <i>Classic Hits</i> -oldies SuperAudio— <i>Prime Demo</i> -mellow rock	G5, 21 G5, 21	8.10/8.30 (DS) 5.22/5.40 (DS)
VCNJ-FM (89.3) Hazlet, NJ/Skylark Radio network—Oldies	GE1, 6	5.80
	uer, o	
hortwave Broadcasters via Satellite	00.7	F 00
-SPAN Audio 1: Various shortwave broadcasters -SPAN Audio 2: British Broadcasting Corp. (BBC)	C3, 7 C3, 7	5.20 5.41
eutsche Welle	GE1, 22	7.38, 7.56, 7.74,
adio Dubai United Arab Emirates (Arabia)	07 10	7.92
adio Dubai United Arab Emirates (Arabic) Al Satelradio Italy (Italian)	G7, 10 G7, 14	7.48 7.38
VEWN-Worldwide Catholic Radio, Vandiver, AL	G7, 14 G1R, 11	5.40 (English),
HRI Americas-World Harvest Radio, South Bend, IN	G4, 15	5.58 (Spanish) 7.46
/HRI Europe, Africa, Middle East–World Harvest R., South Bend, IN	G4, 15	7.55
WHR Asia–World Harvest Radio, South Bend, IN	G4, 15	7.64
WHR South Pacific–World Harvest Radio, South Bend, IN	G4, 15	7.73
Vorld Radio Network: WRN1 North America Vorld Radio Network: WRN2 North America	G5, 6	6.80 6.20 (Multi-
THE TREAT THE WORK WITH A TOTAL AND THE AND TH	G5, 6	lingual)
ports		_
rime Sports Radio-sports talk and information	GE3, 24	5.80
analistite Formate	_	
ries In Touch Reading Service	C4 10	7 07
ries In Touch Reading Service alifornia State Legislature audio	C4,10 S4, 24	7.87 6.80
olorado Talking Book Network	C1,3	5.60
uperAudio-Big Bands (Sun 0200-0600 UTC)	G5, 21	5.58/5.76 (DS)
Veather Channel—background music Visdom Radio Network	C3, 13 GF1 12	7.78
esterday USA—nostalgia radio	GE1, 12 G5, 7	6.80
	G1R, 24	7.38
	_	
alk Programming		
merican Freedom radio network	GE1, 7	5.80
merican Freedom radio network merinet Broadcasting	G1R, 17	5.58
merican Freedom radio network merinet Broadcasting or the People radio network	G1R, 17 C1, 6	5.58
merican Freedom radio network merinet Broadcasting or the People radio network riday Night Live (Friday 9 p.m.ET) mega Radio Network	G1R, 17 C1, 6 SBS6, 13B (Ku-ban GE1, 6	5.58 7.50 d) 6.20 7.56
merican Freedom radio network merinet Broadcasting or the People radio network riday Night Live (Friday 9 p.m.ET) mega Radio Network ribit 7 Radio Network	G1R, 17 C1, 6 SBS6, 13B (Ku-ban GE1, 6 C1, 14	5.58 7.50 d) 6.20 7.56 7.48
merican Freedom radio network merinet Broadcasting or the People radio network riday Night Live (Friday 9 p.m.ET) mega Radio Network rolit 7 Radio Network adio America Network	G1R, 17 C1, 6 SBS6, 13B (Ku-ban GE1, 6 C1, 14 C1, 2	5.58 7.50 d) 6.20 7.56 7.48 5.58
merican Freedom radio network merinet Broadcasting or the People radio network riday Night Live (Friday 9 p.m.ET) mega Radio Network rbit 7 Radio Network adio America Network epublic Radio International	G1R, 17 C1, 6 SBS6, 13B (Ku-ban GE1, 6 C1, 14 C1, 2 G7, 14 GF3, 9	5.58 7.50 d) 6.20 7.56 7.48 5.58 7.70
merican Freedom radio network merinet Broadcasting or the People radio network riday Night Live (Friday 9 p.m.ET) mega Radio Network rbit 7 Radio Network adio America Network epublic Radio International alk America Radio Network #1—talk programs	G1R, 17 C1, 6 SBS6, 13B (Ku-ban GE1, 6 C1, 14 C1, 2 G7, 14 GF3, 9	5.58 7.50 d) 6.20 7.56 7.48 5.58
merican Freedom radio network merinet Broadcasting or the People radio network riday Night Live (Friday 9 p.m.ET) imega Radio Network rbit 7 Radio Network adio America Network epublic Radio International alk America Radio Network #1—talk programs alk America Radio Network #2—talk programs ruth Radio	G1R, 17 C1, 6 SBS6, 13B (Ku-ban GE1, 6 C1, 14 C1, 2 G7, 14 GE3, 9 GE3, 9 GE3, 9 GE1, 7	5.58 7.50 d) 6.20 7.56 7.48 5.58 7.70 6.80 5.41 7.56
merican Freedom radio network merinet Broadcasting or the People radio network riday Night Live (Friday 9 p.m.ET) mega Radio Network ribit 7 Radio Network ladio America Network ejupublic Radio International alk America Radio Network #1—talk programs alk America Radio Network #2—talk programs ruth Radio VRO.NET (featuring Keith Lamonica)	G1R, 17 C1, 6 SBS6, 13B (Ku-ban GE1, 6 C1, 14 C1, 2 G7, 14 GE3, 9 GE3, 9 GE3, 9 GE1, 7 S4, 16	5.58 7.50 d) 6.20 7.56 7.48 5.58 5.58 5.40 5.41 7.56 5.80
merican Freedom radio network merinet Broadcasting or the People radio network riday Night Live (Friday 9 p.m.ET) mega Radio Network ribit 7 Radio Network adio America Network adio America Network #1—talk programs alk America Radio Network #2—talk programs ruth Radio VRO.NET (featuring Keith Lamonica) nited Broadcasting Network	G1R, 17 C1, 6 SBS6, 13B (Ku-ban GE1, 6 C1, 14 C1, 2 G7, 14 GE3, 9 GE3, 9 GE3, 9 GE1, 7 S4, 16 C1, 2	5.58 7.50 d) 6.20 7.56 7.48 5.58 7.70 6.80 5.41 7.56 5.80 7.50
Talk Programming merican Freedom radio network imerinet Broadcasting or the People radio network riday Night Live (Friday 9 p.m.ET) mega Radio Network holito Radio Network ladio America Network ladio America Radio Network #1—talk programs alk America Radio Network #2—talk programs ruth Radio VRO.NET (featuring Keith Lamonica) nited Broadcasting Network VOKIE Network—tech talk	G1R, 17 C1, 6 SBS6, 13B (Ku-ban GE1, 6 C1, 14 C1, 2 G7, 14 GE3, 9 GE3, 9 GE3, 9 GE1, 7 S4, 16	5.58 7.50 d) 6.20 7.56 7.48 5.58 5.58 5.41 7.56 5.80 7.50 6.20 (network is active when
merican Freedom radio network merinet Broadcasting or the People radio network riday Night Live (Friday 9 p.m.ET) )mega Radio Network ladio America Network lepublic Radio International alk America Radio Network #1—talk programs alk America Radio Network #2—talk programs ruth Radio VRO.NET (featuring Keith Lamonica) Inited Broadcasting Network VOKIE Network—tech talk	G1R, 17 C1, 6 SBS6, 13B (Ku-ban GE1, 6 C1, 14 C1, 2 G7, 14 GE3, 9 GE1, 7 S4, 16 C1, 2 SBS6, 13B (Ku)	5.58 7.50 d) 6.20 7.56 7.48 5.58 7.70 6.80 5.41 7.50 6.20 (network is active when Megabingo is present)
merican Freedom radio network merinet Broadcasting or the People radio network iday Night Live (Friday 9 p.m.ET) mega Radio Network rbit 7 Radio Network adio America Network epublic Radio International alk America Radio Network #1—talk programs alk America Radio Network #2—talk programs ruth Radio VRO.NET (featuring Keith Lamonica) nited Broadcasting Network /OKIE Network—tech talk	G1R, 17 C1, 6 SBS6, 13B (Ku-ban GE1, 6 C1, 14 C1, 2 G7, 14 GE3, 9 GE3, 9 GE3, 9 GE1, 7 S4, 16 C1, 2	5.58 7.50 d) 6.20 7.56 7.48 5.58 5.58 5.40 7.50 6.20 6.20 6.20 6.20 6.20 6.20 6.20 6.2
merican Freedom radio network merinet Broadcasting or the People radio network riday Night Live (Friday 9 p.m.ET) mega Radio Network rbit 7 Radio Network adio America Network epublic Radio International alk America Radio Network #1—talk programs alk America Radio Network #2—talk programs ruth Radio VRO.NET (featuring Keith Lamonica) nited Broadcasting Network /OKIE Network—tech talk	G1R, 17 C1, 6 SBS6, 13B (Ku-ban GE1, 6 C1, 14 C1, 2 G7, 14 GE3, 9 GE1, 7 S4, 16 C1, 2 SBS6, 13B (Ku)	5.58 7.50 d) 6.20 7.56 7.48 5.58 7.70 6.80 5.41 7.50 6.20 (network is active when Megabingo is present)
merican Freedom radio network merinet Broadcasting or the People radio network iriday Night Live (Friday 9 p.m.ET) mega Radio Network ribit 7 Radio Network adio America Network lepublic Radio International alk America Radio Network #1—talk programs alk America Radio Network #2—talk programs ruth Radio VRO.NET (featuring Keith Lamonica) nited Broadcasting Network /OKIE Network—tech talk WTN-FM (99.7) Manchester, TN—news and talk <b>Variety Programming</b> BM-AM (940) Montreal, PQ Canada—variety/fine arts	G1R, 17 C1, 6 SBS6, 13B (Ku-ban GE1, 6 C1, 14 C1, 2 G7, 14 GE3, 9 GE3, 9 GE4, 7 S4, 16 C1, 2 SBS6, 13B (Ku) G5, 18 E2, 1	5.58 7.50 d) 6.20 7.56 7.48 5.58 5.58 5.41 7.70 6.80 5.41 7.56 5.80 7.50 6.20 (network is active when Megabingo is present) 7.38, 7.56 6.12
merican Freedom radio network merinet Broadcasting or the People radio network riday Night Live (Friday 9 p.m.ET) mega Radio Network rbit 7 Radio Network adio America Network epublic Radio International alk America Radio Network #1—talk programs alk America Radio Network #2—talk programs ruth Radio VRO.NET (featuring Keith Lamonica) nited Broadcasting Network /OKIE Network—tech talk /WTN-FM (99.7) Manchester, TN—news and talk <b>ariety Programming</b> BM-AM (940) Montreal, PQ Canada—variety/fine arts BWA-FM (106.5) Bella Vista, AR., ID-Variety 106.5	G1R, 17 C1, 6 SBS6, 13B (Ku-ban GE1, 6 C1, 14 C1, 2 GE3, 9 GE3, 9 GE4, 7 S4, 16 C1, 2 SBS6, 13B (Ku) G5, 18	5.58 7.50 d) 6.20 7.56 7.48 5.58 5.41 7.70 6.80 5.41 7.56 5.80 7.50 6.20 (network is active when Megabingo is present) 7.38, 7.56
merican Freedom radio network merinet Broadcasting or the People radio network riday Night Live (Friday 9 p.m.ET) mega Radio Network rbit 7 Radio Network adio America Network epublic Radio International alk America Radio Network #1—talk programs alk America Radio Network #2—talk programs ruth Radio VRO.NET (featuring Keith Lamonica) nited Broadcasting Network /OKIE Network—tech talk wTN-FM (99.7) Manchester, TN—news and talk <b>ariety Programming</b> BM-AM (940) Montreal, PO Canada—variety/fine arts BVA-FM (1160) Salt Lake City, UT—news/talk/country ( <i>Road Gano-overnight</i> )/BYL Sports	G1R, 17 C1, 6 SBS6, 13B (Ku-ban GE1, 6 C1, 14 G7, 14 GE3, 9 GE3, 9 GE4, 7 S4, 16 C1, 2 SBS6, 13B (Ku) G5, 18 E2, 1 G4, 6	5.58 7.50 d) 6.20 7.56 7.48 5.58 5.77 6.80 5.41 7.56 5.80 7.50 6.20 (network is active when Megabingo is present) 7.38, 7.56 6.12 5.58/5.76 (DS)
merican Freedom radio network merinet Broadcasting or the People radio network riday Night Live (Friday 9 p.m.ET) mega Radio Network rbit 7 Radio Network epublic Radio International alk America Network epublic Radio Network #1—talk programs alk America Radio Network #2—talk programs ruth Radio VRO.NET (featuring Keith Lamonica) nited Broadcasting Network /OKIE Network—tech talk /WTN-FM (99.7) Manchester, TN—news and talk <b>ariety Programming</b> BM-AM (940) Montreal, PQ Canada—variety/fine arts BVA-FM (106.5) Bella Vista, AR., ID- <i>Variety 106.5</i> SL-AM (1160) Salt Lake City, UT—news/talk/country ( <i>Road Gang</i> -overnight)/BY US ports fest Virginia Public Radio	G1R, 17 C1, 6 SBS6, 13B (Ku-ban GE1, 6 C1, 14 C1, 2 G7, 14 GE3, 9 GE1, 7 S4, 16 C1, 2 SBS6, 13B (Ku) G5, 18 E2, 1 G4, 6 C1, 6 GE1, 12	5.58 7.50 d) 6.20 7.56 7.48 5.58 5.58 5.41 7.70 6.80 5.41 7.56 5.80 7.50 6.20 (network is active when Megabingo is present) 7.38, 7.56 6.12
merican Freedom radio network merinet Broadcasting or the People radio network riday Night Live (Friday 9 p.m.ET) mega Radio Network rbit 7 Radio Network adio America Network epublic Radio International alk America Radio Network #1—talk programs alk America Radio Network #2—talk programs ruth Radio VRO.NET (featuring Keith Lamonica) nited Broadcasting Network OKIE Network—tech talk WTN-FM (99.7) Manchester, TN—news and talk <b>ariety Programming</b> BM-AM (940) Montreal, PO Canada—variety/fine arts BVA-FM (106.5) Bella Vista, AR., ID-Variety 106.5 SL-AM (1160) Salt Lake City, UT—news/talk/country	G1R, 17 C1, 6 SBS6, 13B (Ku-ban GE1, 6 C1, 14 C1, 2 G7, 14 GE3, 9 GE1, 7 S4, 16 C1, 2 SBS6, 13B (Ku) G5, 18 E2, 1 G4, 6 C1, 6 GE1, 12	5.58 7.50 d) 6.20 7.56 7.48 5.58 5.58 5.41 7.56 5.80 7.50 6.20 (network is active when Megabingo is present) 7.38, 7.56 6.12 5.58/5.76 (DS) 5.58

## ITE SERV CES

## Satellite Radio Guide/SCPC Services Guide

#### FM SQUARED (FM<sup>2</sup>) AUDIO SERVICES

Another type of satellite audio carrier is known as FM Squared. FM Squared signalsdo not require a video carrier to exist. These signals are similar to audio subcarriers as we know it except that they are normally located below the 5.00 MHz audio subcarrier frequency that a normal satellite receivers can tune to. The new Universal SC-50 can tune these frequencies and was used to update this section.

## GE-3 Transponder 13 (C-band) Ambassador Inspirational Badio

Ambassador mspirational nadio
1.410, 4.470 and 4.650 MHz
Blank audio carriers
1.050 and 3.570 MHz
Focus on the Family
1.230 MHz
Information Radio Network
3.390 MHz
International Broadcasting Network (IBN)
4.830 MHz
USA Radio Network
5.010 (ch 1) and 5.200 MHz (ch 2)
Various Religious Programs (no common ministry)
.330 and 3.750 MHz
VCY/America (channel 1)
.510 MHz
VCY/America (channel 2)
.780 MHz
GE-3 Transponder 17 (C-hand)

#### GE-3 Transponder 17 (C-band)

Blank audio carriers
1.770 and 3.570 MHz
Data Transmission
.800 MHz
Focus on the Family
1.050 and 1.400 MHz
In-Touch-religious
4.470 MHz
Salem Satellite Network
4.650, 4.840 and 5.010 MHz
SRN News
.330 MHz
KDMM-AM (1150) Highland Park, TX-Indian, Vietnamese an

Chinese multi-ethnic format 1,280 MHz

#### Galaxy 4 Transponder 3 (Ku-band)

- Blank Audio Carriers 1.000, 2.060, 3.250, 3.620, 4.200 and 4.450 MHz Data transmissions
- 2.950, 3.070 and 3.190 MHz AP Network News
- 3.530 MHz
- In-Store audio network ads (various companies) .710, 810, 910, 1.150, 1.260, 3.440, 3.700, 3.800, 3.880 and 3.970 MHz
- Muzak Services 150, 270, 390, 510, 1,360, 1,480, 1,600, 1,720, 1,840, 1,960, 2,190, 2,310, 2,440, 2,560, 2,680, 2,800, 3,340, 4,080, 4,200 and 4,340 MHz

#### Galaxy 4 Transponder 4 (Ku-band)

**Blank Audio Carriers** .960 and 1.350 MHz

- Data Transmissions .255, .300, .350, .470, .575, .650, .710, .740, .765, .845 .890, .930, 1.120, and 1.225 MHz

#### Galaxy 4 Transponder 16 (Ku-band)

Blank audio carriers 2 280 MHz

- Data transmissions
- .645, 2.140, 2.350, 2.730, 3.205, 3.245, 3.265, 3.475, 3.735 and 3.970 MHz
- In-Store audio networks .150, .270, .390, .755, .870, .990, 1.110, 1.230, 1.350, 1.470, 1.590, 1.710, 1.965 and 2.070 MHz

Anik E1 Transponder 6 (Ku-band) Nova Network FM Squared Services

#### FM CUBED (FM<sup>3</sup>) AUDIO SERVICES

This audio is digital in nature and home dish owners have not been able to receive it by normal decoding methods yet. The only satellite that FM Cubed transmissions have been discovered on so far is Galaxy 4, transponder 4. WEFAX transmissions and Accu-Weather (for subscribing stations) are transmitted on this transponder

## Single Channel Per Carrier (SCPC) Services Guide

The frequency in the first column is the 1st IF or LNB frequency and the second column frequency (in parentheses) is the 2nd IF for the SCPC listing. Both frequencies are in MHz.

#### **GE-2 Transponder-Horizontal 12 (C-band)**

1204.90 (75.1)	Radio Marti-U.S. Information Agency
	Spanish language radio service to Cuba

#### **GE-2 Transponder-Vertical 13 (C-band)**

1178.70 (81.3)	NASA space shuttle audio
----------------	--------------------------

#### GE-3 Transponder-Horizontal 13 (C-band)

1207.90 (52.1)	Wisconsin Voice of Christian Youth (VCY) America Radio Network—religious
	programming
1204.45 (55.55)	KJAV-FM (104.9) Alamo, Tex—Spanish
	language religious programming/ Nuevo
	Radio Christiana Network
1204.25 (55.75)	Wisconsin Voice of Christian Youth (VCY)
	America Radio Network—religious
	programming
1204.00 (56.0)	SRN (Salem Radio Network) News
1201.50 (58.5)	Wisconsin Voice of Christian Youth (VCY)
	America Radio Network—religious
	programming
1201.30 (58.7)	Wisconsin Voice of Christian Youth (VCY)
201.00 (00.7)	America Radio Network—religious
	5
	programming

#### Galaxy 4 Transponder 1-Horizontal (C-band)

1443.80 (56.2)	Voice of Free China (International
1443.60 (56.4)	Shortwave Broacaster) Taipei, Taiwan KBLA-AM (1580) Santa Monica, CA— Radio Korea

	By Robert Smathers
1443.40 (56.6)	Voice of Free China (International Shortwave Broadcaster) Taipe, Taiwan
1438.30 (61.7)	WWRV-AM (1330) New York, NY— Spanish religious programming and music, ID - <i>Radio Vision Christiana de</i>
1436.50 (63.5)	Internacional West Virginia Metro News—network news feeds
Galaxy 4 Tr	ansponder 3-Horizontal (C-band)
1405.00 (55.0)	Illinois News Network—network news feeds/Chicago Blackhawks NHL radio network
1404 <u>.80</u> (55.2)	KOA-AM (850)/KTLK-AM (750) Denver, Colo—news and talk radio/University of Colorado sports
1404:60 (55.4)	WGN-AM (720) Chicago, IL—news and talk radio/Nortwestern University sports
1404 40 (55.6)	Illinois News Network—network news feeds/Chicago Bulls NBA radio network
1404.20 (55.8)	Tribune Radio Networks/Wisconsin Radio Network
1402.70 (57.3)	WLAC-AM (1510) Nashville, TN—news and talk/ <i>Road Gang</i> trucker program (overnight) Tennessee sports
1402.00 (58.0)	Occasional Audio
1401.80 (58.2)	Michigan Næws Network—network news feeds/Central Michigan sports

(58.5)	Occasional audio/Agrinet—Agriculture
	news USA Radio Network—network feeds
(60.4)	Talk America Radio Network 1talk radio
(60.8)	Talk America Radio Network 2-talk radio
(61.0)	Sports Byline USA/Sports Byline Weekend/
	On Computers radio show
(61.2)	United Broadcasting radio network-talk
	radio

#### (Continued on Page 38)



1401.50

1399.60

1399.20

1399.00

1398.80

Full featured audio services, music, all sports, talk shows, news, religious programming, major radio stations, variety, public radio plus many other services, no fees. The SC-50 audio subcarrier receiver will work with all home satellite systems, 3-minute hookup, simple and quick to tune, 16character display, 50-channel memory bank, direct frequency readout, covers all FM<sup>2</sup> and audio subcarrier channels, hundreds of free programming channels.

#### FOR INTRODUCTORY PRICE CALL: 1 - 614 - 866-4605

UNIVERSAL Communications Specialists ELECTRONICS, INC. 4555 GROVES RD., SUITE 12, COLUMBUS, OH 43232 (614) 866-4605 FAX (614) 866-1201

## TF. 0

## Single Channel Per Carrier (SCPC) Services Guide

#### **By Robert Smathers**

#### (Continued from Page 37)

(Cont	inued from Page 37)
1398.50 (61.5) 1398.30 (61.7)	Occasional audio WJZK-FM (104.1) La Grange, GA—
	smooth jazz format
1398.00 (62.0)	Occasional audio
1397.80 (62.2)	Occasional audio/Colorado Avalanche NHL
1007 50 (00 5)	radio network
1397.50 (62.5)	Minnesota Talking Book Radio Network- reading service for the blind
1397.30 (62.7)	Clemson sports
1397.10 (62.9)	WTMJ-AM (620) Milwaukee, WI - talk
(02.0)	radio/Wisconsin Radio Network-network
	news feeds/University of Wisconsin sports
1396.90 (63.1)	Occasional audio/KRLD-AM (1080) Dallas,
	TX—news/talk (occasional)
1396.70 (63.3)	Radio America/American Entertainment
1206 40 (62 4)	Network Georgia Network News (GNN)—network
1396.40 (63.4)	news feeds
1396.20 (63.8)	WCNN-AM (680) Atlanta, GA-all sports
1000.20 (00.0)	talk radio/Georgia Tech sports
1396.00 (64.0)	WHO-AM (1040) Des Moines, IAtalk
	radio/lowa News Network-network news
	feeds/lowa sports
1395.80 (64.2)	WTMJ-AM (620) Milwaukee, WI - talk
	radio/Wisconsin Radio Network-network
1005 00 (04 4)	news feeds/University of Wisconsin sports
1395.60 (64.4)	WGST-AM/FM (640/105.7) Atlanta, GA ID Planet Radio—news and talk radio
1395.40 (64.6)	Michigan News Network—network news
1000.10 (01.0)	feeds
1395.00 (65.0)	Occasional audio
1394.70 (65.3)	WJR-AM (760) Detroit, MI-news and tall
	radio/Michigan News Network-network
	news feeds
1394.50 (65.5)	XEPRS-AM (1090) Tijuana, Mexico-
1394.30 (65.7)	Spanish language programming Michigan News Network/Michigan State
1354.50 (05.7)	sports
1384.40 (75.6)	KOA-AM (850)/KTLK-AM (760) Denver,
	CO-news and talk radio/University of
	Colorado sports
1384.20 (75.8)	WSB-AM (750) Atlanta, GA-news and
	talk radio/Georgia sports/Atlanta Hawks
1383.70 (76.3)	NBA radio network Motor Racing Network (occasional audio)
1303.70 (70.3)	NASCAR racing
1383.40 (76.6)	Occasional audio
1383.10 (76.9)	KIRO-AM (710) Seattle, WA-news and
	talk radio
1382.90 (77.1)	Michigan News Network-network news
1000 00 (77 4)	feeds/Detroit Pistons NBA radio network
1382.60 (77.4)	Soldiers Radio Satellite (SRS) network— U.S. Army information and entertainment
	radio
1382.00 (78.0)	Tennessee Radio Network—network news
	feeds/Morehead State College sports
1381.80 (78.2)	WHO-AM (1040) Des Moines, IA - news
	and talk radio/lowa News Network-
	network news feeds/lowa sports
1381.60 (78.4)	KEX-AM (1190) Portland, OR-news and
	talk radio/Portland Trailblazers NBA radio
1381.40 (78.6)	network Occasional audio
1381.20 (78.8)	KJR-AM (950) Seattle, WA - sports talk
	radio/Washington State sports
1377.10 (82.9)	In-Touch-reading service for the blind
1376.00 (84.0)	Kansas Audio Reader Networkreading
	service for the blind
1375.40 (84.6)	USA Radio Network/Agrinet Agriculture
	news service
<b>Galaxy 4 Trans</b>	ponder 4-Vertical (C-band)

#### Galaxy 4 Transponder 6-Vertical (C-band) 1346.90 (53.1) WCRP-FM (88.1) Guayama, PR-Spanish language religious programming Anik E2 Transponder 1-Horizontal (C-band) 1446.00 (54.0) Canadian Broadcasting Corporation (CBC) Radio-North (Quebec) service

#### Anik E2 Transponder 7-Horizontal (C-band) 1326.00 (54.0) Canadian Broadcasting Corporation (CBC) Radio-North (Eastern Arctic) service

#### Anik E2 Transponder 13-Horizontal (C-band)

Anik F2 Trans	sponder 17-Horizontal (C-band)
1205.00 (54.5)	Canadian Broadcasting Corporation (CBS) Radio—Occasional feeds/events
1206.00 (54.0)	Canadian Broadcasting Corporation (CBC) Radio—North (MacKenzie) service
4000 00 /54 0	

AIIIK 62 Halls	sponder (r-nonzontal (o-vanu)
1126.00 (54.0)	Canadian Broadcasting Corporation (CBC) Radio—North (Western Arctic) service
1125.50 (54.5)	Canadian Broadcasting Corporation (CBC) Radio—North (Newfoundland and Labrador) service
Anik E2 Tran	sponder 23-Horizontal (C-band)
1006.00 (54.0)	Societe Radio-Canada (SRC) Radio-AM Network
1005.50 (54.5)	Canadian Broadcasting Corporation (CBC)

## Anik E1 Transponder 21-Horizontal (C-band)

1036.70 (63.3)	In-store music	
1037.00 (63.0)	In-store music	
1037.50 (62.5)	In-store music	

SBS5 Transpo	onder 2-Horizontal (Ku-band)
1013.60 (80.4)	Wal-Mart in-store network (English)
1013.20 (80.8)	Wal-Mart in-store network (English)
1012.80 (81.2)	Sam's Wholesale Club in-store network (English)
1004.00 (90.0)	Wal-Mart in-store network (English)
1003.60 (90.4)	Wal-Mart in-store network (English and Spanish ads)
1003.20 (90.8)	Sam's Wholesale Club in-store network (English)
1002.80 (91.2)	Wal-Mart In-Store Network (English)

#### SBS5 Transponder 12-Vertical (Ku-band)

1095.00 (91.0) Russian-American Radio Network

#### RCA C5 Transponder 3-Vertical (C-band)

tion of the trainer	
1404.80 (55.2)	RFD Radio Service
1404.60 (55.4)	Wyoming News Network—network news
	feeds/Wyoming sports
1400.60 (59.4)	Learfield Communications/Indiana sports
1400.40 (59.6)	Learfield Communications/Missouri Net
1400.20 (59.8)	Occasional audio/Data transmissions
1400.00 (60.0)	Learfield Communications/Purdue sports
1396.60 (63.4)	Kansas Information Network/Kansas
	Agnet-network news feeds
1396.20 (63.8)	Missouri Network
1396.00 (64.0)	Occasional audio/Red River Farm Network
1395.70 (64.3)	Missouri Net/WIBW-AM (580) Topeka,
	KS-country music/Wichita State sports
1386.40 (73.6)	Learfield Communications
1386.20 (73.8)	Radio Iowa/Iowa sports
1386.00 (74.0)	United broadcasting Network—talk radio
1384.60 (75.4)	Capitol Radio Network/North Carolina State
	sports
1384.00 (76.0)	Occasional audio/ABC Direction Network-
	network news feeds
1383.80 (76.2)	Occasional audio/lowa sports
1383.40 (76.6)	Capitol Radio Network
1382.90 (77.1)	Missourinet/Missouri sports
1382.50 (77.5)	Virginia News Network—network news
()	feeds
1382.10 (77.9)	Learfield Communications/Missourinet
( )	



#### Galaxy 4 Transponder 4-Vertical (C-band)

1376.00 (64.0) Data Transmissions

38

#### SATELLITE TIMES April 1998

## ATELLITE SERVICES G IDE

## Ku-band Satellite Transponder Services Guide

11923-H

Data transmissions

8

#### H = Horizontal polarization, V = Vertical polarization, Occ video = Occasional Video, { ] = Type of encryption or video compression 74° West SBS 6 (SBS6) 11717-H Data transmissions/FamilyNet 1 [digicipher] FOX SNG feeds/Occ video 11749.5-V ā 11774-H MSNBC feeds/Occ video 11798.5-V Occ video 56 11823-H Occ video Unknown user [digital video] Occ video Occ video 11847.5-V 11872-H 11896.5-V 11021-H Occ video 10 11945.5-V Occ video/CONUS Communications (occ)/CONUS [digital video] (upper half) CONUS Communications (half 11 11963-H transponders) CONUS Communications (half-11994.5-V 12 transponders) CONUS Communications (half 13 12019-H transponders) Occ video Occ video Occ video 12043.5-V 14 15 16 17 18 12075-H 12092.5-V 12110-H 12141.5-V Unknown user [digital video] Occ video/CNN Newsbeam (occ) CNN Newsbeam (occ) 19 12174-H SBS 4 (SBS4) 77° West (Inclined orbit) Transponders 2-10 on this satellite are used for NBC feeds. 11725-H Data transmissions Satcom K2 (K2) 82° West 11729-H 12142-H Data transmissions GE Americom K2 ID slate 15 83° West Spacenet 3R (S3R) Unknown user [digital video] NY Network (occ)/SUNY (occ) Oregon Educational Network 11740-H 19 22 23 11980-H 12060-H (000) 85° West **GE-2 (GE2)** Primestar direct-to-home programming uses trasponders 1-24 (11.7-12.2 GHz FSS band). These transmissions are encrypted and compressed using the Digicipher system. **GE-3 (GE3)** 87° West 11720-H 11740-V Data transmissions Data Transmissions 3 11760-H Occ video 11780-V Occ video 45 11800-H Unknown User [digital video]/ Data transmissions Data Transmissions CNN Newsource [LEITCH] 11820-V 6 11880-H National Technology University (NTU) [Spectrumsaver] Data transmissions 10 11900-V 11920-H 11 Occ video CNN Newsource (secondary 13 14 11960-H 11980-V feeds) (occ) PBS leased digital services (High Definition TV testing) PBS leased analog services (occ) /The Business Channel 18 12060-V 12080-H 19 (occ) PBS adult learning service 12100-V 20 (ALS) PBS leased analog services 21 12120-H (occ) PBS leased digital services/ Indiana Higher Education 22 12140-V [Spectrumsaver] PBS stations/regionals 1, 2 and 3 [Digicipher 2 SCPC] PBS six-channel affiliate feeds [Digicipher 2] [4DTV] 23 12160-H 12180-H 24 Teistar 4 (T4) 89°West Loral Skynet services [digita] Loral Skynet services (digita] Loral Skynet services (digita] Loral Skynet services (digita] Loral Skynet services (digita] Georgia Public TV (4DTV] Data transmissions/Unknown user [digita] video] 11730-V 11743-H 11790-V 11803-H 11850-V

3

56

11863-H 11910-V

9 11971-V Occ video (half-tran	sponders
10 11984-H Occ video (half-trans	sponders
11 12033-V South Carolina Educ	ational TV
12 12046-H Occ video (half-trans	sponders
common) 13 12095-V Occ video (half-trans	
common)	spondora
[Digicipher]/LeHigh	University
15 12157-V DMX for Business [	digital data]/
Muslim TV Ahmadiy (Powervu)	ya
16 12170-H Unknown User [digi	tal video]
Galaxy 7 (K7) 91° West	
TCI Headend in the Sky [digicipher] uses transponders 1, 4, 6-7, 9-10, 12-13, 15, 22. Using a 4DTV receiver, an unidentifie audio service (40 channels: 820-859) has	d digital
observed on this satellite.	
2 11750-H Data transmissions/ User [digital video]	Unknown
5 11810-H Data transmissions 8 11870-H Data transmissions	
11 11930-H Wescott Communic	ations?
14 11990-H Occ video (half trans	sponders
16 12020-V Occ video	
17 12050-H Westcott Communic [Spectrumsaver] (lo	
transponder) 17 12050-H Westcott Communic	
ASTN [B-MAC]/Nati Weather Networks (	onal
transponder occasio	nal)
[Spectrumsaver]	ations
20 12110-H Data transmissions 23 12170-H Data transmissions	
24 12170-V Data transmissions/ User [digital video]	Unknown
Galaxy 3R (G3R) 95° West	
Ku-band (11.7-12.2 GHz) side of this sat used entirely for the Galaxy Latin Americ	
Ku-band (11.7-12.2 GHz) side of this sat	
Ku-band (11.7-12.2 GHz) side of this sat used entirely for the Galaxy Latin Americ	
Ku-band (11.7-12.2 GHz) side of this sat used entirely for the Galaxy Latin Americ to-home system. Telstar 5 (T5) 97° West 1 11728.5-V Data transmissions	
Ku-band         (11.7-12.2 GHz) side of this satused entirely for the Galaxy Latin Americ to-home system.           Telstar 5 (T5)         97° West           1         11728.5-V         Data transmissions 2           2         11735.0-H         Data transmissions 2           3         11789.5-V         Oct wide (haft fram	an direct-
Ku-band (11.7-12.2 GHz) side of this sat used entirely for the Galaxy Latin Americ to-home system. Telstar 5 (T5) 97° West 1 11728.5-V Data transmissions 2 11735.0-H Data transmissions 3 11799.5-V Occ video (half trans common) 4 11796.0-H Data transmissions	an direct-
Ku-band (11.7-12.2 GHz) side of this sat used entirely for the Galaxy Latin Americ to-home system. Telstar 5 (T5) 97° West 1 11728.5-V Data transmissions 2 11735.0-H Data transmissions 3 11799.5-V Occ video (half trans common) 4 11796.0-H Data transmissions	an direct-
Ku-band (11.7-12.2 GHz) side of this satured entirely for the Galaxy Latin Americ to-home system.         Telstar 5 (T5)       97° West         1       11728.5-V         2       11735.0-H         3       11789.5-V         2       11735.0-H         3       11789.5-V         0       Data transmissions         3       11789.5-V         0       Data transmissions         1       11796.0-H         0       Data transmissions         5       11886.0-V         Unknown User [digi         6       11873.5-H         Unknown User [digi         18       137.3-F-H	an direct-
Ku-band (11.7-12.2 GHz) side of this satused entirely for the Galaxy Latin Americ to-home system.         Telstar 5 (T5)       97° West         1       11728.5-V         2       11735.0-H         3       11789.5-V         Occ video (naft transmissions 11796.0-H       Data transmissions 5         1       1196.0-V         1       11836.0-V         Unknown User [dig]       11873.5-H         Unknown User [dig]       11873.5-H         Unknown User [dig]       11894.0-V         0       1194.0-H         11894.0-V       Unknown User [dig]         11894.0-V       Occ video         10       1194.0-H	an direct- sponders tal video] tal video] tal video] tal video]
Ku-band (11.7-12.2 GHz) side of this satused entirely for the Galaxy Latin Americ to-home system.         Telstar 5 (T5)       97° West         1       11728.5-V       Data transmissions         2       1735.0-H       Data transmissions         3       11789.5-V       Occ video (half transcrimtsions)         4       11796.0-H       Data transmissions         5       11836.0-V       Unknown User [digi         9       11873.5-H       Unknown User [digi         9       11896.0-V       Occ video         10       11904.5-H       Unknown User [digi         11       11925.0-V       Occ video         12       11935.5-H       Occ video	an direct- sponders tal video] tal video] tal video] tal video]
Ku-band (11.7-12.2 GHz) side of this satused entirely for the Galaxy Latin Americ to-home system.         Telstar 5 (T5)       97° West         1       11728.5-V       Data transmissions         2       11735.0-H       Data transmissions         3       11789.5-V       Doc video (half transcomm)         4       11796.0-H       Data transmissions         5       11836.0-V       Unknown User [digi         6       11873.5-H       Unknown User [digi         9       11898.0-V       Occ video         10       11904.5-H       Unknown User [digi         11       11929.0-V       Occ video         10       11904.5-H       Unknown User [digi         11       11929.0-V       Occ video         11       11929.0-V       Occ video         11       1190.1-H       Unknown User [digi         11       1190.1-V       Unknown User [digi         11       1190.1-V       Unknown User [digi         11       1190.1-V </td <td>an direct- sponders tal video] tal video] tal video] tal video]</td>	an direct- sponders tal video] tal video] tal video] tal video]
Ku-band (11.7-12.2 GHz) side of this satused entirely for the Galaxy Latin Americ to-home system.         Telstar 5 (T5)       97° West         1       11728.5-V       Data transmissions         2       11735.0-H       Data transmissions         3       11789.5-V       Doc video (half transcomm)         4       11796.0-H       Data transmissions         5       11836.0-V       Unknown User [digi         6       11873.5-H       Unknown User [digi         9       11898.0-V       Occ video         10       1194.5-H       Unknown User [digi         11       1192.0-V       Occ video         10       11925.5-H       Occ video         11       1192.0-V       Occ video         11       1192.0-V       Occ video         11       1192.0-V       Occ video         11       1192.0-V       Occ video         12       11935.5-H       Occ video         13       1196.0-V       Occ video         13       1196.0-V       Occ video         13       1196.0-V       Occ video         13       1192.0-V       Occ video         14       1192.0-V       Occ video         15 <td< td=""><td>an direct- sponders tal video] tal video] tal video] tal video]</td></td<>	an direct- sponders tal video] tal video] tal video] tal video]
Ku-band (11.7-12.2 GHz) side of this sature dentirely for the Galaxy Latin Americ to-home system.         Telstar 5 (T5)       97° West         1       11728.5-V         2       11735.0-H         3       11789.5-V         2       11735.0-H         3       11789.5-V         2       0.11735.0-H         3       11789.5-V         0.2       0.2         1       11976.0-H         1       1886.0-V         Unknown User [digi         1       11995.5-H         0.2       video (haft transmissions)         5       11886.0-V         Unknown User [digi         1       1199.0-V         0.2       video (haft	an direct- sponders tal video] tal video] tal video] tal video]
Ku-band         (11.7-12.2 GHz) side of this satused entirely for the Galaxy Latin Americ to-home system.           Telstar 5 (T5)         97° West           1         11728.5-V         Data transmissions           2         11735.0-H         Data transmissions           3         11789.5-V         Occ video (half transcription)           4         11796.0-H         Data transmissions           5         11836.0-V         Unknown User [digi           9         11898.0-V         Occ video           10         1194.5-H         Unknown User [digi           9         11898.0-V         Occ video           10         1194.5-H         Unknown User [digi           9         11898.0-V         Occ video           11         1192.0-V         Occ video           11         1192.0-V         Occ video           11         1192.5-H         Occ video           13         1196.0-V         Occ video           13         1196.0-V         Occ video           14         1195.5-H         Occ video           13         1196.0-V         Occ video           14         1195.5-H         Occ video           15         11991.0-V         Unknown User [dig	an direct- sponders tal video] tal video] tal video] tal video] tal video]
Ku-band         (11.7-12.2         GHz) side of this sature of the Galaxy Latin Americ to-home system.           Telstar 5 (T5)         97° West           1         11728.5-V         Data transmissions           2         11735.0-H         Data transmissions           3         11796.0-H         Data transmissions           4         11796.0-H         Data transmissions           5         11886.0-V         Unknown User [digi           7         11867.0-V         Unknown User [digi           8         11873.5-H         Unknown User [digi           11         11929.0-V         Occ video           13         11960.0-V         Occ video           14         11929.0-V         Occ video           15         11931.0-V         Unknown User [digi           16         11937.5-H         Unknown User [digi           17         12022.0-V         Occ video           15         11931.0-V         Unknown User [digi           16         1028.5-H         Occ video           17         12022.0-V         Occ video           18         12028.5-H         Occ video           19         12053.0-V         Occ video           11         1208.0-V <td>an direct- sponders tal video] tal video] tal video] tal video] tal video] tal video]</td>	an direct- sponders tal video] tal video] tal video] tal video] tal video] tal video]
Ku-band         (11.7-12.2         GHz) side of this sature of the Galaxy Latin Americ to-home system.           Telstar 5 (T5)         97° West           1         11728.5-V         Data transmissions           2         11735.0-H         Data transmissions           3         11796.0-H         Data transmissions           4         11796.0-H         Data transmissions           5         11886.0-V         Unknown User [digi           7         11867.0-V         Unknown User [digi           8         11873.5-H         Unknown User [digi           11         11929.0-V         Occ video           13         11960.0-V         Occ video           14         11929.0-V         Occ video           15         11931.0-V         Unknown User [digi           16         11937.5-H         Unknown User [digi           17         12022.0-V         Occ video           15         11931.0-V         Unknown User [digi           16         1028.5-H         Occ video           17         12022.0-V         Occ video           18         12028.5-H         Occ video           19         12053.0-V         Occ video           11         1208.0-V <td>an direct- sponders tal video] tal video] tal video] tal video] tal video] tal video]</td>	an direct- sponders tal video] tal video] tal video] tal video] tal video] tal video]
Ku-band (11.7-12.2 GHz) side of this sat used entirely for the Galaxy Latin Americ to-home system. Telstar 5 (T5) 97° West 1 11728.5-V Data transmissions 2 11735.0-H Data transmissions 3 11739.5-V Occ video (half trans common) 4 11796.0-H Data transmissions 5 11836.0-V Unknown User [digi 7 11867.0-V Unknown User [digi 9 11873.5-H Unknown User [digi 11 11929.0-V Occ video 10 11994.5-H Occ video 11 11929.0-V Occ video 13 11960.0-V Occ video 13 11960.0-V Occ video 13 11960.0-V Occ video 15 11991.0-V Unknown User [digi 17 12022.0-V Occ video 18 12028.5-H Occ video 19 12053.0-V Occ video 11 12028.0-V Occ video 12 1208.5-H Occ video 13 11960.0-V Occ video 14 12028.0-V Occ video 15 11991.0-V Unknown User [digi 17 12022.0-V Occ video 18 12028.5-H Occ video 20 12059.5-H Occ video 21 12084.0-V Unknown User [digi 23 12115.0-V Occ video 24 12121.5-V Occ video 25 12148.0-V Occ video 26 12152.5-H T.C.I. [Dijcipher] 27 1217.0-V Asia TV NetworkB	an direct- sponders tal video] tal video] tal video] tal video] tal video] tal video]
Ku-band (11.7-12.2 GHz) side of this sat used entirely for the Galaxy Latin Americ to-home system. Telstar 5 (T5) 97° West 1 11728.5-V Data transmissions 2 11735.0-H Data transmissions 3 11789.5-V Occ video (Int trans common) 4 11796.0-H Data transmissions 5 11836.0-V Unknown User (digi 9 11898.0-V Unknown User (digi 9 11898.0-V Occ video 1 11924.5-H Unknown User (digi 1 11925.5-H Occ video 1 11935.5-H Occ video 1 11945.5-H Unknown User (digi 1 11925.5-H Occ video 1 1195.5-H Occ video 1 1195.5-H Unknown User (digi 1 1197.5-H Unknown User (digi 1 1997.5-H Unknown User (digi 1 1997.5-H Unknown User (digi 1 12022.0-V Occ video 1 2053.0-V Occ video 1 2059.5-H Occ video 1 2059.5-H Occ video 2 1 2054.5-V Occ video 1 2059.5-H Occ video 2 1 2054.5-V Occ video 2 1 2055.5-V Occ video 2 1 2115.0-V Unknown User (digi 2 1 2115.0-V Unknown User (digi 3 1 2115.0-V User (digi 3 1 2115.0-V User (digi 4 1 212.5-V Occ video 3 1 2115.0-V User (digi 4 1 212.5-V Occ Video 3 1 2115.0-V User (digi 4 1 212.5-V Occ Video 3 1 2115.0-V User (digi 4 1 212.5-V Occ Video 4 1 212.5-V Occ Video 5 1 2148.0-V Occ Video 5 1 2148.0-V Occ Video 5 1 2148.0-V Occ Video 5 1	an direct- sponders tal video] tal video] tal video] tal video] tal video] tal video]
Ku-band (11.7-12.2 GHz) side of this satused entirely for the Galaxy Latin Americ to-home system.         Telstar 5 (T5)       97° West         1       11728.5-V       Data transmissions         2       1735.0-H       Data transmissions         3       11789.5-V       Occ video (half transcomm)         4       11796.0-H       Data transmissions         5       11836.0-V       Unknown User [digi         9       11898.0-V       Occ video (half transcommon)         10       1194.5-H       Unknown User [digi         9       11898.0-V       Occ video         11       11929.0-V       Occ video         12       11935.5-H       Occ video         13       11960.0-V       Occ video         14       11997.5-H       Unknown User [digi         17       12028.5-H       Occ video         18       12028.5-H       Occ video         19       12083.0-V       Occ video         11       12028.5-H       Occ video         12       1215.0-V       Unknown User [digi         14       1205.5-H       Occ video         13       1218.0-V       Occ video         14       12028.5-H       Occ video	an direct- sponders tal video] tal video] tal video] tal video] tal video] tal video]
Ku-band         (11.7-12.2 GHz) side of this satused entirely for the Galaxy Latin Americ to-home system.           Telstar 5 (T5)         97° West           1         11728.5-V         Data transmissions           2         11735.0-H         Data transmissions           3         11789.5-V         Occ video (half transcomm)           4         11796.0-H         Data transmissions           5         11836.0-V         Unknown User [digi           7         11867.0-V         Unknown User [digi           9         11898.0-V         Occ video           10         11904.5-H         Unknown User [digi           11         11929.0-V         Occ video           12         1135.5-H         Occ video           13         11960.0-V         Occ video           14         11997.5-H         Unknown User [digi           17         12028.5-H         Occ video           18         12028.5-H         Occ video           13         1216.5-V         Unknown User [digi           14         1205.5-H         Occ video           13         1205.8-H         Occ video           14         12028.5-H         Occ video           13         1214.8-V         <	an direct- sponders tal video] tal video] tal video] tal video] tal video] tal video] tal video] tal video]
Ku-band         (11.7-12.2 GHz) side of this satused entirely for the Galaxy Latin Americ to-home system.           Telstar 5 (T5)         97° West           1         11728.5-V         Data transmissions           2         11735.0-H         Data transmissions           3         11789.5-V         Occ video (half transcomm)           4         11796.0-H         Data transmissions           5         11836.0-V         Unknown User [digi           7         1867.0-V         Unknown User [digi           9         1898.0-V         Occ video           10         11924.5-H         Unknown User [digi           11         1920.0-V         Occ video           10         11925.5-H         Occ video           11         11920.0-V         Occ video           13         11960.0-V         Occ video           14         11922.0-V         Occ video           15         1191.0-V         Unknown User [digi           17         12028.5-H         Occ video           18         12058.0-V         Occ video           12         12252.5-H         Occ video           13         1215.0-V         Unknown User [digi           12058.0-V         Occ video	an direct- sponders tal video] tal video]
Ku-band         11.7-12.2         GHz) side of this sature of the Galaxy Latin Americ to-home system.           Telstar 5 (T5)         97° West           1         11728.5-V         Data transmissions           2         11735.0-H         Data transmissions           3         11789.5-V         Docc video (haft transmissions           4         11796.0-H         Data transmissions           5         11836.0-V         Unknown User (digi           9         11836.0-V         Unknown User (digi           9         11896.0-V         Doc video           11         1194.5-H         Unknown User (digi           9         11896.0-V         Occ video           11         1192.5-H         Occ video           11         1192.5-H         Unknown User (digi           11         1192.5-H         Occ video           11         1192.5-H         Unknown User (digi           11         1192.5-H         Unknown User (digi           11         122.5-H         Occ video           12         11935.5-H         Occ video           13         11960.0-V         Unknown User (digi           14         1225.5-H         Occ video           12         10	an direct- sponders tal video] tal video] tal video] tal video] tal video] tal video] tal video] usiness TV
Ku-band         911.7-12.2         GHz) side of this sature of the Galaxy Latin Americ to-home system.           Telstar 5 (T5)         97° West           1         11728.5-V         Data transmissions           2         11735.0-H         Data transmissions           3         11789.5-V         Occ video (half transcrimtsions)           4         11796.0-H         Data transmissions           5         11836.0-V         Unknown User [digi           9         11898.5-V         Occ video (half transcrimtsions)           1         11796.0-H         Data transmissions           5         11836.0-V         Unknown User [digi           9         11898.5-H         Occ video           10         1194.5-H         Unknown User [digi           11         11920.0-V         Occ video           13         11960.0-V         Occ video           14         11997.5-H         Unknown User [digi           17         12028.5-H         Occ video           18         12028.5-H         Occ video           11         12084.0-V         Occ video           12         1215.0-V         Occ video           13         1215.0-V         Occ video           13	an direct- sponders tal video] tal video] ta
Ku-band         911.7-12.2         GHz)         Side of this sature of the Galaxy Latin Americ to-home system.           Telstar 5 (T5)         97° West           1         11728.5-V         Data transmissions           2         11735.0-H         Data transmissions           3         11789.5-V         Data transmissions           3         11789.5-V         Data transmissions           1         11796.0-H         Data transmissions           1         11796.0-H         Data transmissions           1         11836.0-V         Unknown User [digi           8         11873.5-H         Unknown User [digi           1         11890.0-V         Occ video           1         11990.0-V         Occ video           1         11991.0-V         Unknown User [digi           1         11991.0-V         Unknown User [digi           1         11991.0-V         Unknown User [digi           1         12053.0-V         Occ video           1         12053.0-V         Occ video           1         12053.0-V         Occ video           1         12053.0-V         Occ video           1         12054.0-V         Unknown User [digi           2	an direct- sponders tal video] tal video] ta
Ku-band         97°         West           Telstar 5 (T5)         97°         West           1         11728.5-V         Data transmissions           2         11735.0-H         Data transmissions           3         11796.0-H         Data transmissions           5         11856.0-V         Unknown User [digi           7         1886.0-V         Unknown User [digi           8         1873.5-H         Unknown User [digi           11         1929.0-V         Occ video           12         11935.5-H         Unknown User [digi           13         11960.0-V         Occ video           14         11929.0-V         Occ video           15         11931.0-V         Unknown User [digi           16         11931.0-V         Occ video           17         12022.0-V         Occ video           18         12028.0-V         Occ video           19         12053.0-V         Occ video           11         12054.0-V         Unknown User [digi           12         12054.0-V         Unknown User [digi           12         12054.0-V         Unknown User [digi           12         12054.0-V         Unknown User [digi <td>an direct- sponders tal video] tal video] ta</td>	an direct- sponders tal video] tal video] ta
Ku-band         911.7-12.2         GHz) side of this sature of the Galaxy Latin Americ to-home system.           Telstar 5 (T5)         97° West           1         11728.5-V         Data transmissions           2         11735.0-H         Data transmissions           3         11789.5-V         Occ video (half transcrimissions           4         11796.0-H         Data transmissions           5         11836.0-V         Unknown User [digi           6         11873.5-H         Unknown User [digi           9         11898.0-V         Occ video           10         11904.5-H         Unknown User [digi           11         1192.0-V         Occ video           13         1195.0-V         Occ video           14         1192.0-V         Occ video           15         11991.0-V         Unknown User [digi           17         12028.5-H         Occ video           18         12058.0-V         Occ video          12         1252.5-H         T.C.I.	an direct- sponders tal video] tal video]
Ku-band         911.7-12.2         GHz) side of this sature of the Galaxy Latin Americ to-home system.           Telstar 5 (T5)         97° West           1         11728.5-V         Data transmissions           2         11735.0-H         Data transmissions           3         11789.5-V         Occ video (half transcrimissions           4         11796.0-H         Data transmissions           5         11836.0-V         Unknown User [digi           6         11873.5-H         Unknown User [digi           9         11898.0-V         Occ video           10         11904.5-H         Unknown User [digi           11         1192.0-V         Occ video           13         1195.0-V         Occ video           14         1192.0-V         Occ video           15         11991.0-V         Unknown User [digi           17         12028.5-H         Occ video           18         12058.0-V         Occ video          12         1252.5-H         T.C.I.	an direct- sponders tal video] tal video]
Ku-band         911.7-12.2         GHz) side of this sature of the Galaxy Latin Americ to-home system.           Telstar 5 (T5)         97° West           1         11728.5-V         Data transmissions           2         11735.0-H         Data transmissions           3         11789.5-V         Occ video (half transcrimssions           4         11796.0-H         Data transmissions           5         11836.0-V         Unknown User [digi           9         11884.0-V         Occ video (half transcrimssions)           1         11796.0-H         Data transmissions           5         11836.0-V         Unknown User [digi           9         11898.0-V         Occ video           10         11904.5-H         Unknown User [digi           11         11920.0-V         Occ video           13         11960.0-V         Occ video           13         11960.0-V         Occ video           14         12028.5-H         Occ video           15         11991.0-V         Unknown User [digi           17         12028.5-H         Occ video           18         12028.5-H         Occ video           19         1205.0-V         Occ video           11	an direct- sponders tal video] tal video]

13 14	11960-H	CCTV-4 (China)	3	117
14	11990-V 11990-H	Data transmissions Fordstar [Digicipher 2]	5	118
16	12020-H	FM <sup>2</sup> services	5	110
17	12050-V	CBS Newsnet and affiliate feeds		
		(half-transponders)-mixture of		
		digital SNG and analog feeds	6	118
18	12050-H	Honk Kong TVB Jade Channel		
		(Chinese) [videocrypt]	7	119
19	12080-H	DirectPC [digital]	8	119
20	12110-V	Data transmissions	12	120
21	12110-H	Bob Jones University home	40	
22	12140-H	education (occ)/Occ video	15	121
22 23	12140-H	Data transmissions CBS Newsnet and affiliate feeds	17	117
23	12170-0	(half-transponders)-mixture of	11	
		digital SNG and analog feeds	18	117
24	12170-H	The Filipino Channel [Oak]		
C.n.	nonat 4 /P	4) 1019 Weet	19	117
Sb	acenet 4 (o	4) 101° West	20	118
Tran	sponders 19 (	11740-H), 21 (11900-H), and 23	0.4	440
(120	060-H) have fai	led on this satellite.	21	118
20	11820-H		30	121
22			30	121
24	12140-H	E.M.G. courses [Digital video]	1	
		(upper half)	0.1	
_			2011	dari
DB	S-1 101.2° W	//DBS-2 & DBS-3 100.8° W	No vi	ideo h
_				trans
		ovide direct-to-home operate in the 12.2-12.7 GHz		
	range.	operate in the 12.2-12.7 GHz	Anil	k E1
000	range.		AIII	K EI

#### GE-1 (GE1) 103° West Qualcomm data (digital) 11720-H 11740-V 11760-H Data transmissions NBC Eastern Time Zone 23 programming Data transmissions 46 11780-V Data transmissions Empire Sports (Wegener digital/Kentucky Educational TV (KET) [Digicipher] NBC Pacific Time Zone 11820-V 11840-H 7 programming Qualcomm data [digital] NBC Mountain Time Zone 8 9 11860-V 11880-H programming Qualcomm data [digital] Microspace Velocity [digital]/ Serblan TV/TV Polonia NSN data transmissions 11900-V 10 12 11940-V 13 11960-H [digita]] Qualcomm data [digital] NBC Contract Channel 11980-V 12000-H 12020-V 12040-H 12060-V 12080-H 14 15 16 17 NBC Contract Channel Starnet [Digicipher] NBC Newschannel [Wegener 18 19 digital] Vyvx TV Commercials distribution (Digicipher)/Occ 20 12100-V distribution [Digicipher]/Occ video NBC/MSNBC/CNBC/NBC NewsChannel SNG feeds [Wegner digital] Chinese Communications Channel (CCC) [Oak] NBC Newschannel SNG/NBC Contract Channel –mixture of Wegener digital SNG and analog feeds Fed Ex TV [BMAC]/Occ video 21 12120-H 22 12140-V 23 12160-H 24 12180-H

#### AD A (CCTA) 1059 We **GS**1

World Radio History

5	1 AM-4 (651)	4) 105° West
1 2 3 4 5	11730-H	Data transmissions
2	11791-H	Data transmissions
3	11852-H	Occ video
4	11913-H	Data transmissions
5	11974-H	Occ video/Court TV Backhauls
		(occ video)
6	12035-H	CBS NewsNet SNG feeds
7	12096-H	CNN Newsbeam/Occ video
8	12157-H	CNN Newsbeam (occ vdieo)/
		CNN Newsource International
9	11744-V	Data transmissions
10	11805-V	Data transmissions
11	11866-V	ABSAT (ABC) SNG feeds
12	11927-V	Data transmissions
13	11988-V	CNN Newsbeam/occ video
14	12049-V	Data transmissions/Unknown
1.4	12043-4	user [digital video]
15	12110-V	CNN Newsbeam/occ video
16	12171-V	Data transmissions/Unknown
		users [digital video]
_		
An	ik E2 (A1)	107.3° West
-		
Eve	VICE MAL DRC COR	vice user transponders 1, 0, 11

Expressvu DBS service uses transponders 1, 2, 11, 13-14, 22-26, and 31-32. Star Choice DBS service uses transponders 9-10, 16 and 27-29.

## **By Robert Smathers**

_	
778-V	CanCom [digital video]
804-V	Shaw [digital video]
839-V	Canadian Parliamentary Access
	Channel, Youth TV E&W, Vision
	TV, CHSC Shopping [digital video]
865-V	Moviepix!; The Movie Network
000-4	[digital video]
900-V	Rogers Network [digital video]
926-V	Rogers Network digital video
048-V	Saskatchewan
	CommunicaNetwork [digital]
144-V	Telesat Canada stationkeeping
	(GLACS)
730-H	Bravo Canada, Much Music
756-H	Canada [digital video]
/ 20-11	Discovery Channel Canada/Life Network/The Sports Network/
	CRC Newsworld [dinital]
791-H	Showcase F&W [digital video]
817-H	CBC Newsworld [digital] Showcase E&W [digital video] Superchannel, Moviemax,
	Family Channel [digital video]
852-H	TV Ontario, TFO (French),
	Ontario Legislature [digicipher]
122-H	Telesat Canada stationkeeping
	(GLACS)
_	
idad '	I SD1 109.2° West
hac has	n seen on any Solidaridad 1 Ku-
sponde	
sponde	•
1 (AZ)	111° West
e to the l	loss of the south solar panel on
	Anik E1 Ku-band transponders 7-8,
	d 29-32 are off indefinitely
A 7 1-	and addition to be

March 26, 1 11-16, 21-2	996, Ani 26, and 2	s of the south solar panel on k E1 Ku-band transponders 7-8, 9-32 are off indefinitely
according to		
	17-V I	Data transmissions
2 1174	13-V I	Data transmissions
3 1177		Data transmissions
4 1180	)4-V I	Data transmissions
5 1183	39-V I	DirectPC (digital)
2 1174 3 1177 4 1180 5 1183 6 1186 9 1196		NovaNet FM <sup>2</sup> Services
9 1196		Occ video
10 1198	37-V	Occ video
17 1173		Woman's Television Network
		E&W (digital video)
18 1175		Data transmissions
19 1179	91-H I	Data transmissions
20 1181	17-H I	New Country Network, Access
		Network of Alberta, Knowledge
		Network (digital video)
28 1206		RDI feeds

#### Solidaridad 2 (SD2) 112.9º West

Sky TV direct-to-home service uses transponders 1-4, 6-10, 14-16 on Solidaridad 2.

#### Anik C3 (C3) 114.9° W (Inclined Orbit)

This satellite rarely has any Ku-band video transmissions 11900-V Occ video

Morelos 2 (M2) 116.8° West No video has been seen on any Morelos 2 Ku-band

transponder

Anik C1 (C1) 118.6° West 12183-H Occ video 32

#### EchoStar 1/2 & Tempo 1 119ºWest

These direct-to-home satellites operate in the 12 2-12.7 GHz BSS band

SBS	5 (SBS5)	123º West
	11725-H 11780-H	Unknown User [digital video] SCPC services/Data
3	11823-H	transmissions Data transmissions
5	11921-H 11970-H 12019-H	Data transmissions Data transmissions
3	12019-H 12068-H	Data transmissions Data transmissions/Unknown User [digital video]
)	12117-Н	Data transmissions/Unknown User [digital video]
10   1	12186-H 11748-V	Occ video Data transmissions
2	11898-V	WMNB Russian-American TV (inverted video]
3	11994-V 12141-V	Data transmissions Data Transmissions/USC TV [digital]/CSU-Chico [digital]
		Juigitary 000-01100 [digitar]

## Satellite Transponder Guide

## By Robert Smathers

-		-		-	-		_		_	_	
	Galaxy 6 (G6) 74°	Spacenet 3R (S3R) 83°	GE-2 (GE2) 85°	GE-3 (GE3) 87°	Telstar 4 (T4) 89°	Galaxy 7 (G7) 91°	Galaxy 3R (G3R) 95	Telstar 5 (T5) 97	Galaxy 4 (G4) 99°	Spacenet 4 (S4) 101°	GE-1 (GE1) 103*
1 ▶	Tokyo BS New York feeds	(none)	0/v	Associated Press TV [MPEG/DVB]	Natl Jewish TV/o/v	Sega Channel Interactive (digital)	TVN Theatre 1 (V2+)	Telequest DBS {Digicipher}	SCPC services	Data Transmissions	o/v
2 🕨	0/V	(none)	0/v	American Independent Network (AIN) [CLI Spectrumsaver]	Data Transmissions	CBS West [occ VC1]	TVN Theatre 2 (V2+)	Telequest DBS [Digicipher]	Buena Vista TV distribution	STARZ! 2 [V2+]	Data Transmissions
3 ▶	Gospel Music Television	(none)	o/v	WSBK-UPN Boston [V2+]	XXXpiore TV (aduit) [V2+]	Action PPV [V2+]	TVN Theatre 3 (V2+)	Telequest DBS [Digicipher]	SCPC services	Data Transmissions	PBS Alaska/Caribbean , channel (4DTV)
4 ▶	Horse Racing (digital video)	(none)	La Cadena de Milagro	Nebraska Educational TV (NETV) [4DTV]	Shop at Home	fX East (V2+)	TVN Theatre 4 (V2+)	Telequest DBS [Digicipher]	Data Transmissions	Encore- Westerns [V2+]	FOX Sports Ohio/FOX Sports Cincinnati (V2+)
5 ▶	CNN teeds (o/v)	(none)	NASA Contract Channel	Univision [V2+]	FOX feeds	fX East/West [Wegner]	TVN Theatre 5 (V2+)	Telequest DBS [Digicipher]	4 Media Company feeds	Data Transmissions	Hero Teleport (GEMS/HTV) [4DT
6 🕨	NHK (TV Japan) feeds	(поле)	Kuwait TV	(none)	Oui TV (adult) (V2+)	Game Show Network [V2+]	TVN Theatre 6/TVN Promo (V2+)	Telequest DBS [Digicipher]	Shepherd's Chapel Network (Rel)	KNBC-NBC Los Angeles (PT24W) [V2+]	WNBC-NBC Nev York (PT24E) [V2+]
7 ▶	Video Catalog Channel (VCC)	(поле)	Data Transmissions	Data Transmissions	Adam and Eve/Spice (adult)/Hot Spice [Digicipher]	The Golf Channel [V2+]	Guthy-Renker TV (infomercials)/TVN Theatre 7 [V2+]	0/V	0/v	3BTV	Cornerstone TV (Rel
8 ▶	Horse Racing {digital video]	(none)	Oata Transmissions	(none)	ABC feeds East [LEITCH]	0/V	Pandamerica Home Shopping/TVN Theatre 8 [V2+]	ABC NewsOne Channel	Telemundo/Telenoticias [PowerVu]	KOMO- ABC Seattle (PT24W) [V2+]	Fox Sports Chicar [V2+]
9 ▶	MuchMusic U.S. [V2+]	(none)		WPIX-Ind New York [V2+]	0/V	CBS Eye on People Network [PowerVu]	TVN Theatre 9- adulTVision (adult) [V2+]	FOX Feeds	WB Oom TV/Network	Data Transmissions	Fox Sports South [V2+]
10 🕨	Horse Racing (digita video)	(none)	Oata Transmissions	(none)	FOX News Edge	United Arab Emirates TV Dubai	Horse Racing [digita video]/o/v	FOX Feeds	0/V	FOXNet (PT24E/W) [V2+]	WKRN-ABC Nashville, TN (PT24E) [V2+]
11 ▶	0/v	(none)	0/V	CNN/SI	Xxxcite (adult) [V2+]	Encore (V2+)	0, V	Exoctasy (adult) [V2+]	0 <sup>7</sup> V	STARZ! East [V2+]	Univision [digital video]
12 🕨	TV Asia [PowerVu]/Horse Racing [digital video]	(none)	Data Transmissions		Horse Racing [digita video]/ACN	Romance Classics [V2+]	RAI TV/Infomericals	Exotica (adult) [V2+]	o/v	Hero Teleport Contract Channel	Wisdom Network
13 ▶	RTPi (Portugal)	DayStar TV Network	Data Transmissions	SCPC/FM2 services	FOX feeds West	Ovation/CSN/Kaleid- oscope/Bloomberg/- Box [Digicipher]	Horse Racing (digita video)/o/v	FOX feeds East	0/v	Data Transmissions	For Sectors South Sports Alternate (occ)/or H
14 ▶	Horse Racing (digita video)	(none)	USIA Worldnet TV/VOA radio [PowerVu]	CNN feeds	ABC feeds	Independent Film Channel (V2+)	X!/XXXplore Promo (adult)	True Blue (adult) [V2+]	o/v	WWOR-UPN New York [V2+]	Fox Sports New England [V2+]
15 ▶	Midwest Sports Channel [V2+]	(none)	Unknown User [digital video]	KTLA-Ind Los Angeles [V2+]	The X! Channel (adult) [V2+]	Your Choice TV [Digicipher]	0/V	Paramount Syndication/o/v	World Harvest TV (Rel)	Oata Transmissions	Fox Sports Alternate/o/v
16 ▶	Horse Racing [digital video]	(none)	Data Transmissions	CNN International/CNN fN [V2+]	Eurotica (adult) [V2+]	Access Television/The Recovery Network {Digïcipher}	HBO 2 East [V2+]	UPN Network/o/v	CBS West [occ VC1]	NPS Promo Channel	Fox Sports Bay Ar [V2+]
17 🕨	0/V	(none)	Data Transmissions	FM2 services	FOX feeds	(none)	Cinemax 2 East [V2+]	0/V	CBS feeds occ VC1]/WB Network (occ)	(none)	Fox Sports Alternates (occ)
18 ▶	EWTN International/Alaba- ma Cable Network [Powervu]	(none)	0/v	(sone)	PBS National Schedule	Teleport Minnesota/CBS feeds/o/v	Inforamerica TV (Informercials)	0.V	CBS feeds/ Eyemark syndicated feeds	STARZ! West [V2+]	Fox Sports New York [V2+]
19 🕨	University Network- Dr Gene Scott (Rel)	HTS Alternate	Data Transmissions	Fox Sports Detroit [V2+]	Horse Racing [digital]/X! Promo adult)	CBS East (occ VC1)	HBO 3 (V2+)	America s Collectibles Network	CBS East (occ VC1)	(none)	America s Voice TV
20 🕨	0/V	(none)	0/v	Gem Shopping Channel	(none)	FOX News Channel	HBO 2 West [V2+]	0/V	CBS East [occ VC1]	(поле)	AFRTS [Powervu]
21 ▶	0/v	(none)	(none)	Fox Sports World [V2+]	ABC feeds West [LEITCH]	BET on Jazz	Superstar Programming Promo/o/v	ABC West Hot Backup [LEITCH]	CBS feeds/o/v	Oata Transmissions	Univision feeds (oc
22 🕨	Horse Racing (digita video)	(none)	Arab Network of America (ANA)	(none)	ABC feeds East [LEITCH]	(none)	Horse Racing [digital video]	ABC East Hot Backup (LEITCH)	oiv	Data Transmissions	Deutsche Welle TV
23 🕨	Worship TV/Praise TV (Rel) [MPEG2/DVB]	Home Team Sports (HTS)	NHK Secondary Feeds	(none)	0/¥	fX Movies [V2+]	3 Angels Broadcasting	OKV	SCOLA [Wegener]/LDS TV (occ)/B&W Network	Data Transmissions	Outlaw Music Channel (o/v)
24 ▶	Hਹrse Racing (digital video]/o/v	(none)	0/V	America One	0/v	Inti Channei/Encore Themed Channels [4DTV]	Horse Racing [digital video]/o/v	0/V	CBS Newspath	KPIX-CBS San Francisco (PT24W) [V2+]	WSEE-CBS Erie, PA (PT24E) [V2+]

# SATELLITE SERVICES GUIDE

## Satellite Transponder Guide

## By Robert Smathers

											_
Anik E2 (A1) 107.3°	Solidaridad 1 (SD1) 109.2°	Telesat E1 (A2) 111°	Solidaridad 2 (SD2) 112.9°	Morelos 2 (M2) 116.8*	Galaxy 9 (G9) 123°	Galaxy 5 (G5) 125°	Satcom C3 (F3) 131°	Galaxy 1R (G1) 133°	Satcom C4 (F4) 135°	Satcom C1 (F1) 137°	
CBC-H English Eastern	Data Transmissions	Data Transmissions	Data Transmissions	Data Transmissions	0/V	Disney East [V2+]	Family Channel-E/W/ FIT TV/IFE [PowerVu]	Comedy Central West [V2+]	American Movie Classics (AMC) [V2+]	Various Fox Sports Nets [V2+]	<b>4</b> 1
0.4	Data Transmissions	(Inactive)	Data Transmissions	Unknown User [digital video]	0.'v	Playboy (adult) [V2+]	The Learning Channel [V2+]	Univision/Galavision [PowerVu]	Request TV PPV [Digicipher]	KMGH-ABC Denver [V2+]	42
Unknown user [digital]	SCPC services	Data Transmissions	Data Transmissions	Data Transmissions	NHK TV	Trinity Broadcasting (Rel)	Viewer's Choice PPV [digital video]	Encore Themed Services [4DTV]	Nickelodeon East [V2+]	KRMA-PBS Denven [V2+]	4 3
Cancom [PowerVu]	Data Transmissions	Data Transmissions	Data Transmissions	Data Transmissions	General Communication (digital wdwo]	Sci-Fi (V2+)	Lifetime West [V2+]	TV Food/Dutdoor Life Networks (Digicipher)	Lifetime East (V2+)	Data Transmission	4 4
CBC feeds	(none)	Data Transmissions	o/v	Data Transmissions	Showtime/TMC/SDC- (W) [4DTV]/VH- 1(W)[Powervu]	CNN [V2+]	Ddyssey (Rel)	Classic Arts Showcase	Product Information Network	KDVR-Fox Denver [V2+]	◀ 5
0 V	Data Transmissions	(Inactive)	Data Transmissions	Unknown User (digital video)	0 V	WTBS-Ind Atlanta [V2+]	Court TV/NW Cable News [4DTV]	Z-Music	Madison Square Garden (V2+)	KCNC-CBS Denver [V2+]	4 6
CBC-M feeds	Unknown User [digital video]	Data Transmissions	0.7	Data Transmissions	TVN Digital Theaters 1-8 [4DTV]	WGN-Ind Chicago [V2+]	C-SPAN 1	Disney West (V2+)	Bravo (V2+)	SSN FOX Sports West [V2+]	47
0.V	Data Transmissions	(Inactive)	Data Transmissions	XHGC canal 5	General Communication [digital video]	HBO West (V2+)	QVC-2 Fashion Channel	Cartoon Network [V2+]	Prevue Channel	NBC-East	48
CBC-B English Atlantic	Multivision DBS [Digicipher]	(Inactive)	(nonė)	Unknown User [digital video]	TVN Digital Theaters 9-16 (4DTV)	E <b>SP</b> N (V2+)	Mus c Choice [4DTV]	ESPN2 Blackout [V2+]/SAH	QVC Network	FOX Sports Net Base 1	49
Cancom (PowerVu)	Mexican Government Channel	(Inactive)	(none)	XEIPN canal 11	TVN Digital Theaters 17-24 [4DTV]	MOR Music	Amer ca's Store	MSNBC [V2+]	Home Shopping Network (HSN)	SSN FOX Sports SW [V2+]	<b>4</b> 10
CBC-A French [Powervu]	Multivision DBS [Digicipher]	(Inactive)	Unknown User {digital video]	Unknown User [digital video]	TVN Digital Theaters 25-32 (4DTV)	Family Channel East [V2+]	Fox Sports Net Base [V2+]	Eternal Word T⊮ Network (Rel)	SpeedVision	Q-V	<b>4</b> 11
Cancom (PowerVu)	(snon)	ov	(none)	(no <b>n</b> e)	General Communication [digital video]	Discovery West [V2+]	History Channel {V2+}	Valuevision	(none)	Data Transmissions	<b>4</b> 12
CBC-C English Pacific	0.1	(Inactive)	(none)	Unknown User (digital video)	TVN Digital Theaters 33-35/GRTV [4DTV]	CNBC (V2+)	The Weather Channel [V2+]	Encore Themed Services (4DTV)	Travel Channel [V2+]	Fox Sports Midwest [V2+]	<b>√</b> 13
Cancom [PowerVu]	Data Transmissions	0.1	Data Transmissions	XEW canal 2	Sundance Channel (V2+)	ESPN2 (V2+)	New England Sports Network (V2+)	ESPN Alternate [V2+]/SAH	California Channel [PowerVu]	KUSA-NBC Denver (V2+)	4 14
0 V	Multivision DBS [Digicipher]	(Inactive)	Data Transmissions	Unknown user (digital video)	Showtime West [V2+]	HBO East [V2+]	(none)	CNNSI/CNN fn/CNN Intl/T.C.M./CNN Spanish [4DTV]	Animal Planet (V2+)	SC Florida (V2+)	4 15
plobal TV [PowerVu]	Data Transmission	(Inactive)	Data Transmissions	XEIMT Canal 22	General Communïcation [digital video]	Cinemax West [V2+]	M2 <sup>,</sup> Music Television	Turner Classic Movies [V2+]	Request TV 1 (V2+)	FDX Sports Arizona/Americas [Digicipher]	4 16
CBC-D feeds	0.17	(Inactive)	(none)	Unknown User [digital video]	Nickelodeon West [V2+]	TNT (V2+)	Movie Channel East [V2+]	The New Inspirational Network (Rei)	MTV East (V2+)	SSN FOX Sports (alternates) [V2+]	<b>∢</b> 17
Data ransmissions/Unkn own user (digital video)	0.1	(Inactive)	(none)	(none)	The Movie Channel West [V2+]	TNN (V2+)	TVLand	HBD/Cinemax (4DTV)	Viewer's Choice [Digicipher]	FOX Sports Racky Mountain (V2-)	◀ 18
Telesat [PowerVu]	Data Transmissions	TV Northern Canada [PowerVu]/Data Transmissions	Data Transmissions	(none)	MTV West [V2+]	USA East [V2+]	Showtime/TMC/SDC (East) [4DTV]	Cinemax East (¥2+)	C-SPAN 2 [analog]/CSPAN 3 [digital]	FOXNet [V2+]	◀ 19
(Inactive)	(none)	(Inactive)	(none)	Data Transmissions	General Communication [digital video]	BET [V2+]	Jones Computer/GAC/PIN [4DTV]	Home and Garden Network [VZ+]	Showtime East 2 [V2+]	Unknown User [digital] videø]	<b>4</b> 20
) Jelesat (PowerVu)	(nane)	SCPC services Data Transmissions	(none)	Mexican Cable [Digicipher]	ESPNews (V2+)	Knowledge TV	Comedy Central East [V2+]	USA West (V2+)	Discovery East [V2+]	FDX Sports West 2 [V2+]	4 21
(none)	(none)	(Inactive)	(none)	XHIMT canal 7	0//	CNN/HN [V2+]	Animal Planet/Discovery Channel Services [Digicipher]	Nostalgia-Good TV Channel (V2+)	FLIX (V2+)	SSN FOX Sport- NW [V2+] (occo	4 22
CBC-E English	(none)	(Inactive)	Data Transmissions	Mexican Cable (Digicipher)	(none)	A&E [V2+]	E! Entertainment TV (East) [V2+]/E! (West) [PowerVu]	HBO/Cinen:ax [4DTV]	VH-1 [V2+]	KWGN-Ind Denver [V2+]	4 23
CTV (PowerVu)	Unknown User (digital video)	(Inactive)	(none)	XHDF canal 13	General Communication [digite] video	Showtime (East) [V2+]	Digital Music Express Radio (DMX) [digital audio]	Outdoor Channel	CMT (V2+)	SSN Sunsnine Network (%2+)	◀ 24

Unscrambled/non-video Subscription Not available in U.S. o/v = occasional video

## Amateur and Weather Satellite Two-Line Orbital Element Sets

Below is an example of the format for the elements sets presented in this section of the Satellite Service Guide. The spacecraft is named in the first line of each entry. Illustration below shows meaning of data in the next two lines.

#### OSCAR 10

1 14129U 83058B 94254.05030619 -.00000192 00000-0 10000-3 0 3080 2 14129 26.8972 308.5366 6028238 209.9975 94.5175 2.05881264 56585

Catalog # Ind. Desig.		Period cay Rate 0000192	↓ 00000-0 1	Not used 00000-30 3080
2 14129 Catalog # Inclination	308.5366 6028238 ≺ → Right Asc. of Node	209.9975 Argument of Perigee	< ≽ < Maa	.05881264 5658 5 Mean Motion Revolution # at Epoch

Notice that there is no decimal point printed for eccentricity. The decimal point goes in front of the number. For example, the number shown above for eccentricity would be entered into your computer tracking program as .6028238.

#### AMATEUR RADIO SATELLITES

OSCAR 10 (AMSAT OSCAR 10, A0-10) 114129U 83058B 98048.20806134 -.00000330 00000-0 10000-3 0 5351 214129 26.6440 101.7026 6009121 193.6281 137.5312 2.05883084 82434 OSCAR 11 (UOSAT 2, UOSAT 11, UOSAT OSCAR-11, UO-11) 114781U 84021B 98049.98351771 +.00000263 +00000-0 +52050-4 0 00658 214781 097.8653 026.7631 0010905 299.9667 060.0456 14.69669171747503 Purplice Mattice Contention

2 14/31 097.8053 020.7631 0010905 299.9667 060.0456 14.696691/17/4/503 Russian Mir Space Station 1 6609U 86017A 98049.14164222 .00002917 00000-0 38442-4 0 2588 2 16609 51.6606 288.3347 0005365 32.7496 327.3752 15.62205459685437 OSCAR 16 (PACSAT, AMSAT OSCAR-16, A0-16) 1 20439U 90005D 98050.17338202 +.00000052 +00000-0 +36660-4 0 01501 2 20439 098.5214 134.7813 0011004 198.9329 161.1447 14.30041118421535 SSCAR 17 (0015 0015 0015 001 17 0015 017)

2 20439 098.5214 134.7813 0011004 198.9329 161.1447 14.30041118421535 OSCAR 17 (DOVE, DOVE OSCAR-17, DO-17) 1 20440U 90005E 98050.20449628 +.00000082 +00000-0 +48451-4 0 01438 2 20440 098.5258 135.8542 0010751 198.4635 161.6161 14.30185686421570 OSCAR 18 (WEBERSAT, WEBERSAT OSCAR-18, WO-18) 1 20441U 90005F 98050.20816924 +.00000029 +00000-0 +28002-4 0 01370 2 20441 098.5253 135.7269 0011704 198.8960 161.1791 14.30150279421579 OSCAR 19 (LUSAT, LUSAT OSCAR-19, LO-19) 1 20442U 90005G 98050.15528096 +.000000032 +00000-0 +28871-4 0 01485 2 20442 098.5274 136.4874 0011728 198.1957 161.8810 14.30269442421592 OSCAR 20 (JAS 18, FUJI 2, FUJI OSCAR 20, FO-20) 1 20480U 90013C 98050.18438002 +.0000010 +00000-0 +92600-4 0 00471 2 20480 099.0752 330.6474 0540408 178.2799 182.0329 12.83241548376389 RS-12/13 (Radio Sputnik 12/13, Cosmos 2123)

RS-12/13 (Radio Sputnik 12/13, Cosmos 2123) 1 21089U 91007A 98050.21242035 +.00000010 +00000-0 -53362-5 0 00502 2 21089 082.9225 095.4635 0029127 332.6956 027.2665 13.74091969353083 OSCAR 22 (UoSAT-F, UoSAT-5, UOSAT OSCAR 22, UO-22)

OSCAR 22 (UoSAT-F, UoSAT-5, UOSAT OSCAR 22, UO-22) 1 21575U 91050B 98050.20674501 .00000090 00000-0 44219-4 0 8365 2 21575 98.2683 106.5739 0006739 229.280 130.8322 14.37116214345965 OSCAR 23 (KITSAT-A, KITSAT-1, KITSAT OSCAR-23, KO-23) 1 22077U 92052B 98049.91154488 -.00000037 00000-0 10000-3 0 7258 2 22077 66.0804 348.6564 0004966 338.1133 21.9671 12.86306827259484 OSCAR 27 (EYESAT-A, EYESAT-1, AMSAT OSCAR-27, A0-27 1 22825U 93061C 98050.16830364 +.00000078 +00000-0 +48917-4 0 06288 2 22825 098.5191 123.5670 0007709 237.6624 122.3811 14.27757633229311 OSCAR 26 (ITAMSAT, ITAMSAT OSCAR-26, IO-26) 1 22826U 93061D 98050.18773904 +.00000021 +00000-0 +26009-4 0 06249 2 22826 098.5203 123.8976 0008477 237.8371 122.2007 14.27867989229336 OSCAR 25 (KITSAT-B, KITSAT-2, KITSAT OSCAR-25, KO-25)

OSCAR 25 (KITSAT-B, KITSAT-2, KITSAT OSCAR-25, KO-25) 1 22828U 93061F 98050.16237395 +.00000021 +00000-0 +25480-4 0 06116

2 22828 098.5168 123.9742 0009094 222.1087 137.9364 14.28215924197461

22202 030612.03120 12001200 12001200 127.3504 14.20213924 197461 0SCAR 28 (POSAT, POSAT 0SCAR-28, PO-28) 1 22829U 93061G 98050.18599968 +.00000014 +00000-0 +22744-4 0 06275 2 22829 098.5173 124.1141 0009250 220.8446 139.2027 14.28202739229380

2 22829 096.5175 124.1141 0005200 220.5176 124.121 RS-15 (Radio Sputnik 15) 1 23439U 94085A 98050.17360212 -.00000039 +00000-0 +10000-3 0 02946 2 23439 064.8178 113.4664 0145903 084.1783 277.5750 11.27529083129783 0SCAR 29 (FUJI 3, FUJI 0SCAR-29, F0-29) 1 24278U 96046B 98050.04908713 -.00000023 +00000-0 +15705-4 0 01723 0 44278 008 5154 052 2745 0350618 266 3526 089.7461 13.52638121074497

2 24278 098.5154 062.2745 0350618 266.3526 089.7461 13.52638121074497

RS-16 (Radio Sputnik 16)

1 24744U 97010A 98045.29613905 .00006020 00000-0 18680-3 0 1502 2 24744 97.2616 310.8858 0006220 321.5817 38.4975 15.33744015 53168

#### WEATHER/IMAGING SATELLITES

**Geostationary Satellites** 

GOES 2 (Standby spacecraft-US 136.860 MHz on continuously, high power) 1 10061U 77048A 98048.03062537 .00000051 00000-0 10000-3 0 9393 2 10061 13.0967 30.3225 0006930 188.4058 123.4233 1.00255656 20553

210061 13.0967 30.3225 0006930 188.4058 123.4233 1.00256565 20553 GOES 3 (Standby spacecraft-US 137.190 MHz on continuously, high power) 110953U 78062A 98047.98362051 - .00000096 00000-0 00000+0 0 9011 210953 12.1290 33.4381 0004370 219.1041 140.9194 1.00279796 25173 GOES 7 (Standby spacecraft-US) 117561U 87022A 98047.57036481 - .00000144 00000-0 10000-3 0 4642 217561 4.2355 65.4783 0002103 256.2248 291.6883 1.00282227 23410 COES 8 (Operational East US)

GOES 8 (Operational East-US)

1 23051U 94022A 98048,30565853 -00000252 00000-0 10000-3 0 346 2 23051 0.2609 274.1760 0004298 10.2869 256.9333 1.00257869 21480

GOES 9 (Operational West-US) 1 23581U 95025A 98048.75705521 .00000084 00000-0 00000+0 0 7989 2 23581 0.1160 97.0943 0003264 232.5884 314.9463 1.00268430 10047 GOES 10 (Standby spacecraft-US post launch testing continues) 1 24786U 97019A 98028.34013576 -.00000082 00000-0 00000+0 0 1654

1 24786U 97019A 98028.34013576 -.0000082 00000-0 00000+0 0 1654 2 24786 0.0827 69.9528 0008201 236.0143 197.1122 1.00262241 2817 ELEKTRO (Operational Russian spacecraft) 1 23327U 94069A 98041.82529514 -.00000121 00000-0 00000+0 0 4767 2 23327 1.2715 88.8218 0002019 178.9265 246.2882 1.00272653 12056 Feng Yun 2B (Operational Chinese spacecraft) 1 24834U 97029A 98047.41256944 -.00000339 00000-0 00000+0 0 1235 2 24834 0.7216 254.6242 0001074 13.8455 130.9488 1.00277954 2518 Meteosat 5 (Operational ESA spacecraft moving to 65 deg East aka MOP-2)

Meteosat 5 (Operational ESA spacecraft moving to 65 deg East, aka MOP-2) 1 21140U 91015B 98045.63869792 .00000061 00000-0 00000+0 0 4227 2 21140 1.7670 78.1453 0001386 162.5682 141.0504 1.00422838 27694

Meteosat 6 (Operational ESA spacecraft) 1 22912U 93073B 98039.11568866 -.00000027 00000-0 0000+0 0 9931 2 22912 0.2721 317.4415 0000788 356.5756 225.4462 1.00272770 13886

Meteosat 7 (Operational ESA spacecraft) 1 24932U 97049B 98046.70357060 -.00000091 00000-0 00000+0 0 1031 2 24932 1.4845 290.3929 0003807 359.8161 98.5345 1.00273582 1686

2 24932 1.4845 290.3929 0003807 359.8161 98.5345 1.00273582 1686 GMS 4 (Standby Japanese spacecraft, aka Himawari 4) 1 20217U 89070A 98047.36201852 -.00000372 00000-0 10000-3 0 7143 2 20217 3.0095 71.7843 0001329 169.9478 154.9160 1.00254714 31521 GMS 5 Operational Japanese spacecraft, aka Himawari 5) 1 23522U 95011B 98026.48738160 -.00000284 00000-0 10000-3 0 5841 2 23522 0.4230 4.9362 0001135 304.3474 131.6016 1.00264097 10350

#### Near Polar/Polar Orbiting Imaging Spacecraft

NOAA 12 (Operational morning US spacecraft 137.500 MHz APT) 1 21263U 91032A 98049.01090968 .00000049 00000-0 40733-4 0 7039 2 21263 98.5325 60.6607 0012219 302.9993 57.0011 14.22790675351313

NOAA 14 (Operational afternoon US spacecraft 137.620 MHz APT) 1 23455U 94089A 98049.03859475 .00000096 00000-0 77714-4 0 3618 2 23455 99.0255 6.2935 0009646 326.5808 33.4753 14.11739530161639

2 23455 99.0255 6.2935 0009646 326.5808 33.4753 14.11739530161639 Meteor 2-21(Russian spacecraft, off at last report) 1 22782U 93055A 98045.88785862 .00000035 0000-0 17858-4 0 6247 2 22782 82.5488 225.5107 0023490 75.0407 285.3352 13.83091628225133 Meteor 3-5 (Operational Russia spacecraft 137.850 MHz APT) 1 21655U 91056A 98047.55692564 .00000051 0000-0 10000-3 0 430 2 21655 82.5524 250.0729 0013764 83.7394 276.5264 13.16859313312870 DMSP B5D2-7 (DoD meteorological polar orbiter: downlink encrypted) 1 23233U 94057A 98049.05476225 .00000128 00000-0 91857-4 0 5541 2 3233 98.7456 107.1766 0011683 245.4879 114.5077 14.12886158179084 DMSP B5D2-8 (DoD meteorological polar orbiter: downlink encrypted)

DMSP B5D2-8 (DoD meteorological polar orbiter: downlink encrypted) 1 23533U 95015A 98049.06026587 .00000056 00000-0 53878-4 0 3035 2 23533 98.8517 55.0815 0007772 118.1248 242.0712 14.12837177149887

DMSP B5D2-9 (DDD meteorological polar orbiter: downlink encrypted) 1 24753U 97012A 98049.03075049 .0000093 00000-0 73436-4 0 3531 2 24753 98.8979 97.3300 0009889 73.3466 286.8792 14.13037794 45109

## EARTH RESOURCES IMAGING SATELLITES

OKEAN 1-7 (Russian Okean 4 137.400 MHz) 1 23317U 94066A 98048.54533205 .00000059 00000-0 55345-5 0 3059 2 23317 82.5409 217.4572 0024297 255.2869 104.5648 14.74195084180454 SICH-1 (Russian Oceanographic spacecraft 137.400 MHz) 1 23657U 95046A 98045.40501771 .00000181 00000-0 24361-4 0 2328 23657 95520 ...

2 23657 82.5330 1.5837 0026218 237.2610 122.6074 14.73649235132259

## Amateur Satellite Frequency Guide

AMSAT OSCAR 10 (AO-10)

Uplink 435.030-435.180 MHz (CW/LSB)/Downlink 145.975-145.825 MHz (CW/USB)/Beacon: 145.810 MHz (Steady unmodulated carrier)

#### OSCAR 11 (UoSAT 11/UO-11)

Downlink 145.825 MHz FM, 1200 Baud PSK/Beacon 2401.500 MHz. The operating schedule: ASCII status (210 seconds), ASCII bulletin (60 seconds), BINARY SEU (30 seconds), ASCII TLM (90 seconds), ASCII WOD (120 seconds), ASCII bulletin (60 seconds), and BINARY ENG (30 seconds).

#### AMSAT OSCAR 16/PACSAT (A0-16)

Uplinks 145.900, 145.920, 145.940 and 145.960 MHz FM, 1200 bps Manchester FSK/Downlinks 437.0513 and 437.025 (secondary) MHz SSB, 1200 bps RC-BPSK and 1200 baud PSK/Beacon 2401.1428 MHz

#### **DOVE (D0-17)**

Downlink 145.825 MHz FM, 1200 baud AFSK/Beacon 2401.220 MHz. DOVE is presently sending 1200 baud AX.25 (standard packet) ASCII telemetry about every minute on two meters. On S-band it transmits PSK flags continuously and also the same data that is sent on 2 meters.

#### WEBERSAT (WO-18)

Downlink 437.104 MHz SSB, 1200 baud PSK AX.25

#### LUSAT (LU-19)

Uplink 1200 bps Manchester FSK: 145.840, 145.860, 145.880 and 145.900/Downlinks 437.125 and 437.150 (secondary) MHz SSB, 1200 bps RC-BPSK

#### Fuji OSCAR 20 (FO-20)

JA mode: Uplink 145.900-146.000 MHz (CW/LSB)/Downlink 435.800-435.900 MHz (CW/USB). FO-20 in mode JA continuously.

#### **OSCAR 22 (U0-22)**

Uplink 145.900 or 145.975 MHz FM/Downlink 435.120 MHz FM 9600 baud FSK

#### KITSAT 23 (KO-23)

Uplink 145.850 and 145.900 MHz FM/Downlink 435.175 MHz FM 9600 baud FSK

#### KITSAT (K0-25) Uplink 145.980 MHz FM/Downlink 436.5 MHz FM, 9600 baud FSK

#### ITAMSAT (IO-26)

Uplink 145.875, 145.900, 145.925 and 145.950 MHz FM/Downlink 435.822 MHz SSB, 1200 baud PSK

## **OSCAR 27 (AO-27)** Uplink 145.85 MHz FM/Downlink 436.792 MHz FM

The Radio Amateur Satellite Corp.

#### Fuji OSCAR 29 (FO-29)

Voice/CW Mode JA: Uplink 145.900-146.000 MHz (CW/LSB)/Downlink 435.800-435.900 MHz (CW/USB). Digital Mode JD: Uplink 145.850, 145.870 and 145.910 MHz FM/Downlink 435.910 MHz FM 9600 baud BPSK

#### Radio Sputnik 10 (RS-10)

Uplink 145.865-145.905 MHz (CW/SSB)/Downlink 29.360-29.400 MHz (CW/SSB) Not operational at this time.

#### Radio Sputnik 12 (RS-12)

Uplink 145.910-145.950 MHz (CW/SSB)/Downlink 29.410-29.450 MHz. Operational, now in mode A.

#### Radio Sputnik 15 (RS-15)

Uplink 145.858-145.898 MHz (CW/SSB)/Downlink 29.354-29.394 MHz (CW/SSB)

#### Radio Sputnik 16 (RS-16)

Uplink 145.915-145.948 MHz/Downlink 29.415-29.448 MHz, HF Beacons 29.408 and 29.451 MHz, UHF Beacon 1 435.504 MHz, UHF Beacon 2 435.548 MHz

## Radio Sputnik 17/Sputnik 40 (RS-17)

Downlink 145.820 MHz

#### **MIR Space Station**

Uplink: 437.850 MHz/Downlink: 145.800 MHz From March 1, 1998 the SAFEX MIR 70-cm repeater will be operational. Uplink 435.750 MHz FM/Downlink 437.950 MHz FM, subaudible tone 141.3 Hz

NO.

**OBJ INT-OESIG/COMMOM NAME** 

## Geostationary Satellite Locator Guide

This guide shows the orbital locations of 260 active geostationary/synchronous satellites at publication deadline. Synchronous satellite location information is supplied to Satellite Times by NASA's Goddard Space Flight Center-Orbital Information Group (Mr. Adam Johnson). We are particularly grateful to the following individuals for providing payload information and analysis: Earth News: Philip Chien; Molniya Space Consultancy: Mr. Phillip Clark; Baylin Publications: Dr. Frank Baylin: JSC NASA: Dr. Nicholas Johnson: University of New Brunswick: Mr. Richard B. Langley, Havard-Smithsonian Center for Astrophysics: Jonathan McDowell; U.S. Space Command/Public Affairs; Naval Space Command/Public Affairs; NASA NSSDC/ WDC-A, Goddard Space Flight Center; and the Satellite Times staff

d indicates that satellite is drifting (moving into a new orbital slot or at end of life). i indicates an orbital inclination greater than 2 degrees. # indicates that the satellite has started into an inclined orbit

#### **Radio Frequency Band Key**

#### Satellite Service Key

VHF	136-138 MHz	AOR	Atlantic Ocean Region
P band	225-1,000 MHz	APR	Asia/Pacific Ocean Region
L band	1.4-1.8 GHz	BSS	Broadcast Satellite Service
S band	1.8-2.7 GHz	DARS	Digital Audio Radio Service
C band	3.4-7.1 GHz	FSS	Fixed Satellite Service
X band	7.25-8.4 GHz	Gov	Government
Ku-band	10.7-15.4 GHz	Inti	International
Ku band	10.7-15.4 GHz	IOR	Indian Ocean Region
K band	15.4 -27.5 GHz	MSS	Mobile Satellite Service
Ka band	27.5-50 GHz	MET	Meteorological Satellite Serv.
Millimeter	> 50 GHz	Mil	Military
		POR	Pacific Ocean Region

OBJ INT-OESIG/COMMOM NAME NO.	LONG (OEG)	TYPE SATELLITE
22912 1993-073B Meteosat 6/MOP 3 (ESA)	0.0 <mark>E</mark> #	MET (P/L/S) Operational
	0.05	Metsat
23730 1995-067A Telecom 2C (France)	2.9E	FSS-Gov/Mil (S/C/X/Ku)
23712 1995-060A USA 115/Milstar 2 (US)	4.0E/i 5.2E	FSS-Milcomsat (P/S/K)
25049 1997-071A Sirius 2 (Sweden) 20193 1989-067A Sirius/Marcopolo 1/BSB R1	5.2E 5.8E	BSS (Ku) BSS (Ku)
22921 1993-076A USA 98/NATO 4B (NATO)	5.9E/i	FSS-Milcomsat (P/S/X)
25134 1998-002A Skynet 4D (UK)	6.0E	FSS-Milcomsat (P/S/X/Ka)
22028 1992-041B Eutelsat 2F4 (EUTE)	6.9E	FSS (S/Ku)
21056 1991-003B Eutelsat 2F2 (EUTE)	9.9E	FSS (S/Ku)
19596 1988-095A Raduga 22 (CIS)	11.0E/i	FSS-Gov/Mil (X/C)
22557 1993-013A Raduga 29 (CIS)	11.3E/i	FSS-Gov/Mil (X/C)
22269 1992-088A Cosmos 2224 (CIS)	11.9E#	FSS-Mil Early Warning (X)
24665 1996-067A Eutelsat 2F7/Hot Bird 2 (EUTE)	12.0E	BSS (Ku)
24208 1996-044A Italsat 2 (Italy)	13.1E#	FSS/MSS (L/S/K/Ka)
20777 1990-079B Eutelsat 2F1 (EUTE)	13.3E	FSS (S/Ku)
23537 1995-016B Eutelsat 2F6/Hot Bird 1 (EUTE)	13.6E	BSS (Ku)
21055 1991-003A Italsat 1 (Italy)	14.4E#	FSS/MSS (S/K/Ka)
24931 1997-049A Hot Bird 3 (EUTE)	15.9E	BSS (Ku)
21803 1991-083A Eutelsat 2F3 (EUTE)	15.9E	FSS (S/Ku)
19688 1988-109B Astra 1A (Lux)	19.1E	BSS (Ku)
21139 1991-015A Astra 1B (Lux)	19.1E 19.1E	BSS (Ku)
23686 1995-055A Astra 1E (Lux) 25071 1997-076A Astra 1G (Lux)	19.1E	BSS (Ku) BSS (Ku)
23331 1994-070A Astra 1D (Lux)	19.1E	BSS (Ku)
23842 1996-021A Astra 1F (Lux)	19.2E	BSS (Ku)
22653 1993-031A Astra 1C (Lux)	19.4E	BSS (Ku)
19331 1988-063B Eutelsat 1F5/ECS 5 (EUTE)	21.4E/i	FSS (VHF/Ku)
22175 1992-066A DFS 3 (Germany)	23.5E	BSS (S/Ku/K)
25153 1998-006B Inmarsat 3 F5 (INMA)	25.0E	Intl MSS on-orbit spare (L/
		C)
18351 1987-078B Eutelsat 1F4/ECS 4 (EUTE)	25.3E/i	FŚS (VHF/Ku)
20659 1990-054A Gorizont 20 (CIS)	25.7E/i	FSS (C/Ku)
23948 1996-040A Arabsat 2A (Arabsat)	25.9E	BSS/FSS (C/Ku)
20706 1990-063B DFS 2/Kopernikus (Germany)	28.6E	BSS (S/Ku/K)
24652 1996-062A Arabsat 2B (Arabsat)	30.8E	BSS/FSS (C/Ku)
23200 1994-049B Turksat 1B (Turkey)	31.2E	FSS (Ku)
15629 1985-025A Intelsat 510 (ITSO)	32.9E/i	Intl FSS IOR (C/Ku)
20263 1989-081A Gorizont 19 (CIS)	33.7E/i	FSS (C/Ku)
21821 1991-087A Raduga 28 (CIS)	35.0E/i	FSS-Gov/Mil (X/C)
22963 1993-002A Gais 1 (CIS)	35.9E	BSS (Ku)
23717 1995-063A Gais 2 (CIS) 20929 1990-095A USA 65/DSP F15 (US)	36.0E 37.4E#	BSS (Ku) FSS-Mil Early Warning IOR
20323 1330-0334 034 03/03F F13 (03)	31.45#	F33-Will Early Warning IUR

#### 23775 1996-005A Gorizont 31 (CIS) 23949 1996-040B Turksat 1C (Turkey) FSS (Ku) FSS-Gov/Mil (X/C) Statsionar 42.0E 22981 1994-008A Raduga 1-3 (CIS) 48 7F# 24 23880 1996-034A Gorizont 32 (CIS) 52.9E# FSS (C/Ku) Statsionar 5 19687 1988-109A Skynet 4B (UK) 53.1E/i FSS-Milcomsat (P/S/X/Ka) 21894 1992-010B Arabsat 1C 25045 1997-070A Kupon 1 (CIS) 20203 1989-069B USA 44/DSCS 3A2 (US) 55E BSS/FSS (S/C) 55.0F FSS (Ku) FSS-Milcomsat IOR (P/S/X) 57.0E/i Intl FSS IOR (C/Ku) 23305 1994-064A Intelsat 703 (ITSO) 56.9E 20667 1990-056A Intelsat 604 (ITSO 60.0E FSS-Milcomsat IOR (P/S/X) Intl FSS IOR (C/Ku) 22913 1993-074A USA 97/DSCS 3B10 (US) 20315 1989-087A Intelsat 602 (ITSO) 23839 1996-020A Inmarsat 3F1 (INMA) 60.0E/i 62 OF 63.8E# Intl MSS IOR (L/C) 25110 1997-083A Intelsat 804 (ITSO) Intl FSS IOR (C/Ku) 64.0E 24742 1997-009A Intelsat 801 (ITSO) 64.2E Intl FSS IOR (C/Ku) 21814 1991-0848 Inmarsat 2F3 (INMA) 23461 1995-001A Intelsat 704 (ITSO) 23636 1995-040A PanAmSat 4/PAS 4 (US) Intl MSS IOR (L/C) Intl FSS IOR (C/Ku) FSS/BSS IOR (C/Ku) 65.0E# 65.9F 68.5E 23448 1994-087A Raduga 32 (CIS) FSS-Gov/Mil (X/C) Statsionar 70.0E# 20 13595 1982-097A Intelsat 505 (ITSO) 71.0E/i Intl FSS/MSS APR (L/C/Ku) 22787 1993-056A USA 95/UFO 2 (US) 10669 1978-016A Ops 6391/FitSatCom F1 (US) FSS-Milcomsat IOR (P/S) FSS-Milcomsat IOR (P/S) 71.1E/i 72.7E/i 23589 1995-027A USA 111/UFO 5 (US) 72.8E/i FSS-Milcomsat IOR (P/S/K) FSS-Milcomsat IOR (P/S/I MSS IOR (P/L/C) FSS/MET (S/C) MET (L) FSS (C/Ku) FSS C/Ku) FSS (C/Ku) FSS/DSS (C/Ku) FSS-Data Relay (C) FSS (C/Ku) Statsionar 13 Intl FSS (C/Ku) 08882 1976-053A Marisat 2 (US) 73.0E/i 22027 1992-041A Insat 2A (India) 23327 1994-069A Elektro 1 (CIS) 73.9E# 76.1E# 76.4E 25010 1997-062A Apstar 2R (PRC) 23680 1995-054A Luch 1-1 (CIS) 23314 1994-065B Thaicom 2 (Thailand) 77.1E# 78.3E 24768 1997-016A Thaicom 3 (Thailand) 23653 1995-045A Cosmos 2319 (CIS) 21759 1991-074A Gorizont 24 (CIS) 78.5E 79.6E# 79.6E/i 24435 1996-058A Express 2 (CIS) Intl FSS (C/Ku) 79.9E 13.5E/ 18922 1988-014A Zhongxing 1/DFH2-A1/PRC 22 (PRC)81.5E/i 20643 1990-051A Insat 1D (India) 82.8E 22836 1993-062A Raduga 30 (CIS) 83.8E# FSS (C) BSS/FSS/MET (S/C) FSS-Gov/Mil (X/C) Statsionar 19548 1988-091B TDRS F3 (US) 85.7E/i FSS-Gov (C/S/Ku) FSS (C/Ku) Statsionar 6 FSS (C/Ku) BSS/FSS/MET (S/C) 22880 1993-069A Gorizont 28 (CIS) 23765 1995-003A Measat 1 (Malaysia) 90.1E# 91.4E 22724 1993-048B Insat 2B (India) 93.3E 23731 1995-067B Insat 2C (India) BSS FSS/MET (S/C/Ku) 93.4E FSS (C/Ku) Statsionar 14 BSS/DARS (L/S) 22245 1992-082A Gorizont 27 (CIS) 96.7E/i 25050 1997-071B Indostar 1 (Indonesia) 96.7E 20473 1990-011A Zhongxing 3/DFH2-A3/PRC 26 (PRC)97.8E# 22210 1992-074A Ekran 20 (CIS) 98.4E/i 23723 1995-064A AsiaSat 2 (AC) 100.5E FSS (C) BSS (P) Statsionar-T BSS (C/Ku) 21922 1992-017A Gorizont 25 (CIS 102.5E/i FSS (C/Ku) Statsionar 21 MET (L) 24834 1997-029A Fengyun 2B (PRC) 104.8E# 20558 1990-030A Asiasat 1 (AC) 20570 1990-030A Palapa B2R (Indonesia) 23176 1994-040B BS 3N (Japan) 20771 1990-077A BS 3A/Yuri 3A (Japan) 21668 1991-060A BS 3B/Yuri 3B (Japan) BSS (C) FSS (C) BSS (Ku) 105.5E 107.7F 108.8E (S/Ku) (S/Ku) 108.8E BSS 108.9E BSS 24769 1997-016B BSAT 1A (Japan) 109.0E 19710 1988-111A Zhongxing 2/DFH2-A2/PRC 25 (PRC)110.4E/i 23864 1996-030A Palapa C2 (Indonesia) 112.9E BSS (Ku) FSS (C) FSS (C/Ku) FSS (U/Nu) BSS/FSS (Ku) FSS (C/Ku) 23768 1996-003A Koreasat 2/Mugunghwa 2 (Korea) 114.9E 14985 1986-003A Koreasat Zindugunginwa Z (Korea) 114.9E 14985 1984-049A Zhongxing 5/Chinasat 5/Spacenet 1 (PRC)115 23639 1995-041A Koreasat 1/Mugunghwa 1 (Korea) 115.9E 21964 1992-027A Palapa B4 (Indonesia) 117.8E 22931 1993-078B Thaicom 1 (Thailand) 120.0E .3E# BSS/FSS (Ku) FSS (C) FSS (C/Ku) 20217 1989-070A GMS 4/Himawari 4 (Japan) MET (P/L/S) 120.1E/i 23108 1994-030A Gorizont 30/Rimsat 2 (CIS) 122.2E# FSS (C/Ku) 24798 1997-021A Zhongxing 8/DFH3-2 (PRC) 21132 1991-014A Raduga 27 (CIS) 23649 1995-043A JCSAT 3 (Japan) 23651 1995-044A N-Star 1 (Japan) FSS (C) FSS-Gov/Mil (X/C) 124.9E 127.5E/i 127.9E FSS/BSS (C/Ku) FSS (S/C/Ku/K) 131.8E 23943 1996-039A Apstar 1A (PRC BSS (C) FSS (S/C/Ku/K) 134.0E 23781 1996-039A Apstal 1A (FRC) 23781 1996-007A N-Star 2 (Japan) 23185 1994-043A Apstar 1 (PRC) 23522 1995-011B GMS 5/Himawari 5 (Japan) 25067 1997-075A JCSAT 5 (Japan) 135.9E BSS (C) MET (P/L/S) 138 OF 138.2F# FSS (Ku) FSS (C/Ku) Statsionar 7 139.3E/d 20953 1990-102A Gorizont 22 (CIS 139.8E/i FSS (C) FSS (Ku/K) FSS (C/Ku) Statsionar 16 17706 1987-029A Agila 1/Palapa B2P (Philippines) 140.5E#/d 24880 1997-036A Superbird C (Japan) 20923 1990-094A Gorizont 21 (CIS) 143.9E

144 8F/i

145.4E/i

FSS-Mil Early Warning POR

(S/X)

## By Larry Van Horn

FSS (C/Ku) Statsionar 12

**TYPE SATELLITE** 

LONG

(OEG)

39.6E#

20066 1989-046A USA 39/DSP F14 (US)

## Geostationary Satellite Locator Guide

ST

OBJ INT-DESIG/COMMOM NAME		TYPE SATELLITE	OBJ INT-DESIG/COMMOM NAME		TYPE SATELLITE
NO.	(DEG)	FOR Mil Faste Wassing DOD	NO.	(DEG)	Experimental Milesmeet (D)
24737 1997-008A USA 130/DSP F18 (US)	165.0E 145.8E	FSS-Mil Early Warning POR (S/X)	08746 1976-023A LES 8 (US) 23741 1995-069A Galaxy 3R (US)	95.4W/i 94.9W	Experimental Milcomsat (P/ Ka) FSS (C/Ku)
24901 1997-042A Agila 2/Mabuhay 1 (Philippines) 24653 1996-063B Measat 2 (Malaysia) 24732 1997-007A JCSAT 4 (Japan)	145.8E 147.9E 150.0E	ÈSS (C/Ku) FSS (C/Ku) FSS (Ku)	16650 1986-026B SBTS A2 (Brazil) 22205 1992-072A Galaxy 7 (US)	91.9W# 91.0W	FSS (C) FSS (C/Ku)
23779 1996-006A Palapa C1 (Indonesia)	150.4E	FSS (C/Ku) FSS (Ku)	23670 1995-049A Telstar 402R (US) 24936 1997-050A GE 3 (US)	88.9W 87.2W	FSS (C/Ku) FSS (C/Ku)
18350 1987-078A Optus A3/Aussat K3 (Australia) 20402 1990-001B JCSAT 2 (Japan)	154.0E 155.9E	FSS (Ku)	24530 1557-050A GE 3 (05) 24713 1997-002A GE 2 (US) 18951 1988-018A Spacenet 3R (US)	84.8W 82.9W	FSS (C/Ku) FSS (L/C/Ku)
23227 1994-055A Optus B3 (Australia) 12994 1981-119A Intelsat 503 (ITSO)	156.8E/i/d	BSS/MSS (L/Ku) Intl FSS APR (C/Ku)	16276 1985-109D Satcom K2 (US) 25086 1997-078A Galaxy 8i (US)	80.9W# 79.1W/d	FSS (Ku) BSS (Ku)
22253 1992-084A Superbird A (Japan) 22087 1992-054A Optus B1 (Australia)	157.9E 159.9E	FSS (Ku/K) BSS/MSS (L/Ku)	15561 1985-015B SBTS 1 (Brazil)	79.0W/i	FSS (C) FSS (Ku)
22907 1993-072A Gorizont 29/Rimsat 1 (CIS) 21893 1992-010A Superbird B (Japan)	160.8E# 162.0E	FSS (C/Ku) FSS (Ku/K)	15235 1984-093B SBS 4 (ÚS) 12309 1981-018A Comstar D4 (US)	76.9W/i 75.8W/i	FSS (C)
16275 1985-109C Optus A2/Aussat 2 (Australia) 23175 1994-040A PanAmSat 2/PAS 2 (US)	163.9E/i 169.0E	FSS (Ku) Intl FSS POR (C/Ku)	23051 1994-022A GOES 8 (US) 20873 1990-091B Galaxy 6 (US)	75.2W# 73.8W	MET (P/L/S) FSS (C)
12046 1980-087A OPS 6394/FitSatCom F4 (US) 24846 1997-031A Intelsat 802 (ITSO)	171.5E/i 174.1E	FSS-Milcomsat POR (P/S/X) Intl FSS POR (C/Ku)	20872 1990-091A SBS 6 (US) 24714 1997-002B Nahuel 1A (Argentina)	73.7W 71.7W	FSS (Ku) FSS (Ku) FSS (C/X)
22719 1993-046A USA 93/DSCS 3B9 (US)	175.0E/i	FSS-Milcomsat WPAC (P/S/ X)	23199 1994-049A Brazilsat B1 (Brazil) 25152 1998-006A Brasilsat B3 (Brazil)	70.0W 65.0W	FSS (C/X)
23124 1994-034A Intelsat 702 (ITSO) 24674 1996-070A Inmarsat 3F3 (INMA)	177.0E 177.9E#	Intl FSS POR (C/Ku) Intl MSS POR (L/C)	23536 1995-016A Brasilsat B2 (Brazil) 25004 1997-059A Echostar 3 (US)	65.1W 61.4W	FSS (C/X) BSS (Ku)
20918 1990-093A Inmarsat 2F1 (INMA) 16117 1985-092C USA 12/DSCS 3B5 (US)	178.9E# 180.0E/i	Intl MSS POR (L/C) FSS-Milcomsat WPAC (P/S/	24916 1997-046A PanAmSat 5/PAS 5 (US) 16101 1985-087A Intelsat 512 (ITSO)	58.0W 55.5W/i	BSS (C/Ku) Inti FSS AOR (C/Ku)
22871 1993-066A Intelsat 701 (ITSO)	180.0E	X) Intl FSS POR (C/Ku)	21149 1991-018A Inmarsat 2F2 (INMA) 24819 1997-027A Inmarsat 3F4 (INMA)	54.8W/i 54.5W	Inti MSS AOR-W (L/C) Inti MSS AOR-W (L/C)
23467 1995-003A USA 108/UFO 4 (US) 19121 1988-040A Intelsat 513 (ITSO)	177.6W/i 177.0W#	FSS-Milcomsat POR (P/S/K) Intl FSS POR (C/Ku)	23571 1995-023A Intelsat 706 (ITSO) 23628 1995-038A USA 113/DSCS 3B4 (US)	53.0W 52.5W/i	Intl FSS AOR (C/Ku) FSS-Milcomsat WLANT (P/
21639 1991-054B TDRS F5 (US) 23613 1995-035B TDRS F7 (US)	174.3W 171.3W#	Intl FSS-Gov (C/S/Ku) FSS-Gov (C/S/Ku)	23915 1996-035A Intelsat 709 (ITSO)	49.9W	S/X) Inti FSS AOR (C/Ku)
20499 1990-016A Raduga 25 (CIS) 21392 1991-037A Aurora II/Satcom C5 (US)	170.0W/i 138.8W	FSS-Gov/Mil (X/C) FSS (C) FSS (C)	13969 1983-026B TDRS 1 (US) 22314 1993-003B TDRS F6 (US)	49.4W/i 46.9W	FSS-Gov (S/C/Ku) Intl FSS-Gov (S/C/Ku)
20945 1990-100A Satcom C1 (US) 23581 1995-025A GOES 9 (US)	137.3W 135.0W	MET (P/L/S)	19217 1988-051C PanAmSat 1/PAS 1 (US) 24891 1997-040A PanAmSat 6/PAS 6 (US) 23764 1996-002A PanAmSat 3R/PAS 3R (US)	44.8W 43.4W	FSS AOR (C/Ku) FSS AOR (C/Ku)
21873 1992-006A USA 78/DSCS 3B14 (US)	135.0W/i	FSS-Milcomsat EPAC (P/S/ X)	16116 1985-092B USA 11/DSCS 3B7 (US)	43.1W 42.5W/i 40.9W#	BSS (Ku) FSS-Milcomsat ATL (P/S/X)
22096 1992-057A Satcom C4 (US) 23016 1994-013A Galaxy 1R (US)	134.9W 132.9W	FŚS (C) FSS (C)	19883 1989-021B TDRS F4 (US) 12089 1980-098A Intelsat 502 (ITSO)	40.5W/i 37.5W	FSS-Gov (C/S/Ku) Intl FSS AOR (C/Ku)
22117 1992-060B Satcom C3 (US) 13637 1982-106B DSCS 3A1 (US)	130.9W 129.9W/i	FSS (C) FSS-Milcomsat EPAC (P/S/	23413 1994-079A Orion 1 (US) 21765 1991-075A Intelsat 601 (ITSO)	34.5W 34.0W/i	Intl FSS (Ku) Intl FSS AOR (C/Ku)
21906 1992-013A Galaxy 5 (US)	125.0W	X) FSS (C)	20401 1990-001A Skynet 4A (UK) 14077 1983-047A Intelsat 506 (ITSO) 20116 1992 060A Hispacet 1A (Secie)	31.4/i 30.1W	FSS-Milcomsat (P/S/X/Ka) Intl FSS/MSS AOR (L/C/Ku) BSS/FSS (S/Ku)
23877 1996-033A Galaxy 9 (US) 19484 1988-081B SBS 5 (US)	122.9W 122.8W 120.0W	FSS (C) FSS (Ku)	22116 1992-060A Hispasat 1A (Spain) 22723 1993-048A Hispasat 1B (Spain) 21652 1991-055A Intelect 605 (JTSO)	30.1W 27.5W	BSS/FSS (S/Ku) Intl FSS AOR (C/Ku)
22988 1994-009A USA 99/Milstar 1 (US) 15826 1985-048D Telestar 303/3D (US) 22754 1995 073A Feb Star 1 (US)	119.9W/i 118.8W	FSS-Milćomsat (P/S/K) FSS (C) BSS (Ku)	21653 1991-055A Intelsat 605 (ITSO) 15386 1984-114B Marecs B2 20523 1990-021A Intelsat 603 (ITSO)	26.1W/i 24.5W	MSS AOR (L) Int! FSS AOR (C/Ku)
23754 1995-073A EchoStar 1 (US) 24313 1996-055A Echostar 2 (US) 24748 1997-011A Tempo 2 (US)	118.5W 118.4W	BSS (Ku) BSS (Ku)	19772 1989-006A Intelsat 515 (ITSO) 23967 1996-042A USA 127/UFO 7 (US)	23.7W#/d 23.7W/i	Intl FSS AOR (C/Ku) FSS-Milcomsat AOR (P/S/K)
16274 1985-109B Morelos 2 (Mexico) 23313 1994-065A Solidardad 2 (Mexico)	116.7W 113.0W	FSS (C/Ku) FSSMSS (L/C/Ku)	20253 1989-077A USA 46/FitSatCom F8 (US)	22.8W/i	FSS-Milcomsat AOR (P/S/X/ K)
21726 1991-067A Anik E1 (Canada)	111.0W 109.1W	FSS (C/Ku) FSS/MSS (L/C/Ku)	21989 1992-032A Intelsat K (ITSO) 24957 1997-053A Intelsat 803 (ITSO)	21.5W 21.4W	Intl FSS AOR (Ku) Intl FSS AOR (C/Ku)
22911 1993-073A Solidaridad 1 (Mexico) 21222 1991-026A Anik E2 (Canada)	107.2W 106.4W	FSS (C/Ku)	15391 1984-115A NATO 3D (NATO) 23528 1995-013A Intelsat 705 (ITSO)	18.3W/i 17.9W	FSS-Milcomsat (P/S/X) Intl FSS AOR (C/Ku)
23846 1996-022A MSAT M1 (Canada) 24786 1997-019A GOES 10 (US)	105.8W	MSS (L/X) MET (P/L/S) In-orbit spare	21047 1991-001A NATO 4A (NATO) 21940 1992-021B Inmarsat 2F4 (INMA)	17.7W/i 16.9W/i	FSS-Milcomsat (P/S/X) Intl MSS AOR-E (L/C)
03029 1967-111A ATS 3 (US)	105.4W/i	Experimental communica- tions (VHF/C)	23426 1994-082A Luch 1 (CIS) 24307 1996-053A Inmarsat 3F2 (INMA)	15.9W# 15.4W#	FSS-Gov CSDRN (Ku) Intl MSS AOR-E (L/C)
08747 1976-023B LES 9 (US)	105.2W/i 104.9W#	Experimental Milcomsat (P/ Ka) FSS (Ku)	23132 1994-035A USA 104/UFO 3 (US) 23319 1994-067A Express 1 (CIS)	14.4W/i 14.0W	FSS-Milcomsat AOR (P/S) Intl FSS (C/Ku) Statsionar 4
15677 1985-035A Gstar 1 (US) 20946 1990-100B Gstar 4 (US) 19482 1989-081A Gstar 3 (US)	104.9W 104.6W/i	FSS (Ku) FSS/MSS (L/Ku)	23267 1994-060A Cosmos 2291 (CIS) 22009 1992-037A USA 82/DSCS 3B12 (US)	13.4W# 12.0W	FSS-Data Relay (C) FSS-Milcomsat ELANT (P/S/
19483 1988-081A Gstar 3 (US) 23696 1995-057A USA 114/UFO 6 (US)	104.5W/i	FSS-Milcomsat CONUS (P/ S/K)	22041 1992-043A Gorizont 26 (CIS)	11.4W/i	X) FSS (C/Ku) Statsionar 11
24315 1996-054A GE 1 (US) 23435 1994-084A USA 107/DSP F17 (US)	103.0W 103.2W#	FSS (C/Ku) FSS-Mil Early Warning AOR-	24932 1997-0498 Meteosat 7/MOP 4 (ESA) 21140 1991-0158 Meteosat 5/MOP 2 (ESA)	10.2W# 9.2W#/d	MET (P/L/S) In-orbit spare MET (P/L/S) Relocating to
22930 1993-078A DBS 1 (US)	103.2W#	W (S/X) BSS (Ku)	21805 1991-080B USA 75/DSP F16 (US)	8.9W#	65E FSS-Mil Early Warning AOR-
21227 1991-028A Spacenet 4 (US) 23553 1995-019A AMSC 1 (US)	101.0W 100.9W	FSS (C/Ku) MSS (L/X)	21813 1991-084A Telecom 2A (France)	8.0W	E (S/X) FSS-Gov/Mil (S/C/X/Ku)
23598 1995-029A DBS 3 (US) 23192 1994-047A DBS 2 (US)	100.8W 100.7W	BSS (Ku) BSS (Ku)	21939 1992-021A Telecom 2B (France) 24209 1996-044B Telecom 2D (France)	5.0W 5.0W	FSS-Gov/Mil (S/C/X/Ku) FSS-Gov/Mil (S/C/X/Ku)
22796 1993-058B ACTS (US)	99.9W	Experimental communica- tions (S/C/K)	23865 1996-0308 Amos 1 (Israel) 20776 1990-079A Skynet 4C (UK)	3.9W 1.1W#	FSS (Ku) FSS-Milcomsat (P/S/X/Ka)
17181 1986-096A USA 20/FltSatCom F7 (US)	<mark>99</mark> .1W/i	FSS-Milcomsat CONUS (P/ S/X/K)	23816 1996-015A Intelsat 707 (ITSO) 24808 1997-025A Thor 2A	1.0W 0.6W	Intl FSS AOR (C/Ku) BSS (Ku)
22694 1993-039A Galaxy 4 (US) 17561 1987-022A GOES 7 (US)	98.9W 98.3W/i	FSS (C/Ku) MET (P/L/S)	20762 1990-074A Thor 1/Marcopolo 2/BSB R2 20168 1989-062A TV Sat 2 (Germany)	0.6W 0.5W	BSS (Ku) BSS (Ku)
24812 1997-026A Telstar 5 (US)	97.0W	FSS (C/Ku)			

## Satellite Launch Schedules

All launch dates presented here are unofficial target dates and are subject to frequent changes. In other words, don't plan your vacation around a launch date seen here.

## Chinese Expendable Launch Vehicles

Launch	Launch	Launch				
Date	Vehicle	Site	Payload			
April 1998	Long March 2C	Taiyuan	Iridium (2 satellites)			
April 1998	Long March 3B	Xichang	Chinastar-1			
May 1998	Long March 3B	Xichang	Sinosat-1			
Chinastar 1	<b>Downlink Frequency Assig</b>	Downlink Frequency Assignments				
C-band	18 transponders/3.7-4.2 GH	18 transponders/3.7-4.2 GHz at 87.5° East				
C-band TLM	3700.5 and 4199.5 MHz					
Ku-band	20 transponders/12.25-12.3	75 GHz at 87.5° Eas	t			
Ku-band TLM	12250.5 and 12759.5 MHz					
	Satellite also known as Zho	ngwei 1				
Iridium	<b>Downlink Frequency Assig</b>	nments				
L-band	1616-1626.500 MHz (FDM/	VTDMA)				
Ka-band	19.4-19.6 GHz (satellite to g	ateway/earth termin	iais)			

	23.18-23.38 GHz (inter-satellite links) 29.1-29.3 GHz (gateway/earth terminals to satellites)
Sinosat 1	Downlink Frequency Assignments
C-band	24 transponders/3.635-4.200 GHz at 110.5° East
Ku-band	14 transponders/12.25-12.75 GHz at 110.5° East

#### European Expendable Launch Vehicles

Launch	Launch	<u>Launch</u>	Payload		
Date	Vehicle	<u>Site</u>	Insat 2E/		
April 1998	Ariane 44L (V108)	Guiana	Nilesat 1		
<u>Ariane 4</u> S-band	Downlink Frequency_Assign 2203.0, 2206.0 and 2218.0				
<u>Insat 2E</u>	Downlink Frequency Assignments				
C-band	17 transponders in the C-band and extended C-band				
Nilesat 1	Downlink Frequency Assign	<u>iments</u>			

Ku-band 12 transponders/11.7-12.1 GHz

## Russian Expendable Launch Vehicles

Launch Vehicle	Launch Site	Pavload	Ast
Proton	Baikonur	Iridium Mission 8 (7 satellites)	ST
Proton	Baikonur	Echostar-4	UH
Zenit 2	Plesetsk	Resurs O2-N1, Fasat- Bravo, TMSat 1, TechSat 1B, Safir 2, and LLMS	UH S-b C-b
Proton	Baikonur	Astra 2A	Mir
Soyuz	Baikonur	Progress M-40 (238)	VHI VHI
	Vehicle Proton Proton Zenit 2 Proton	Vehicle ProtonSite BaikonurProton Zenit 2Baikonur PlesetskProtonBaikonur Baikonur	VehicleSitePayloadProtonBaikonurIridium Mission 8 (7 satellites)ProtonBaikonurEchostar-4Zenit 2PlesetskResurs 02-N1, Fasat- Bravo, TMSat 1, TechSat 1B, Safir 2, and LLMSProtonBaikonurAstra 2A

## By Keith Stein

1		
	Astra 2A	Downlink Frequency Assignment
	Ku-band	28 transponder/11.7-12.5 GHz at 28.2° East
1	Echostar-4 Ku-Band	Downlink Frequency Assignments 16 transponders at 240 watts each/12.2-12.7 GHz at 119° West
	Ru-Dallu	To transponders at 240 watts each/12.2-12.7 GHz at 119" West
	Fasat-Bravo	Downlink Frequency Assignment
	UHF band	400-401 MHz
	Iridium	Downlink Frequency Assignments
	L-band	1616-1626.500 MHz (FDMA/TDMA)
	Ka-band	19.4-19.6 GHz (satellite to gateway/earth terminals)
ļ		23.18-23.38 GHz (inter-satellite links)
Ì		29.1-29.3 GHz (gateway/earth terminals to satellites)
l		
	Progress	Downlink Frequency Assignments
	VHF band	166.0 MHz
	Proton	Downlink Frequency Assignments
ł	VHF band	132.400, 136.750 and 192.000 MHz
1	UHF band	232.0 and 240.0 MHz
	L-band	915-930.0 MHz
	S-band	2800-2810.0 MHz
	Safir-2	Downlink Frequency Appingments
	UHF band	Downlink Frequency Assignments 400-401 MHz
	or a band	400-401 10112
	Techsat-1B	Downlink Frequency Assignment
	Ku-band	11-12.2 GHz (remote sensing camera)
	TMO at 1	Helick/Device Francisco A. J. Status
	TMSat-1 VHF uplink	Uplink/Downlink Frequency Assignments
	UHF downlink	145.925 and 145.975 MHz (9600 baud FSK)
I	OHEROWHINK	436.925 MHz (38.4k baud FSK)

#### Space Transportation System (STS-NASA)

Space Shuttles are launched from the Kennedy Space Center, Florida.

Mission <u>Number</u>	Launch Date/ Orbiter	Inclination <u>Altitude</u>	Mission Duration	Mission/Cargo <u>Bay/Payloads</u>
STS-90	April 1998 Columbia*	39.0/150	16 days	Neurolab
STS-91	May 1998 Discovery**	51.6/190	10 days	S/MM-9***

\*STS-90 Crew Assignment: CDR: Richard A Searfoss, PLT: Scott D Altman, MS: Kathryn Hire, MS: Richard M Linnehan, MS: Dafydd R Williams (Canada), PS: Jay C Buckey, PS: James A Pawelczyk.

\*\*STS-91 Crew Assignment: CDR: Charles Precourt, PLT: Dominic Pudwill Gorie, MS: Wendy Lawrence, MS: Franklin Chang-Diaz, MS: Janet Kavandi, MS: Andrew Thomas (D).

\*\*S/MM-9 Crew Assignment: CDR: Talgat Musabayev, FE: Nikolai Budarin, U.S. Istronaut: Andrew Thomas (D).

	STS	Downlink Frequency Assignments
	UHF Voice	243.0, 259.7, 279.0 and 296.8 MHz (All AM mode)
	UHF Boosters	240.0 and 242.0 MHz (recovery beacons)
	S-band TLM	2217.5, 2250.0 and 2287.5 MHz.
nd	C-band TRK	5400-5900.000 MHz
	Mir	Downlink Frequency Assignments
	VHF Voice	143.625 MHz (Daily Operations)
	VHF Voice	145.985 MHz (Amateur Radio)
	UHF Voice	437.925, 437.950 and 437.975 MHz (Amateur Radio)

## Satellite Launch Schedules

## By Keith Stein

#### United States Expendable Launch Vehicles

				A/C	Air
Launch		aunch		Astra-2A	Ge
Date		Site	Payload		(SE
April 1998		/AFB NFF	Ikonos-1 Orboomm-2 (8	C-band	370
April 1998	Pegasus XL V	WPP	Orbcomm-2 (8 satellites)	CCAS	Ca
April 1998	Delta II	/AFB	Iridium Mission 9	CDR	Co
April 1000	bollati		(5 satellites)	Chinastar-1	Ge
April 1998	Delta II C	CCAS	Globalstar-2 (4	DoD	Co
			satellites)	Echostar-4	De A d
May 1998	Pegasus XL V	WFF	Orbcomm-3 (8	Lonostar 4	dis
May 1998	Titan IV C	CCAS	satellites) DoD Mission B-25/	Eutelsat W1	Eu
Way 1990	(Rall IV C		Milstar-3		Eut
May 1998	Atlas		CCAS	Fasat-Bravo	A 5
			Eutelsat W1		Gu
May 1998		/AFB	NOAA-K	GHz	Giç
May 1998		CCAS /AFB	Thor III Iridium Mission 10	Globalstar	Glo
May 1998	Dena H	AFD	(5 satellites)		ser
			(o outointoo)		an
Atlas	<b>Downlink Frequency Assignmen</b>	nts		Ikonos-1	Ear
S-band TLM	2202.5, 2206.5, 2210.5, 2211.0	and 2215.5 MHz		Insat-2E	Ge
C-band TRK	5765.0 MHz				Or
				Iridium	Th
Delta II	Downlink Frequency Assignmer				CO
S-band TLM	2244.500, 2241.500 and 2252.50				pro ow
C-band TRK	5765.000 MHz			K-band	10
Eutelsat W1	Downlink Frequency Assignmen	its		L-band	50
Ku-band	18 transponders/10.95-11.7 GHz			LLMS	A 4
	6 transponders/12.5-12.75 GHz				Bri
				Loralsat-1	Ge
Globalstar	<b>Downlink Frequency Assignmen</b>	nts			Lo
L-band	1610.0-1626.5 MHz			MHz Milstar	Me Do
C-band	6875.0-7075.0 MHz			WIIStal	in
Infall	Downlink Ernnunney Accimmon	ate			WO
Iridium L-band	Downlink Frequency Assignmen 1616-1626.500 MHz (FDMA/TDM			MS	Mi
Ka-band	19.4-19.6 GHz (satellite to gatew		(s)	Neurolab	ln\
The Darre	23.18-23.38 GHz (inter-satellite I		,		hu
	29.1-29.3 GHz (gateway/earth te	Nilesat-1	Co		
					sat
L-1011 A/C	Downlink Frequency Assignmen	nts		NOAA-K	Po Ati
L-band	1480.5 and 1727.5 MHz			Orbcomm	Or
S-band C-band	2250.5 MHz 4583.5 and 5765.0 MHz			010001111	po
C-Dallu	4565.5 and 5765.0 Minz				me
Milstar 3	Downlink Frequency Assignmen	nts		PLT	Pil
UHF band	Four AFSATCOM transponders	LAR		Progress	An
S-band	SGLS downlink for telemetry and	d tracking		Resurs 02	Ea
SHF	20 GHz downlink			Safir 2	Ru
EHF	60 GHz satellite crosslink			Jain 2	me
NOAA	Downlink From one Androme	ate		S-band	20
NOAA-K VHF-band	Downlink Frequency Assignmen 137.350, 137.500, 137.620 and	137 770 MHz		SGLS	Sp
L-band	1544.500, 1698.000, 1702.500 a		-17	Sinosat-1	Vo
S-band	2247.500 MHz		16-		Co
o bana				S/MM-9	La
Orbcomm-2/3	<b>Downlink Frequency Assignmen</b>	nts		TechSat	as: A :
VHF-band	137.000-138.000 MHz			Thor	Ge
UHF-band	400.100 MHz			110	by
				TLM	Te
Pegasus XL	Downlink Frequency Assignmen	its		TMSat 1	A
S-band TLM C-band TRK	2269.500 and 2288.500 MHz 5765.000 MHz			TRK	Tra
U-Dalid Thr	0100.000 MITZ			UHF	UI
Thor III	Downlink Frequency Assignment	nts		VAFB	Va
Ku-band	15 transponders at 40 watts each		at 0.8° West	VHF X-band	Ve 80
				XL	Ex
<u>Titan IV</u>	Downlink Frequency Assignment				LA
S-band	2217.5, 2255.5, 2272.5 and 228	7.5 MHz			

## List of Abbreviations and Acronyms

A/C	Aircraft
Astra-2A	Geostationary direct broadcast satellite for Societe Europeenne des Satellites
	(SES) of Betzdorf, Luxembourg.
C-band	3700 to 6500 MHz
CCAS CDR	Cape Canaveral Air Station, Florida Commander
Chinastar-1	Geostationary communications satellite owned by the China Orient Telecomm
	Company (China Orient). Prime Contractor is Lockheed Martin. Department of Defense (United States)
DoD Echostar-4	A direct-to-home TV geostationary satellite working through 45 cm
Lonostar 4	dishes.Satellite owned by Echostar and built by Lockheed Martin.
Eutelsat W1	European commercial geostationary telecommunications satellite owned by Eutelsat.
Fasat-Bravo	A 50-kg microsatellite built by Surrey Satellite Technology Ltd. (SSTL) of
	Guildford, Great Britain for the Chilean Air Forces (FACH).
GHz	Gigahertz
Globalstar	Globalstar is a low-earth-orbiting (LEO) satellite-based digital telecommunica-
	tions system that will offer wireless telephone and other telecommunications services worldwide beginning in late 1998 or early 1999. Owned by Globalstar
	and satellites built by Space Systems/Loral.
lkonos-1	Earth resources satellite owned by Space Imaging EOSAT.
Insat-2E	Geostationary communications satellite owned by the Indian Space Research
	Organization (ISRO)
Iridium	The Iridium system is a planned commercial communications network
	comprised of 66 low earth orbiting satellites. The system will use L-band to
	provide global communications services through portable handsets. Satellites
K-band	owned by Iridium and built by Lockheed Martin. 10.90 to 17.15 GHz
L-band	500 to 1549 MHz
LLMS	A 40-kg Little LEO Messaging System payload for SAIT-Systems SA of
	Brussels, Belgium.
Loralsat-1	Geostationary communications satellite built and owned by Space Systems/
	Loral.
MHz Milstar	Megahertz DoD military geostationary communications satellite. A telephone switchboard
MINISTAL	in space to route all military message traffic and conversations around the
	world. Built by Lockheed Martin for the U.S. Air Force.
MS	Mission Specialist
Neurolab	Investigates the effects of weightlessness on neurological processes using both
	human and animal specimens.
Nilesat-1	Communications satellite owned by the Egyptian Radion and TV Union. The
NOAA-K	satellite was built by Matra Marconi (Eurostar bus). Polar orbiting U.S. weather satellite operated by the National Oceanic and
NUAA-K	Atmospheric Administration (NOAA).
Orbcomm	Orbcomm will provide low-cost alpha numeric data communications and
	position determination for emergency assistance, data acquisition and
	messaging services using pocket portable and mobile subscriber terminals.
PLT	Pilot
Progress Resurs 02	An unmanned cargo ship for crew aboard Mir space station. Earth imaging satellite built by VNII Elektromekhaniki (VNIIEM) of Moscow,
nesuis 02	Russia for NPO Planeta of Dogoprudni, Russia.
Safir 2	A 60-kg satellite provided by OHB-Systems GmbH of Bremen, Germany for
	messaging satellite for its subsidiary OHB Teledata.
S-band	2000 to 2300 MHz
SGLS	Space Ground Link Subsystem
Sinosat-1	Voice and data geostationary communications satellite owned by SinoSatellite Corporations in Beijing, China and built by Aerospatiale.
S/MM-9	Last shuttle mission to the Russian Space Station Mir to support design and
O/Terrier J	assembly of the International Space Station (ISS).
TechSat	A 52-kg satellite built by Technion University in Haifa, Israel.
Thor	Geostationary communications datellite owned by Telenor in Norway and built
	by Hughes.
TLM	Telemetry
TMSat 1	A 50-kg microsatellite for Thai MicroSatellite Co (TMSat) of Thailand. Tracking
TRK	Ultra High Frequency (300 MHz to 3 GHz)
VAFB	Vandenberg Air Force Base, Calif.
VHF	Very High Frequency (30 to 300 MHz)
X-band	8000 to 10999 MHz
XL	Extra Large



By Phillip Clark, Molniya Space Consultancy

## How to Use the Satellite Launch Report

The Satellite Launch Report is a complete list of satellite launches which took place during January 1998. The format of the listing is as follows:

First line: launch date and time (UTC), international designation of the satellite, satellite name and satellite mass.

Second line: date and time (in decimals of a day, UTC) of the orbital determination, orbital inclination, period, perigee and apogee. In some cases where a satellite has manoeuvred, more than one set of orbital data will be listed.

This data is followed by a brief description of the satellite's planned mission, the launch vehicle, launch site, etc. '\*' next to satellite's mass indicates that the mass has been estimated, and that no official information has been published.

The Satellite Times Satellite Launch Report is extracted from more detailed monthly listings, *Worldwide Satellite Launches*, compiled by Phillip S. Clark and published by Molniya Space Consultancy, 25 Redfern Avenue, Whitton, Middx TW4 5NA United Kingdom.

Launch Date/Time Int Des		Period	Satellite	Mass
Epoch Incl			Perigee	Apogee
1998 Jan 7/0228 Trans-lunar orbit th	1998-001A en selenocentric	orbit	Lunar Prospector	233 kg

Lunar Prospector is a lunar orbiter (the third Discovery mission, the first two being NEAR and Mars Pathfinder), operated by NASA Ames: dry mass is 126 kg. Trans-lunar injection (TLI) took place Jan 7, 1998, at 0323 UTC, leaving the Orbit Adjust Motor (OAM) in a low Earth orbit. Lunar Prospector performed lunar orbit injection (LOI) Jan 11, 1998. starting at 1145 UTC, with further maneuvers on Jan 12 and 13 and a series of trim manoeuvres on Jan 15 to reach a 90.0 deg, 118 minutes, 99-100 km selenocentric orbit. Spacecraft is expected to spend a year performing a global chemical survey of the lunar surface, as well investigating the lunar magnetic and gravitational fields. The spacecraft also carried a Celestis capsule containing some of the remains of the space geologist Eugene Shoemaker. Maiden flight of the Athena-2 launch vehicle (previously the vehicle was known as the Lockheedlater Lockheed Martin-Launch Vehicle), launched from Cape Canaveral: all three stages of the Athena-2 proper were sub-orbital, with an OAM entering low Earth orbit.

1998 Jan 10/0032	1998-002A	Skynet 4D	1,493 kg
1998 Jan 21.32	4.19 deg	1,426.82 min 35,559 km	35,651 km

Skynet 4D is a communications satellite launched for the United Kingdom Ministry of Defense: mass quoted is at launch, on-station it is ~850 kg at the beginning of operations. Satellite to be located over 6 deg E. Launched from Cape Canaveral using a Delta-2 (7925) vehicle.

Launch Date/Time	Int Des	Sa	atellite	Mass
Epoch	Incl	Period	Perigee	Apogee
1998 Jan 22/1256 Failed to reach orbit		01	feq 4	250 kg?

Fifth Ofeq (Horizon) satellite to be launched, third to reach orbit. No details of the satellite, but it is possibly similar to Ofeq 3 (1995-018A). Satellite was probably planned to perform a photoreconnaissance and/or ELINT mission. Details of the failure have not been confirmed, but glimpses of the Shavit launch footage suggest that either the first stage burn failed at altitude or that the second stage burn did not achieve full thrust. No details of the planned orbit, but it might have been similar to that attained by Ofeq 3. Launched from Palmachim.

1998 Jan 23/0248	1998-003A	Endea	vour (STS-89)	114,130 kg
1998 Jan 23.14	51.67 deg	90.54 min	296 km	306 km
1998 Jan 24.91	51.66 deg	92.20 min	378 km	387 km
1998 Jan 29.98	51.66 deg	91.96 min	359 km	383 km

Eighth Shuttle-Mir Mission (SMM-8) and the first and only visit of Endeavour to the Mir Complex. Crew comprises seven astronauts: T W Wilcutt (commander), J F Edwards Jr (pilot), J F Reilly (mission specialist, MS-1 and EVA astronaut EV-1), M P Anderson (MS-2, EV-2), BJ Dunbar (payload commander, MS-3), SS Sharipov (Russian cosmonaut, MS-4) and A S W Thomas (MS-5): Thomas took over from Wolf (launched aboard Atlantis/STS-86) as the resident NASA astronaut on Mir, with Wolf returning aboard Endeavour as MS-6: Thomas scheduled to return aboard STS-91 mission in June 1998. Mass quoted is that projected at the time of landing. Payload bay carries Orbiter Docking System (mass 1,822 kg) and Spacehab Double Module (mass 5,859 kg). After launch from KSC, orbiter docked with the docking module attached to Kristall Jan 24 at 2014 UTC and undocked Jan 29 at 1657 UTC: landed at KSC at 2235 UTC two days later.

1998 Jan 28/1633	1998-004A	Soyl	7150 kg?	
1998 Jan 29.74	51.58 deg	88.59 min	188 km	222 km
1998 Jan 31.93	51.66 deg	92.19 min	379 km	385 km

Three-manned spacecraft carrying TA Musabayev (commander), N M Budarin (flight engineer) and L Eyharts (French spationaut, conducting the Pegasus mission). Spacecraft docked with the -X (rear) Kvant 1 port of the Mir Complex Jan 31 at 1754 UTC. Musabayev and Budarin should remain on board the Mir Complex until August 1998, while Eyharts will return to Earth with Solovyov and Vinogradov aboard Soyuz TM-26 Feb 18, 1998. Launched from Baikonur using a Soyuz-U vehicle.

1998 Jan 29/1837	1998-005A	USA 1	37 (Capricorn)	2,500 kg?
1998 Jan 30	63? deg	720.7? min	1,000? km	39,500? km

# GR **Complete Buyer's Guide**

# THE MOST RESPECTED NAME IN RADIO!

Save this Guide for your future product needs. We carry a complete line of radio scanners, shortwave receivers, satellite communications equipment, monitoring software, antennas, books, accessories, AND TWO GREAT MAGAZINES. Don't see what you need? Call us!

April 1998

More Grove product information can be requested by phone, fax, ground mail, or e-mail. Please visit us on-line at www.grove.net/~grove

**NEW! FRS WALKIE-TALKIES!** 

Both of these tiny titans run full legal power (1/2 watt) in the new, license-free, 462/467 MHz Family Radio Service (FRS). Their outstanding 0.25 microvolt sensitivity provides reliable line-of site communications for up to two miles! Instantly select any of 14 separate channels--you can even scan them for activity--and even privacycode them from dozens of professional CTCSS squelch tones for interference-free communications! Top-panel jacks accept convenient lapel



## FR-465 Cherokee

Shirt-pocket size, offers "ring alert" for incoming calls, removable SMA-base rubber duckie, operates on five AAA alkaline or rechargeable cells (optional).

#### ACCESSORIES

AAA alkaline cells (5 required) \$.79 BAT 6 Leatherette carrying case \$19.95 CAS 4 \$9.95 PWR 13 Universal Plug-In Charger \$19.95 Mini Lapel Speaker/Microphone MIC 1

ORDER TR 1 only \$13995

ACCESS	ORIES	
BAT 1	AA Energizer Industrial	\$.79
BAT11	AA NiCd cells (4 required)	\$1.95
BAT13	AA NICd cells (4 required)	\$2 75
MIC 1	Mini Lapel Speaker/Microphone	\$19.95

speaker/mikes, and belt clips are included.

75-510 Midland

Hand-size powerhouse has large, backlit LCD

display for night viewing; four AA rechargeable

batteries and AC charger included at no extra

ORDER TR 2 only \$14995

Note: Both models may be networked with other brands and models.

cost.

A casual glance through this month's new buyer's guide will reveal a number of new products, books, and accessories to improve your radio requirements. We have tested several of the charming little Family Radio Service (FRS) walkie-talkies and have chosen two models from Cherokee and Midland that we feel are particularly outstanding. Quite frankly, we don't know how they can build this kind of performance and quality into such low-cost, two-way radios. And no license is required, either.

Our new Maxon weather alert receiver offers excellent reception on all channels, and includes a weather emergency notification alarm. For fringe listening, it even has an external antenna jack. It's very inexpensive, too--what a great combination!

We have finally located an extremely effective filter for those annoying digital pagers. These units from PAR Electronics are rugged

and effective against the VHF and UHF MHz paging signals. They were built for the two-way radio industry, but their extremely affordable price makes them ideally suited for scanner applications. But we don't want to take all the fun away; look through these pages and find some more of

these bargains yourself!

Bob & Judy Grove

New!

R-465

## WEATHER ALERT **MONITOR!**

Crystal controlled for superb stability, this tiny receiver allows you to select any of the seven nationwide NOAA National Weather Service channels for

immediate weather information. Listen to 24 hour voice weather broadcasts, or select flashing light or siren for severe weather alerts. Sits on your desk or nightstand, or mounts on a wall. For strong signal areas, use the adjustable antenna, and in fringe areas, plug in your outdoor antenna for reliable reception. Comes with AC adaptor, or may be operated from internal 9-volt battery (optional) during power outages.

ORDER RCV 25 only \$3995

UPS Second Day Air at Ground Rates on ALL PRODUCTS! Order Line and Product Support Info.: 1-800-438-8155

## SHORTWAVE RECEIVERS

# Improved Drake R8-B



- Selectable Sideband Synchronous Detection
- Increased scanning speed
- 1000 memory channels

The shortwave industry's most popular receiver has been upgraded to include selectable-sideband synchronous detection, increased scanning speed, and 1000 memory channels! The Drake R8B additionally offers excellent audio, frequency agility (100 kHz-30 MHz, expandable to 33-55 and 108-174 MHz with optional converter), friendly control panel, noise blanker, passband tuning, preamp/attenuator selection, universal power supply, dual clock timers, giant display, five filter bandwidths, six receiving modes, single-keypress mode and bandwidth selection, alpha-numeric display of station identification, overload immunity, tone control, tight frequency stability, R8232 computer control, and more! See complete specifications on page "E". Accessories: ACC 43, MAN 2, and SPK 2 beginning on page "M"; ANT 2, ANT 24, p. "D"; SPK 13, p. "K".

ORDER RCV 3 only \$115995

# Drake SW8



This combination desktop/portable world band receiver from R.L. Drake—with improved sensitivity, selectivity,

noise reduction—offers continuous coverage 500 kHz-30 MHz, 87-108 MHz FM broadcast (stereo at headphone jack), and 116-136 MHz aircraft as well! Standard and synchronous detection AM, upper and lower sideband on medium and shortwave, direct frequency entry keypad, 0.5 microvolt sensitivity, dual 6/4 kHz selectivity on AM, sharp 2.3 kHz selectivity on SSB. Upconversion eliminates images, while +10 dB intercept point suppresses intermod. Includes an amplified whip antenna on all frequencies. See complete specifications on page "E". Accessories: CAS 10, p. "M"; ANT 2, ANT 24, and TUN 4A, pp. "C" and "D"; SPK 13, p. "K".

ORDER RCV 19 only \$77995

# AR7030 PLUS

. . . . . . . . . . . . . . . . .



The new AR7030 "PLUS" offers superior performance. Its 105 dB dynamic range, +35 dBm third-order intermod rating, and razor-sharp selectivity guarantee signal overload immunity under conditions that would stagger other highend receivers, yet its 0.3 microvolt SSB sensitivity snags even the weakest signals. Improved intermod rejection is assured with new balanced mixer and enhanced attenuator, while high sensitivity is provided with tight tolerance (0.1%), low noise, synthesizer components. Choose selectivity from 2.2, 4.0, 5.3, or 9.5 kHz, and enter your favorite frequencies into 400 memory slots complete with alphanumeric tags and clock/timer.

Continuous 0-32 MHz frequency coverage, high-stability TCXO oscillator, all-mode reception, synchronous detection, superb audio quality, compact portability, 2.6 Hz tuning increments, interference-resistant shielding, passband tuning, noise compressor, dual VFOs, enhanced AGC, programmable attenuator, and numerous other features combine to make this one incredible, affordable receiver. See complete specifications on page "E". Accessories: ANT 2, ANT 24, p. "D"; SPK 13, p. "K".

ORDER RCV 17 only \$126995

60/**B** • GROVE BUYERS GUIDE

# **Bargain-Priced JRC NRD-345**

Known for their luxury, high-performance receivers, Japan Radio company (JRC) has released a high quality, double conversion receiver at a low, competitive price! The new NRD-345 offers wide frequency coverage (100 kHz-30 MHz), multimode reception (AM, synch. AM, SSB), sharp selectivity (2/4 kHz), high sensitivity (0.3 microvolts), wide dynamic range (100 dB), strong audio (1 watt),



dual VFOs, scannable memory (100 channels) with channel lockout, computer control (RS232C), dual clock timer (12/24 hour), precision tuning (5/100 Hz;, 1/10 kHz steps), and adjustable noise blanker. Additional features include selectable AGC timing, 20 dB attenuator, adjustable tone control, backlit S meter, large backlit LCD display, and dual-voltage (12 VDC / 120 VAC) power supply. See complete specifications on page "E". Accessorices: ANT 2, ANT 3, p. "D"; SPK 13, p. "K".

ORDER RCV 20 only \$79995

# The Popular SONY ICF-2010

. . . . . . . . . . . . . . . . . . .



This is a full-featured radio for the serious shortwave listener with a reputation of distinction among the "powerful portables." Synchronous detection allows interference-free reception on many stations difficult to hear on other radios. Narrow/wide selectivity switching; clock/timer allows up to 4 automatic on/off cycles per day for frequencies and times of your choice; 10-step LED signal strength meter, audio tone selection for speech or music; and 32 station direct-access keyboard

combine to make this Sony product a remarkable value for beginners or seasoned SWL's. Frequency range includes 150 kHz-30MHz, 76-108, and 116-136 MHz. Requires 3D/2AA cells. See

specificationson page "E". Accessories: BAT 1, BAT 2 beginning on page "M"; ANT 3, ANT 32, ANT 21 and TUN 4A, pp. "C" and "D"; SPK 13, p. "K". ORDER RCV 2 only \$34995

## Need something smaller?

This tiny Sony ICF-SW100 offers continuous 150 kHz-30 MHz and 76-108 MHz FM frequency ranges, Sony's famous synchronous detection, USB/LSB reception, 100 Hz tuning steps, 50 memory presets, 24 hour clock/timer, world time computer, station name display, and much, much more. See specifications on page "E". Accessories: BAT 1, SPK 11 beginning on page "M"; ANT 21 and TUN 4A, pp. "C" and "D"; SPK 13, p. "K".



ORDER RCV 24 \$35995

UPS Second Day Air at Ground Rates on ALL PRODUCTS! World Radio History

## SHORTWAVE RECEIVERS

## **NEWLY UPDATED SONY ICF-SW7600GS**



Now includes an LPI Shortwave Active Antenna and AC adaptor!

19" antenna folds to compact 7" to fit in carrying pouch. Included with RCV 11 and also available separately- see below.



This compact marvel has synchronous AM detection, SSB, and even FM stereo coverage! DX/local switch reduces "pumping" on strong SSB signals.

Continuous 150 kHz-29.995 MHz frequency coverage plus 87.6-108 MHz FM headphone stereo, pushbutton tuning, tone control, external antenna jack, clock timer with sleep function, tilt bracket, direct-entry keypad and 22 scannable memory channels keynote the high-tech features of this potent portable! See specifications on page "E". Requires 4 AA cell batteries. Accessories: ANT 2, ANT 3, p. "D"; TUN 4A, p. "C"; BAT 1, SPK 11, beginning on page "M".

ORDER RCV 11 only \$24995

COMPACT ACTIVE LOOP ANTENNA. Sony's AN-LP1 signal booster (shown above) is also available separately. Plugs into any shortwave portable with 1/8" antenna jack. Ideal for travelers, apartment dwellers. Includes 12' remote cable, carrying pouch; requires 2 AA cells.

ORDER ANT 26 only \$8995

# Sangean ATS909 Multiband Radio

This portable receiver sets a new standard with continuous coverage longwave, mediumwave, and shortwave reception plus FM (stereo with earphones), alphanumeric display for station identification, 306 channel memory, USB/LSB mode with 40 Hz step tuning, 29 memory banks with automatic search, world time for 42 cities, three independent timers, signal strength indicator, wide/narrow filter selection, RF gain, and tone control. See specifications on page "E". Accessories: ANT 3, ANT 21, ANT 32, and TUN 4A, pp. "C" and "D"; BAT 1 (4 required), SPK 11, beginning on page "M".

# Versatile Sangeans

Imagine-record your favorite programs automatically with the dual-zone clock timer on any frequency from 150 kHz through 30 MHz, 87.5-108 MHz FM as well! This impressive portable has SSB and CW reception, 45 memory channels, wide/ narrow filter selectivity, signal strength indicator, AC wall adaptor, and more! Requires 4 D cells. See specifications on page "E".

Receivers are the same, excluding the tape recorder specifications. Accessories: ANT 3, ANT 21, ANT 32, and TUN 4A, pp. "C" and "D"; BAT 2, SPK 11, beginning on page "M".

## **Other Grove Shortwave Receivers**

		Drake		
Drake SW2	RCV-18	Tabletop 100 kHz-30 MHz, AM, synch AM, USB/LSB 50 Hz tuning, 100 memory channels	\$489.95	BRK-12, ACC9, BRK-13, ANT-3, ANT-15, SPK-13, TUN-4A
		Grundig		
Yacht Boy 400	RCV-22	Portable, 160 kHz-30 MHz, 87.5-108 MHz, AM, FM, USB/LSB 5/1 kHz tuning 40 memory channels	\$199.95	ANT-3, ANT-21, ANT-32, BAT-1, PWR-8, SPK-11, TUN-4A
		Sangean		
Sangean ATS808A	RCV-13	Portable 150 kHz-30 MHz, 87.5-108 MHz, AM, FM, 5/1 kHz tuning AM, 54 memory channels	\$129.95	ANT-3, ANT-21, ANT-32, BAT-1 PWR-10, TUN-4A
		Sony		
Sony ICF-SW77	RCV-10	Portable 150 kHz-30 MHz, 76-108 MHz, AM sync AM, FM, USB/LSB 50 Hz/1 kHz tuning, 162 memory channels	\$469.95	ANT-3, ANT21, ANT32, BAT-1, BAT-2, SPK13, TUN-4A, WP-4

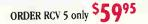
# GROVE **GE Superadio III** for AM/FM DXing

This receiver for AM/FM DXers features smooth vernier dial and tuned RF on both AM and FM, while a ceramic IF filter and 7 tuned IF circuits provide outstanding selectivity. The two-way



speaker system with separate bass, treble, and loudness controls assure solid, clean sound, and the drift-cancelling, automatic frequency control (AFC) circuit can be switched out for weak-signal hunting. The internal AM loop and FM whip antennas provide convenient portability, while external antenna jacks accomodate your longdistance antennas.

Powered by 120 VAC or six internal D cells (optional). Accessories: ANT 3, ANT 21, ANT 31, ANT 32, and TUN 4A, pp. "C" and "D"; SPK 13, p. "K"; BAT 2, p. "M" .



# **GROVE TUN-4A** MINITUNER PLUS



Here's a high performance, amplified. frequency-tunable antenna system for general coverage shortwave and medium wave monitoring. For indoor use, connect a short length of wire or the popular Grove ANT-6 Hidden Antenna. Connected to an outdoor antenna like the Grove ANT-2 Skywire or ANT-3 Mini Skywire, the TUN-4A MiniTuner Plus provides knockout signal strength and allows frequency preselection as well.

Continuous 400 kHz-30 MHz coverage, -20 to +20 dB gain/attenuation control, dual antenna switch, dual receiver output, amplified/ unamplified preselection, band switch, fine tuning, and built-in lightning protection. Full instructions included. Requires 12VDC power (sold separately). Accessories: ADP 6, ADP 11, ADP 27, ADPK 15, ANT 25, and PWR 19 beginning on page "M"; ANT 2, ANT 3, p. "D".

ORDER TUN 4A only \$9995

## GROVE BUYERS GUIDE . 60/C

ORDER RCV 8 only \$25995 ATS-818CS w/cassette recorder ORDER RCV 9 only \$71995

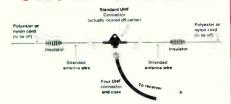


ATS-818 w/o cassette recorder ORDER RCV 7 only \$14995

Order Line and Product Support Info.: 1-800-438-8155

## SHORTWAVE ANTENNAS

# GROVI **GROVE SKYWIRE**



High performance and low cost. Comes fully assembled with Budwig center connector ready for your PL-259 (UHF male) equipped coaxial cable (50 or 75 ohm, see page j); includes two porcelain end insulators and complete instructions. Covers 500 kHz to 30 MHz.

HAMS! Ideal for transmitting when used with a transmatch. (1.8-30 MHz at up to 250 watts)

ORDER ANT 2 only \$3995

#### SPECIFICATIONS: Length: 66 feet

Feedpoint impedance: 50 or 75 ohm (nominal) Feedpoint location: 22 feet from end Elements: 18 AWG (16 x 30) bare stranded copper Connector housing: Heavy duty black phenolic

Limited Space? Try Grove's new Mini-Skywire Similar to above, but 40-foot dual-dipole. ORDER ANT 3 only \$2995

## **STONER-DYMEK**

If a large, outside dipole is out of the question,

Shortwave/

Longwave

Active

Antenna

choose the professional Dymek DA-100E, 50 kHz-30 MHz active receiving antenna! High sensitivity, low noise, wide dynamic range, step-selectable attenuator, staticdischarge-protected, weatherproof remote amplifier/whip assembly. Includes AC power supply, 50 feet RG-58/U coax, remote amplifier, 4' stainless-steel whip, receiver-

interconnect cable (RCA) for radios with screw terminals; for PL-259 or 1/8" miniplug connector, order ADPK 2 (see p. "m").

ORDER ANT 24 only \$17995 Select-A-Tenna



Apartment dwellers and mobile home owners, boost your 530-1700 kHz AM broadcast reception up to 30 dB with the famous Select-A-Tenna! Improves

adjacent channel rejection, reduces signal fading. Tuning knob selects your listening frequency.

No batteries, power, or connection required; the 11", high-Q loop antenna focuses its captive signals to your radio's internal ferrite loop. If your receiver requires an external antenna, a convenient 3.5 mm (1/8") jack and plug provided.

ORDER ANT 21 only \$5995

## KIWA Medium Wave Air-Core Loop Antenna

Are you looking for the ultimate indoor antenna for medium wave reception on your communications receiver? Then look no more-this unique 12-inch, circular air-core antenna provides improved weak signal reception of medium wave broadcast signals and its electronically balanced circuitry minimizes pickup of electrical interference. Some of the other high performance features of the Kiwa loop include:

- Full 530-1705 kHz MW frequency coverage
- May be precisely rotated and tilted for maximum signal pickup and nulling of . interfering stations.
- Equipped with local/DX pre-amp switch, variable output attenuator, and dual output amplifiers.
- May be powered by a low-noise AC supply, included, or by battery.
- Stands 17 inches (43 cm) high and weighs 16 pounds (7.25 kg).



ORDER ANT 31 only \$34995

## JPS Noise Canceller/Active Antenna **Enjoy Crystal Clear Sound!**



Imagine, just connect this simple device between your receiving antenna and shortwave receiver or transceiver, and null out locally-generated interference of virtually any kind! Computer hash, line noise, TV synch buzz-they all go away when the ANC-4 is adjusted to your receiver to receive 100 kHz-80 MHz!

Use the attachable whip (provided) or, even better, a second

external antenna to sample local noise. A simple adjustment from the front panel reduces or even eliminates virtually any electrical noise interference you are likely to encounter! The new ANC-4 can even be used as a frequency-selective active antenna/signal booster! Whip, random wire antenna, DC plug and full instructions provided. Requires 12 VDC @ 300 mA power. Accessory: PWR 13 on page "M".

ORDER ACC-21 only \$19495

## **Exciting New KIWA Pocket-Loop** Antenna



This highly efficient signal grabber is 12" across when deployed, yet collapses to a tiny pocket size for transport! Designed to receive and

amplify signals from 530 kHz through 20 MHz in four bands, no antenna jack on your portable radio is needed; it space-couples to your radio's existing whip and internal ferrite rod!

ORDER ANT 32 only \$ 1 995

**NEW! KIWA POCKET REGENERATION MODULE** adds up to 18 dB of frequencyselective gain to your Pocket Loop from 530 kHz to beyond 10 MHz! Order ACC01, only \$47.95.

# **H800 Skymatch**



## **Compact Active Antenna**

Imagine a two-foot antenna that performs like a 100 foot antenna; and what if that compact powerhouse could receive signals from 10 kHz through 50 MHz? That's VLF, medium wave, shortwave, and even VHF low band all rolled into one! Operates either from 120 VAC or optional 9 volt batteries for portable or emergency use.

Wide dynamic range resists strong-signaloverload problems, while high sensitivity enhances weak signals. Mounts inconspicuously on a porch, outside a window, on a roof, in a tree, or even in the radio room (not recommended because of electrical noise pickup).

Includes integrated active antenna, 50 feet of coax lead-in, control box, and AC adaptor. Equipped with RCA jack. May require adaptor ADP 32 or ADP 25, see p. "M".

ORDER ANT 15 only \$9995



# Grove's Shortwave Receiver Specification Guide

## Prices and specifications subject to change without notice

Receiver	AR 7030 "Plus"	Drake R8B	Drake SW2	Drake SW8	Grundig Yt. By. 400	JRC NRD-345	Sangean ATS-808	Sangean ATS-818CS	Sangean ATS-909	Sony ICF-SW77	Sony ICF-SW100	Sony ICF-SW2010	Sony ICF-SW7600GS
Grove Drder #	RCV 17	RCV 3	RCV 18	RCV 19	RCV 22	RCV 20	RCV 13	RCV 9	RCV 8	BCV 10	RCV 24	RCV 2	BCV 11
Grove Price	\$1269.95	\$1159 95	\$489 95	\$779 95	\$199 95	\$799.95	\$129.95	\$219.95	\$259.95	\$469.95	\$359.95	\$349.95	\$249.95
Frequency Range	0-32 MHz	100kHz-30MHz (35- 55/108-174MHz with optional converter)	100 Hz-30 MHz	100 kHz· 30 MHz, 87- 108.118-137MHz	160kHz-30MHz 87.5-108MHz	100 kHz-30 MHz	150kHz-30 MHz, 87.5-108 MHz	150kHz-30MHz 87.5-108MHz	150kHz-30MHz 87.5-108 MHz	150kHz-29.99MHz 87.5- 108 MHz	150kHz-30WHz 76-108 MHz		150kHz-29.995MHz, 87.6-108MHz
Keypad Entry?	Remote control (incl.)	Yes, plus tuning dial	Yes	Yes, plus tuning dial	Yes	Yes	Yes	Yes	Yes	Yes, plus tuning dial	Yes, plus tuning dial	Yes, plus tuning dial	Yes
Tuning Steps	2 665 Hz SSB. 20.62 Hz AM/FM	10/100Hz 1 kHz	50 Hz-5 kHz	50 kHz FM 100 Hz AM	1/5 kHz	5/100 Hz;1/10 kHz	50/100 kHz FM. 10/9/5/1 kHz AM	1kHz	40 Hz USB/LSB	50Hz/1kHz	100Hz/1/5kHz. 9/10kHz MW, 50kHz FM	100Hz/1kHz	1kHz
Display	Backlit LCD	Backlit LCD	Backlit LCD	Backlit LCD	Backlit LCD	Backlit LCD	LCD	Backlit LCD	Backlit LCD	Backlit LCD	Backlit LCD	Backlit LCD	Backlit LCD
Dimmer		Yes	Yes	0n/Off	0n/Off	No	No	Yes		On/off	On/Off	On/off	No
Receiving Modes	AM/synchronous AM/ USB/LSB/CW. data. NFM	AM. NFM. USB, LSB. CW. RTTY	AM. AM Synch. USB. LSB	AM. AM synch . WFM. LSB. USB	AM. LSB. FM. CW. USB	AM. AM synch. USB LSB	AM, FM	AM, LSB, WFM, USB	AM, FM broadcast, USB. LSB	AM, AM synch., LSB. WFM, USB	AM, AM synch . USB. LSB, CW, WFM	AM. USB. LSB. WFM synch det	AM, WFM, USB, LSB, synch det
Memory	400 channels	1000 channels	100 channels	70 channels	40 channels	100 channels	45 channels	45 presets	307 channels	162 channels	50 channels	32 channels	22 channels
Scan	Yes	Yes	No	Yes	Yes	Yes	Yes	Yes	Yes	Yes	Yes	Yes	Yes
Banks		10	No	7	No	No	No	No	29	20	10	No	No
Search		No	No	No	Yes	No	Yes	Yes	Yes	Yes	Yes	Yes	Yes
Delay		Yes	No	5 sec per step	Yes	No	Yes	Yes	Yes	Yes	Yes	Yes	No
Clock	Clock timer	Dual time zone	No	Dual mode	12/24 hr./sleep	12/24 hour clock/timer	24 hour UTC/local. alarm/timer	Dual time with record	3 separate timers with alarm	12/24 hr	24 hr.sleep	12/24 hr. alarm sleep	w timer and sleep
Audio Gutput (Typical)	2 W @ 8 ohms	2.5 W @ 4 ohms		2 W @ 4 ohms	700 mW	t Watt	440 mW @ 10 @ THO	800 mW		400 mW	250 mW	380 mW	
Record Audio Output	Yes	Yes	No	Yes	No	Yes	No	No	Yes	138 mV	245 mV	.775 mV @ 1000 ohms	Yes
Recorder Activator	Yes	No	No	No	No	No	No	Internal prog. cassette	No	Yes	No	No	No
Signal Strength Ind.	LCD Bargraph	Analog S-meter	Analog S-meter	Analog S-meter	LCD bargraph	LCD bargraph	No	Yes	LCD bargraph	LCD bargraph	No	LED bargraph	Single 'tune' LED
Computer Interface	RS232	RS232C	No	No	No	RS-232C	No	No	No	No	No	No	No
Conversion Scheme	Double up-conversion (45 MHz/455 kHz)	Double up-conversion	Double up-conversion (55 MHz/455 kHz	Double up-conversion	Double up-conversion	Double up-conversion	Double up-conversion	Double up-conversion	Double up-conversion	Double up-conversion	Double up-conversion	Double up-conversion	Double up-conversion
Sensitivity (typical)	0.5 uV	0.5 uV	0.5 uV	05 uV		0.3 uV							
Selectable Atten.	5 level	Yes	No	Yes	Yes	20 dB	Yes	RF gain control	RF gain control	Yes	Yes	Yes	Yes
IF Selectivity (-6/-60dB)	2.2/4/5.3/9.5 kHz	6/4/2.3/1.8 kHz; 500 Hz	6/12 kHz AM, 2.3/5 kHz SSB	(-6/-50 dB): AM Narrow 4/6 kHz SSB 2.3/4.5 kHz		4/10 kHz wide, 2/6 kHz narrow	Wide/narrow AM	Wide/narrow switch 6.5 kHz AM	Wide/narrow AM			Wide 9/18 kHz Narrow 4/18 kHz	
Passband Tuning	±4.2 kHz, all modes	+/-3 kHz	No	No	No	No	No	No	No	No	No	Na	No
Adjustable Notch Filter	No	500-5000 Hz, 40 dB	No	No	No	No	No	No	No		No	No	No
Antenna Connector	SO-239 and 600 ohm	Dual, switched SO 239	SO-239 and screw terminal	SO-239, Push terminals, Integral whip	1/8" mini whip	SO-239 and 600 ohm	1/8" miniplug	1/8" miniplug	1/8" miniplug	1/8' miniplug	1/8" miniplug	1/8" miniplug	1/8" miniplug
Dimensions (W"xH"xD")	9.5x3.5x9	13.5x5.25x13	11x4.5x7.5	11.5x5 25x13	7.75x4.62x1.75	10x4x9°D	7.5x5x1.5'D	11.25x7.37x2.75	8.5x5x1.5	10.87x6 87x1 87	4 3722 87293	11 37x6 25x2 16	7 27x4 72x1 25
Weight	4 lbs 13 oz.	13 lbs.	5 8 ibs	10 lbs.	1 lb. 5 oz	7 7 lbs.	1 lb. 5 oz.	3 lbs. 13 oz	1 lb. 12 oz.	3.25 lbs.	8 oz.	3.75 lbs.	1.25 lbs
Power Requirement(s)	120 VAC (supply included) or 15 VDC @ 1 A (12 VDC w/ less perf.)	100/120/200/2450VAC. 11.16VDC @ 2A	12 VDC/120 VAC	6-9VDC/6 cells	6AA cells/9VDC	12 VDC/120 VAC	6 VDC @ 300 mA or 6 AA cells	120VAC int cells 4D cells	4AA batteries or optional AC adaptor. 6 VDC	6VDC or 4C cells	120VAC or 2AA cells	120VAC or 3D/2AA cells	120VAC or 4AA cells
Warranty	One year	One year	One year	One year	One year	One year	One year	One year	One Year	One year	One year	One year	Dne year
Accessories Incl.	Manual, AC adaptor	Manual, AC adaptor	AC adaptor, wire antenna, manual	Tele. whip/AC adaptor. manual	Reel ant./case/ earphone/SW Guide/ 6AA batternes	AC acaptor, manual	Soft pouch/stereo earphones/external antenna adaptor	AC adapt./ ext_ant_adaptor/ SW Guide	AC adapt./ carrying pouch. earphones external antenna connection	Stereo earphones AC adapt/tele, ant SW Guide	Stereo earphones/AC adapt.itele. ant/soft pouch/SW Guide	Earphone/ AC adapt./wire ant./tele ant/strap/ext ant adapt./SW Gd	Carrying case/LPI active antenna/AC adaptor

## WIDE-BAND RECEIVERS

# GRE ICOM R-10!

This incredible scanning receiver features continuous 500 kHz-1300 MHz (less cellular) frequency coverage, multimode (AM/WFM/ NFM/SSB) reception, rotary tuning control, programmable tuning steps from 100 Hz-1 MHz, on-screen spectrum display (200 kHz span), 1000 channel non-volatile memory, computer control, and second-radio cloningand these are just the beginning!



Wide-dynamic-range triple conversion, and sharp selectivity assure dramatic improvement in interference-free reception.

Eight alphanumeric characters can be entered to identify any channel, and ten characters can be used to identify banks. Voice scan control skips unmodulated carriers. Scan memory channels by bank, mode, or program. High-contrast display and powerful, dual-function

keyboard provide incredible options to suit your listening requirements. Noise blanker and automatic noise limiter provide double noise reduction. Sleep timer and programmable attenuator are additional advantages. See specifications on page "L". Accessories: ACC 3, ACC 4, ADPK 4, CAS 1-N, DCC 5 beginning on page "M"; ANT 8 and ANT 14 on p. "J"; SFT02 on p. "K".

ORDER SCN 06 only \$39995

# AR-8000B!



With wide frequency coverage— 500 kHz-1900 MHz (less cellular), 1000 memory channels, AM/FM/SSB reception, selectable tuning steps from 50 Hz-999.995 kHz. An oversized, edgelit LCD window holds 44 bold alphanumeric characters.

Autostore, RS232 control, power saver, keyboard beep defeat, and selectable-channel display blanking. Dial tunes frequencies and channels. Dual VFOs and 30-channel-per-second scan/search speed.

Each channel may be programmed for frequency, mode, audio

or carrier squelch with programmable 1-99 second delay, 10-dB attenuator, step size, channel offset, and channel designator. Any channel priority sampling, LCD, S-meter/spectrum display unit! See specifications on page "H".

Interchangeable NiCd/alkaline batteries (4AA NiCds and charger included); a universal external power jack for mobile use; an internal ferrite antenna for medium-wave reception; illustrated 115-page owner's manual. See specifications on page "L". Accessories: ANT 8, ANT 14, p. "J"; CAS 2, BAT 1, BAT 13 on p. "M".

ORDER SCN 27 only \$58995

# ICOM R8500

One of the World's Very Best Scanning Receivers!



Here is one of the world's best tabletop receivers with continuous 100 kHz-1999.99 MHz frequency coverage (less cellular), tunable in precise 10 Hz steps—wide and narrow FM and AM, USB, ISB, CW. Add high sensitivity, IF shift, selectable AGC timing, audio peak filter to automatically enhance modes, built-in RS232C and CI-V for direct computer control, 1000 memory channels in 20 banks, 12 VDC / 120 VAC operation.

High stability crystal oscillators and multiple tuning speeds. Alphanumeric display aids in identifying memorized frequencies. Automatic memorizing of search-discovered active frequencies, skipping of unwanted channels, three antenna connectors for optimal choices for frequency ranges, even voice scan to ignore noisy channels, and even optional voice synthesizer. See specifications on page "L". Accessories: ACC 6, ACC 7, ACC 8, ACC 72, ACC 74, BRK 4, BRK 5, MAN 1 beginning on page "M"; ANT 2, ANT 3 on p. "D"; ANT 7 on p. "J".

ORDER SCN 01 only \$169995

# AR-5000 PLUS 3

An upgrade of the revered AR5000, the new AR5000 PLUS III extended-frequency coverage receiver is tunable from 10 kHz



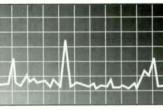
through 2600 MHz (less cellular) and offers double and single sideband synchronous detection, 2000 memory channels, AM & FM automatic frequency control, 10 VFOs, 40 search banks, and more. For the first time, you can hear VLF time signals and naval communications, international shortwave broadcasting, worldwide single-sideband communications, civilian and military aeronautical transmissions, VHF/ UHF public safety radio, ham repeaters, microwave earth satellites, and much, much more!

This triple-conversion luxury receiver offers outstanding sensitivity (0.15 microvolt SSB, 0.3 microvolt VHF/UHF FM, 0.6 microvolt AM), rapid 50-channel-per-second scan/search speed, 1 Hz to 1 MHz programmable tuning steps, all mode reception (AM/FM/LSB/USB/CW), selectable IF bandwidths (3/6/15/40/110/220 kHz), superb frequency stability (+/-1 ppm,0-50 deg. C.), mobile or fixed power (12 VDC / 120 VAC), and much, much more. See specifications on page "L". Accessories: ANT 2, p. "D"; ANT 7, p. "J"; SDU 5000, p. "F"; and SFT 2, p. "K".

ORDER RCV 12-P only \$209595

AR-5000 also available. All the features of the AR-5000 PLUS 3, less synchronous detection, 1000 memory channels, AM & FM automatic frequency control, 5 VFOs, and 20 search banks. Order RCV 12, only \$1895.95.

## Superb <mark>SDU5000</mark> Spectrum Display



An ideal companion for your AOR AR5000 or ICOM R7100, R7000, or R9000, this colorful 3.1" spectrum display unit plugs into

any receiver with a 10.7 MHz IF output jack. Imagine seeing a visual panorama of real-time signals up to 10 megahertz wide! Tune in those signals immediately as they appear--don't wait for chance during scanning, searching, or manual dialing. Provides NTSC, PAL, and composite video to an optional monitor. Accessories: MAN 4, p. "N".

ORDER SDU 5000 only \$93400

Computer Control your AR5000 and SDU5000!

. . . . . . . . . . . . . . . . .

AOR's Hawk 5000 software allows total system control of your SDU5000 and host receiver. On screen spectrum imaging, mouse-constrolled cursor selection of signals and functions. Automate your receiving laboratory! Minimum computer requirements: 486 or above, Windows 3.1 or 95, 8MB RAM, serial port with lead COM1, 2, 3, or 4 (two ports recommended for serial mouse), VGA color monitor, 3-1/4° floppy drive, hard drive with 1MB space free.

ORDER SFT 08 only \$16995

UPS Second Day Air at Ground Rates on ALL PRODUCTS!

# **DiO WR-1000i**



This computer-controlled, simulated receiver and spectrum display (right) appear on your computer screen!

multimode reception of AM, wide and narrow FM, and SSB/CW; up to 16 memory banks with a virtually limitless number of channels; display records in memory by frequency, callsign, or comments field; scan by bank, grouping, or mode; and automatically search for activity by entering your choice of frequency limits.

Call up a full-fledged spectrum display and see signal presence on any span between 500 kHz and 1.3 GHz! Double-click the mouse on any signal spike and the receiver immediately tunes to that frequency! Storage feature allows recall of signal traces. BNC connector allows attachment of your antenna system, while a mini-jack permits connection of speaker or earphones. One-microvolt nominal sensitivity assures weak-signal pickup.

## New 1998 FCC Database on CD-ROM!

The new Grove FCC Database is a spectacular compendium of all the licensees in the FCC Master Frequency Database (current 1998)! Faster and more extensive than its rivals. Fields include state, city, county, licensee name, callsign, latitude/ longitude, service, class, power, antenna height and emission type! Locate public safety, railroad, business, broadcast, paging, maritime frequencies and more. Fast, menudriven program makes you an expert soon after you log-on. (Call for availability.)

ORDER FCC-98CD only \$3995

#### Turn your PC into a potent, wide-coverage monitoring station! User-friendly software allows all the usual receiver controls, plus much more. Rugged shielding resists interference from the host computer. Enjoy continuous 500 kHz through 1300 MHz (less cellular) frequency coverage;

The receiver of your dreams on your computer screen!

GREVE



Easy installation, full instruction manual included (PC card must be installed in computer).. This unique receiving laboratory unleashes its power with Windows 3.1, requiring 386 or higher, 1 Meg RAM, 1 Meg hard disk space, VGA monitor; or Windows 95, requiring 486 or Pentium, 4 Megs RAM, and an SVGA monitor. See specifications on page "L" in this Buyer's Guide. Accessories: TUN 4A, ANT 2, ANT 3 and ANT 15 on pp. "C" and "D"; ANT 1, 9, p. "I"; ANT 7 and CBL 50 and CBL 100 on page ORDER RCV 16 only \$49995 "J".

Expand the Capability of your WiNRADIO with the WiNRADIO Digital Suite, shown below!

## NEW! igital Suite

See weather facsimile, read packet and ACARS messages, decode DTMF and CTCSS tones, find specific signal types while skipping over unwanted stations, analyze audio waveforms (0-20 kHz), and digitally record and play back transmissions! Requires Soundblaster 16 or compatible sound card, Windows 95 or NT 4.0 or later. Free on-line updates and added modes as they are released! Audio interconnect cable included.

Loaded with advanced

capabilities...



ORDER SFT 15 only \$9995

All elements of the Digital Suite appear as a new menu entry in the WiNRADIO receiver software after installation!

## NEW! DSP UPGRADE

Simply open the case of your PCR1000 and plug in the all-mode UT-106 to add an automatic notch filter to remove annoying tones, whistles and noise cancellation as well. ORDER ACC 16, only \$159.95.

## Trade In, Trade Up!


Grove Enterprises offers liberal trade-in allowances for your used receiving equipment. When you call to place your order for anything from Grove, simply describe what you have to our operators. They will tell you what your equipment is worth, substantially lowering your cost when you order from Grove!

All trade-in equipment is carefully checked out before resale, reconditioned if necessary, and carries a 90-day performance warranty. Give Grove a call now to find out how you can participate in our trade-in program, and see Bob's Bargain Bin on the World Wide Web (www.grove.net/~grove/hmpgbbb.html) for a current list of our used radio equipment.

# ICOM PCR1000 Wide-Coverage **Computer Receiver Module!**

Adapt your desktop or laptop computer for superb, all-mode reception, 500 kHz-1300 MHz (less cellular; usable with reduced performance as low as 10 kHz)! Display up to 400 kHz of spectrum in real time; select mode, tuning step, filter setting. IF shift enhances selectivity; noise blanker resists pulse noise interference Other features include skip of unmodulated channels, CTCSS (subaudible tone "PL") squelch decoder, and 1 Hz tuning resolution.

Requires Windows 3.1 or 95, 486 or better, 10 MB hard disk, 16 MB RAM, serial interface, 640 x 480 pixel resolution or better. Accessories provided include program disk, telescopic antenna, RS232 interface cable, AC adaptor, and full instructions. See specifications on page "L" Accessories: DCC 2, DCC 4, and DCC05 beginning on p. "M".



Computer screen simulation. ORDER RCV 21 only \$49995

Order Line and Product Support Info.: 1-800-438-8155

GROVE BUYERS GUIDE • 60/G

## SCANNERS

# TrunkTracker BC895XLT

The new BC895XLT TrunkTracker is the most powerful monitoring tool available to the scanning enthusiast. Designed not only for serious scanning of conventional VHF/UHF land, sea, and air communications, but for automatically tracking Motorola 800 MHz trunking systems! Triple conversion design.

Featuring 29-54, 108-174, 216-512, and 806-956 MHz frequency coverage (less cellular), 300 memory channelss, trunk search and scan, selective lockout and delay, instant weather access

with storm alert, 300 channels per second scanning, built-in subaudible tone squelch (CTCSS/'PL''), computer control port, rotary tuning dial, 10 priority channels, bargraph S meter, search autostore, data skip, and even a real-time trunking activity indicator.

Powerful 2.7 watt audio with external speaker and tape recorder jacks. Ruggedly built and compact, the 3-1/2 pound scanner measures 10-7/8"W x 3-3/8"H x 7-1/2"D and is powered by an AC adaptor (provided) or your optional mobile DC. Telescoping whip, manual are included. See detailed specifications on page "H". Accessories: ACC 15, BRK 2 and DCC 3 on page "M"; SFI2 on p. "K".

ORDER SCN 09 only \$34995

NOTE: Custom leather cases available from Bee Electronics for the Relm HS200, AR-8000, BC-3000, BC-220/230/235 and PRO-90, only \$29.95 each! See the "Carrying Cases" category in the product listings on page "M" to find case for your particular handheld scanner.

## Wow—Lowest Price on TrunkTracker BC235XLT

Uniden's new BC-235 XLT will follow elusive conversations on your local 800 MHz Motorola trunking system from law enforcement dispatch and tactical channels, fire and rescue calls, ambulances, government agencies, and many other services. You can also listen to



conventional scanner communications in the 29-54, 108-174, 406-512, and 806-956 MHz bands (less cellular). Pre-programmed service search.

The BC-235XLT is designed to track the Motorola Type I, II, IIi, Hybrid, Smartnet, and Privacy Plus analog trunking, which are extensively used in 800 MHz communications systems. (Note: trunking frequencies must be entered before they can be monitored.) Conventional scanner mode operation is similiar to the BC-230XLT. See specifications on page "L". Accessories: ANT 8, ANT 14, ANT 22 on p. "J"; BAT 5, CAS-3 and DCC-7 beginning on page "M".

ORDER SCN 10 only \$24995

60/ - GROVE BUYERS GUIDE



# Uniden BC3000XLT

Featuring continuous 25-550, 760-1300 MHz (less cellular) frequency range, 400 memory channels, 10 priority channels, 100-channel-persecond TurboScan, automatic storage of search-discovered frequencies, selectable-channel overload attenuator, mode and step selection, data skip, and reduced-intermod design.

Strong audio guarantees crisp reception in noisy environments; up to 50 frequencies may be locked out of the search function to eliminate unwanted interruptions; battery save circuit extends charge life during inactive reception periods; handsome, rugged styling makes this handheld scanner an outstanding choice. See specifications on page



"L". Accessories: BAT 15, CAS 6, DCC 7, and PWR 2 beginning on page "M".

ORDER SCN 29 only \$36995

## Radio Shack Introduces Super-Value PRO-2050 Trunk Tracking Scanner



Radio Shack has just released their base/ mobile trunk-tracking scanner, with the features and specifications (less computer and 216-405 MHz capabilities) of Uniden's leading BC895XLT at outstanding savings! For full description, see BC895XLT on page "B" and BC895XLT specifications on p. "L". Accessories: ACC 15, BRK 2, and DCC 3 beginning on page "M".

ORDER SCN 16 only \$27995

## **Other Grove Scanners, Satellite Receivers**

**NOTE:** All scanners sold by Grove have cellular frequencies deleted—825-849, 869-894 MHz. Complete specifications for many scanners may be found on page "g" in this Buyer's Guide.

		AOR		
Model	Order Code	Description	Price	Recommended Accessories
PR0-90	SCN-11	Handheld Trunk Tracking Scanner, see specifications for BC-235 on p. "P. Does not include extra battery pack and drop-in charger	\$259.95	ANT-4, ANT 8
		Radio Shack		
PRO-2046	SCN-7	Mobile 29-54, 108-174, 406-512, 806-956MHz 100 channel	\$239.95	ANT-20, ANT-30, ANT-13, SPK-15
		Uniden		
BCT-7	SCN-21	Mobile 26.9-27.4 (CB),29.7-54, 108-174, 406-512, 806-956 MHz factory-programmed plus 100 ch.	\$179.95	ANT-20, ANT-30, SPK-15
BC-230 XLT	SCN-24	Handheld 29-54, 108-174, 406-512, 806-956 MHz 200 channel	\$239.95	BAT-5, CAS-3, OCC-7
time of same 1		Universal		
SCPC-200	RCV-28	SCPC audio receive* for home TVRO satellite dishes	\$399.95	SPL-2
SC-50	RCV-29	Subcarrier FM <sup>2</sup> audio receiver	\$399.95	

UPS Second Day Air at Ground Rates on ALL PRODUCTS! World Radio History

## SCANNERS/ANTENNAS



New!



This superb desktop scanner is for serious monitors of the 25-550, 760-1300 MHz (less cellular) spectrum. The BC9000XIT features 500 memory channels, tuning knob, 16-digit alphanumeric display with adjustable brightness, powerful 2.2 watts of audio, tone control, and CTCSS tone squelch option.

Rubber-padded tilt feet combine with the large tuning knob for additional comfort during periods of serious signal searching. Search lockout of up to 50 frequencies prevent unwanted interruptions. This scanner means business. See detailed specifications on page "L". Accessories: ACC 130, BRK 2, and DCC 3 beginning on page "M".

ORDER SCN 30 only \$39995

## **Relm MS 200 Mobile-Base Scanner**

This new, advanced scanner covers 29-54, 118-174, 406-520, and 806-960 MHz (less cellular), and provides 200 memory channels in 10 banks. High sensitivity (0.5 uV) and sharp selectivity (50 dB adjacent channel

rejection) assist crowded band listening, while powerful 2 watt audio breaks through the noisiest listening environment.

Fast, 100-channel-per-second scanning/ searching assures rapid signal acquisition, while PL/CTCSS and DPL/DCS squelch fine-tunes your listening requirements!

Features include priority, PC programming capability, alphanumeric display, weather scan/alert, and more! AC wall adaptor, cigarette lighter cord, attachable antenua, mobile bracket, and full instructions provided at no extra charge! See detailed specifications on page "L".

ORDER SCN 15 only \$27995

## RELM HS200

This advanced, wide-frequency-coverage scanner covers 26-54, 118-174, 406-520, 806-960 MHz (less cellular). Stores 200 memory channels in 10 banks and scans and searches at a lightning-fast 100 channels per second! All channels may be keyboardprogrammed for PL/CTCSS (subaudible tone) or DPL/ DCS (digital) squelch.

Ten priority channels with hierarchy, instant weather scan, undesired frequency lockout, replaceable or rechargeable battery operation (batteries not included), backlit keyboard and display, and even a signal strength bargraph. See specifications on page "L". Accessories: ANT 8 and ANT 14 on p. "J": BAT 1, BAT 13, CAS 11, and DCC 3 beginning on page "M".

ORDER SCN 08 only \$24995

## SCANNER INTERMOD FILTERS REDUCE INTERFERENCE BY 40dB!

That's right--now you can restore quiet monitoring on your scanner, drastically reducing that incessant "bleep bleep" interference from local paging transmitters. Simply specify whether the interference is from a 152, 158, or 462 MHz pager, and



GROVE

we'll send you a unit that knocks down that interference by 40 dB! Units may be cascaded for additional interference reduction. Equipped with BNC connectors. Accessories: ADPK16, p. "M".

ORDER FTR152, FTR158, or FTR 462 only \$5995

## REACH OUT TO THE WORLD WITH GROVE SCANNER ANTENNAS Grove OMNI II Professional Wideband Discone

Designed by Bob Grove, this exclusive Grove product offers 25-1300 MHz coverage; lightweight, compact design, high performance, and low cost! Designed especially for wide-area metropolitan listeners, the 68" Omni can be mounted on a mast, in an attic crawl space, against a wall...just about anywhere convenient.

Comes with balun transformer, F connector, offset pipe, mounting hardware and instructions. Accessory: CBL50 or CBL100, p. "J". ORDER ANT 05 only \$ 995

NOTE: special shipping rates apply to these antennas: ANT 1, 4, 5, 7, 9, 13, 15, 24, and 30. Please see page "0" for details.



The discone antenna is used by government and military agencies worldwide because of its wide bandwidth characteristics and non-directional coverage. The Diamond D130J discone consists of 16 rugged, stainless steel elements and is capable of transmitting up to 200 watts above 50 MHz, and provides continuous 25-1000 MHz (and above) reception. Accomodate any standard mast-pipe (1° to 2-1/8° diameter). Accessory: CBL50 or CBL100, p. "J".

ORDER ANT 09 only \$8795

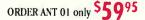
# Famous Grove Scanner Beam

Our world-renowned Scanner Beam enhances 30-50 MHz low band reception, 108-137 MHz aircraft, 137-174 MHz high band, 225-400 MHz military aircraft and satellites, 406-512 MHz UHF, and 806-960 MHz microwave mobile.

HAMS NOTE—can be used for transmitting up to 25 watts on 144, 220, and 420 MHz bands. 50/75 ohrus nominal impedance.

May be used with inexpensive TV antenna rotator or fixed in favored direction. Local signals still come in loud and clear from all directions. All mounting hardware included (requires TV type F connector).

Approximate size 8'H x 5'W. Accessory: CBL50 or CBL100, p. "J".



Order Line and Product Support Info.: 1-800-438-8155 World Radio History

## ANTENNAS/CABLE

## THE **SCANTENNA**

GRWE

**SPECIAL**: Now includes 50' of coax cable plus Motorola or BNC connector!

This omnidirectional scanner antenna will equal or outperform any competitor on the market, providing continuous frequency coverage from 25-1300 MHz. Public safety, civilian and military aircraft, hans, maritime, CB — ( anything in its frequency range! Requires TV type F connector. Approximate size 7-1/2'H x 4-1/ 2'W.

ORDER ANT 07 only \$3995

## **RG6-U Cable/Adaptors**

Have you had trouble finding the right coaxial adaptors for linking your antenna and receiver? We can help! Simply tell us what adaptors you need, or what antenna and radio you will be using. We will provide you with a cable which is ready to attach between your antenna and receiver! Up to 2 adaptors FREE with cable purchase.

CBL 25 CBL 50 CBL 10	) 5	5' RG 0'RG-6	<u>ABLE</u> 590 0 60		<sup>5</sup> 9 <sup>95</sup> <sup>5</sup> 14 <sup>95</sup> <sup>5</sup> 19 <sup>95</sup>
SO-239	BNC	remake	Motorola	RCA phono	F
female	female		Iemale	temale	female

male male none (1000MHz)

#### ADAPTORS AVAILABLE-\$3.99 each

	una	AVAILADLL-90.33 COUN	
ADP 1		SO-239 Female to F male	
ADP 2		F Female to PL259 Male	
ADP 3		F Female to N Male	
ADP 4		F Female to Male 1/8" Mini-Plug	
ADP 5		N Female to BNC Male	
ADP 6		SO-239 Female to Male 1/8" Mini-Plug	
ADP 7		SO-239 Female to N Male	
ADP 9		F Female to BNC Male	
ADP 10	}	SO-239 female to BNC Male	
ADP 11		SO-239 female to RCA male	
ADP 12	2	BNC female to N male	
ADP 13	3	BNC/BNC (right angle elbow)	
ADP 14	L	F female to RCA male	
ADP 15	5	N female to F male	
ADP 17	7	BNC female to F male	
ADP 18	3	F female to 2 wires	
ADP 19	)	SO-239 female to 2 wires	
ADP 22	2	Motorola female to BNC male	
ADP 24	1	BNC female to PL259 male	
ADP 25	5	RCA female to male miniplug	
ADP 26	5	F female to F female barrel (gnty.2)	
ADP 27		Banana Plug (gnty.4)	
ADP 28	3	F female to PAL fem. Satellite700	
ADP 29		3.5mm female to 2.5mm male mini plu	
ADP 30		Dual BNC female to BNC male T-adapte	or (qnty.2)
ADP 31	1	BNC female to Motorola male	
ADP 32		RCA female to male PL-259	
ADPK 1		F female to Motorola male	
ADPK 1		F male to F male 3ft.cable (qnty.3)	
ADPK '	14	F/Motorola cable, 3ft.(gnty.2)	
ADPK '		PL259 male to PL259 male 3ft.	
ADPK '	16	BNC male/ BNC male 3ft cable	

Free shipping if ordered with other products; \$2.50 for one or more shipped alone. If you are unsure which adaptor is needed, call Chanel or Sue at 1-800-438-8155 or e-mail them at tech@grove.net for assistance.

## Grove PRE-5A VHF/UHF Signal Booster

Grove has integrated a high-performance preamplifier and control box into one convenient unit, offering superior performance. The new PRE-5A offers wide dynamic range and low noise for weak signal boosting, and overload (intermod) reduction unmatched in other 30-1000 MHz preamplifiers. Single knob operation offers continuous gain control from -10 dB attenuation to +18 dB amplification. Switched off, signals are automatically



routed from the antenna directly to the receiver, bypassing the preamplifier.

Use the new PRE-5A with up to 100 feet of Grove low-loss coax to your antenna and enjoy improved VHF/UHF reception on scanners, TVs, FM stereos, and other receiving equipment (not to be used for transmitting). Powered by 12 VDC @500 mA; AC adaptor not included. Accessories: PWR-21, ADPK-3, ADPK-6 and ADPK-9, pp. "M" and "N".

ORDER PRE 5A only \$8995

## Universal Telescoping Scanner Antennas!

Extendable to 47-1/2 inches, the ANT-8 is made of chrome-plated brass and equipped with a standard BNC base. Receives 25-1300 MHz. ANT-19 extends to 21" and receives from 108-1300 MHz. ANT-8B has right-angle BNC adaptor. ANT-8N has rightangle N adaptor.

Order ANT 8 (47-1/2")	<sup>\$</sup> 16 <sup>95</sup>
ANT 19 (21")	\$1495
ANT 8B	\$ <b>21</b> 95
ANT-8N	\$ <b>23</b> %

## **High Gain Flex Antenna**

This "rubber duckie" really makes a difference on handheld scanners. The 12" Austin Condor is guaranteed to improve weak signal scanner reception—on all frequency ranges—over the original scanner antenna.

ORDER ANT	14	<sup>\$29.95</sup>
ORDER ANT	14B (BNC right-ongle conn.)	\$34.95
ORDER ANT	14N (N right-angle conn.)	<sup>s</sup> 36.95

## HIDDEN ANTENNA

The Grove Hidden Antenna may be used alone with your scanner for improved signal reception over your attachable whip, or may be connected to the powerful GRE PRE-1 or Grove PRE-5 for considerably increased signal strengths.

This five-foot, thin-profile, flexible wire antenna can be hung in a corner, behind a drape— just about anywhere out of sight. Comes fully assembled with 20 feet of coax and F male connector, with adaptors for PL259 (UHF) and BNC connections.

ORDER ANT 06 only \$ 995

## **STEALTH** Our Best-Selling Mobile Antenna

A unique design optimizes coverage of the 30-960 MHz bands; this low-profile, magnetic-mount mobile antenna is only 18" high, yet offers performance comparable to nuch bulkier scanner antennas.

Rugged, stainless-steel whip and strong magnetic base are hermetically sealed for waterproof construction, sleek black finished for unobtrusive mounting. Includes 14 feet of small-diameter cable and BNC connector.

ORDER ANT 30 only \$2995

## High Gain 800 MHz Portable Antenna

The Max Systems antenna will make a tremendous improvement in 806-960 MIIz reception over the whip provided with your hand-held or desktop scanner! (Not usable in other frequency ranges.) Equipped with standard BNC connector; rugged ground-plane construction for optimum performance. Only 7-1/2" tall.



ORDER ANT 22 only **\$29**95 With straight connector for handhelds

ORDER ANT 2.3 only \$3495 With right-angle connector for desktop use (right)

**UPS Second Day Air at Ground Rates on ALL PRODUCTS!** 

## SOFTWARE FOR SCANNERS/SHORTWAVE RECEIVERS

## Scan Manager Pro v.1.1

Powerful software for hams and SWLs from KC4ZGL. If you have a modern 1BM compatible computer equipped with Windows 3.1 or higher, you can edit databases and control all Kenwood, Icom, Drake R8A/B (R8 not supported) and Yaesu (except FT-767) transceivers and receivers! Display your data in powerful spreadsheet style, controlled and edited by keyboard or mouse. Scan Manager 1.1 Pro includes SWL Manager 2.0. When ordering, specify radio, computer and call sign.\* **Order SFT 13, only \$68.95** 



## **Scancat-Gold for DOS**

Use your 640k (or better) computer to control most AOR, Kenwood, ICOM, Yaesu, JRC, Lowe, Watkins-Johnson, Radio Shack (with OS456/535 boards) with this fast, all-new software program! Operates from the RS-232 port, and works in DOS on ANY PC Compatible computer system.\* Order SFT02, only \$94.95

## Scancat-Gold for Windows®



Computer control (all Features of our DOS program) plus, now supports the Uniden BC895, ICOM PCR1000 and R-10. Windows program includes "Graphical Receiver Tuning" with mouse, slide rule or onscreen knob. No conversion direct support for DBASE (including Grove's FCC CD-ROM), FOXPRO, ACCESS, and BTRIEVE files. Built in import of TEXT files. Interactive database, maps and scanning features, and much more.\* Order SFT 02W, only \$99.95

## The Windows® version of ScanCat-Gold places a monse-controllable scanner/receiver image on your computer screen!

## Scancat-Gold for Windows® SE Upgrade

Our "SE Upgrade" for Scancat-Gold-Windows supports all of our standard windows features, PLUS - adds these unique extras.

1. Unlimited capabilities for "Spectrum Analysis." "SE" will examine your logging database, plot each frequency, and "paint" the entire analysis on your screen, displaying it from lowest to highest frequency. Even tunes or scans your radio with a click of the mouse!


2. Record **individ**ual sound transmissions databased by frequency, time stamp and airtime. Point and shoot on any record for instant "playback" of all the action as it happened. Works with any Windows compatible sound card!

Scancat-Gold for Windows 7.0 or greater required for SE Upgrade (such as SFT02W above).\*

## Order SFT 02-SE, only \$59.95

\* Because software is easily copied, it is not refundable. Defective copies will be replaced at no charge.

# **SP-200B Sound Enhancer**



Housed in a stylish, handcrafted, oak cabinet. Accessory: PWR 4 on page "M".

ORDER SPK 13 only \$19995

## Order Line and Product Support Info.: 1-800-438-8155

World Radio History

## **Optoelectronics Cub Frequency Counter**

The Optoelectronics Cub is ideal for surveillance countermeasures, frequency hunting, ham, and CB. Wide frequency coverage (1 MHz - 2.8 Ghz) and advanced features (digital filtering, high-visibility LCD, frequency autocapture and hold, selectable gate times, 10 hour battery charge life. Rechargeable battery/AC charger incl.

GROVE

ORDER CRT 9 \$14495

# Global E-Mail Capability is Right in Your Hand!



The world's first hand-held global satellite communicator, the GSC 100 gives you the ability to send and receive e-mail messages to and from anywhere on Earth.

And, with its integrated GPS receiver, the GSC 100 not only lets you know where you are, it guides you anywhere you want to go.

ORDER GPS-100 \$149995

## Multipurpose Leatherman<sup>®</sup> Pocket Tool

capable as a Swiss Army knife, the Leatherman® incorporates full-size

needlenose/regular pliers, wire cutters, knife blade, ruler, can/bottle opener, large and small slot screwdrivers, Phillips screwdriver, metal/wood file/saw, awl/punch—all in a sturdy 4" stainless steel frame.

Comes with leather belt case and 25-year warranty.

ORDER TOL 1 only \$3995

## **LEATHERMAN TOOL ADAPTOR**

This adaptor makes your Leatherman a 1/4", tilt-lock, hex drive! Includes six Phillips,

Robertson, Torx, and slotted bits, convenient holder, *and* a rugged, leather belt case! Only **\$19.95** when ordered with the TOL-1 Leatherman tool (**\$24.95** if ordered separately). Order TOL-2.



NOTE: Cellular-Capable Scanners are available only to government agencies and cellular service providers by direct inquiry. These scanners include special versions of the SCN 27 (p. "F"), RCV 12 (p. "F"), RCV 16 (p. "G"), SCN 06 (p. "F"), and SCN 01 (p. "F").

## Wide Band-Receiver Specification Guide

## Prices subject to change without notice

## Grove's Scanner Specification Guide Prices subject to change without notice

Scanner	AR 5000	AR 80008	ICDM R10	ICDM R8500	ICOM PCR 1000	WINRADID	Scanner	Radio Shack Pro 2046	Reim HS-200	Uniden BC-230XLT	Uniden BC-235XLT	Uniden BC-895XLT	Uniden BC-3000XLT	Uniden BC-9000XLT	Uniden BCT-7
Grove Order #	RCV 12	SCN 27	SCN 6	SCN 1	RCV 21	RCV 16	Grove Drder #	SCN 7	SCN 8	SCN 24	SCN 10	SCN 9	SCN 29	SCN 30	SCN 21
Grove Price	\$1,895.95	\$589.95	\$399.95	\$1699.95	\$499.95	\$499.95	Grove Price	\$239.95	\$249.95	\$239.95	\$249.95	\$349.95	\$369.95	\$399.95	\$179.95
Frequency Range	500kHz-1900 MHz (less cellular)	500kHz-1900 MHz (less cellular)	500 kHz-1300 MHz, (less cellular)	100 kHz-1999.99999 MHz (less cellular)	500 kHz-1300 MHz, (less cellular)	100 Hz mlaimum	Frequency Range	29-54, 108-174, 406- 512, 806-956 MHz (less cellular)	26-54, 118-174, 406- 528, 806-960 MHz (less celiular)	29-54, 108-174, 406- 512, 806-956 MHz (less cellular)	29-54, 188-174, 486- 512, 806-956 MHz (less cellular)	29-54, 108-174, 216- 512, 806-956 NHz less cellular	25-550, 760-1300 NHz (less cellular)	25-558, 760-1309 NHz (less cellular)	CB/29.7-54/108-174/ 406-512/806-956 MH (less cellular)
Keypad Entry?	Yes, plus tuning dial	Yes	Alphanumeric	Yes	Yes	Yes	Keypad Entry?	Yes	Yes	Yes	Yes	Yes	Yes	Alphanumeric	No
	Programmable.		100 Hz-999.99 kHz	10 Hz.1 MHz custom	1 Hz minimum	50 kHz-1 kHz	Tuning Steps	5/12.5 kHz	5/12.5/25 kHz	5/12.5 kHz	5/12.5 kHz	5/12.5/25 KHz	5/12.5/25/50 kHz	5/12.5/25/50 kHz	5/12.5 kHz
Tuning Steps	10 kHz-1 MHz	50 Hz-999.995 kHz	100 H2-393.53 KH2	TU M2.1 MIN2, GUSIUM		JU KILE I MIL									_
Display	Backlit LCD	Backlit LCD	Backlit LCD	Backlit LCD, alphanumeric display	Your monitor, 548 x 488 pixels or better	On screen (PC)	Oisplay	Backlit LCD	Backlit LCD	Backlit LCD	Backlit LCD	Backlit LCD	Edgelit LCD alphanumeric	Backlit LCD	Backlit LCD
Dimmer	Yes	Dn/Off	Dn/Off	Yes	Your monitor	N/A	Dimmer	No	No	Dn/off	Dn/off	No	On/off	High/low/off	No
Receiving Modes	AM/NFM/WFM/USB/ LSB/CW	AM/NFM/WFM/USB/ LSB/CW	AM/NFM/WFM/USB/ LSB/CW	AM/FM (w/ AFC)/ USB/LSB/CW/RTTY	AM/NFM/WFM/USB/ LSB/CW	AM/NFM/WFM/SSB	Receiving Modes	AM, NFM	AM/NFM	NFM. AM (aero)	AM/NFM	AM, NFM	WFM, NFM, AM (selectable)	WEM, NEM, AM	AM (air), NFM
Memory	1000 channels	1000 channels	1880 channels	1009 channels	Unlimited, determined by computer	Unlimited, determined by computer	Memory	100 channels	200 channels	det. by freq. range 200 channels	300 channels	300 channels	400 channels	500 channels	Pre-programmed by service plus user- selected frequencie
Scan	45 channels/sec. w/ priority	30 channeis/sec.	6 ch /sec.	40 chan/sec.	6 ch./sec.	50 ch./sec. FM modes	Scan	34 channels/sec.	100 ch./sec.	100 channels/sec.	100 channels/sec.	100-300 channels/sec.	100 channels/sec.	100 channels/sec.	100 channels/sec.
Banks	20/40	20	18	20		16	Banks	10	10	10	10	10	20	20	12 service bands
Channel Lockout	Yes	Yes	Yes	Yes	Yes	Yes	Channel Lockout	Yes	Yes	Yes	Yes	Yes	Yes	Yes	Yes
Priority	Any channel	Any channel	Yes	Yes			Priority	Yes	10 channels	10 channels	18 channels	10 channels	18 channels	10 channels	No
Search	50 channels/sec.	30 channels/sec.	17 ch/sec.	40 channels/sec.	Yes	Yes	Search	300 channels/sec.	Yes, with lockouts	300 channels/sec.	Yes	Yes	300 ch./sec.	300 ch.sec.	Yes
Delay	Programmable	Programmable	Programmable time, channel	Yes	Programmable	Programmable	Delay	2 sec. any chan.	2 sec. any chan.	2 sec. any chan.	2 sec. any chan.	2.5 sec., selectable channel	2/4 sec., any ch.	2 sec., any ch.	2 sec., all channels
Clock	Yes	No	No	No, sleep timer		Yes	Clock	No	No	No	No	No	No	No	No
Audio Dutput (typical)	1.W	180 mW	120 mW	2W	200 mW	200 mW		2 W	400 mW nom.	180 mW	180 mW	2.7 W	320 mW	2.2 W	3 W
Record Audio Output	Yes	No	No	Yes	No	No	Audio Output (typical)		No No	No	No	Yes	Spkr. & earph. jacks	Yes	No
Recorder Activator	Yes	No	No	Yes	No		Record Audio Output	No			+	3.5 mm (1/8")			No
	Analog S-meter	LCD bargraph	LCD bargraph	Analog S meter	Yes	Yes	Recorder Activator	No	No	No	No	earphone jack	No	Yes	NO
Signal Strength Ind.					RS232C	Expansion slot	Signal Strength Ind.	No	LCD bargraph	No	No	LCD bargraph	No	No	No
Computer Interface	R\$232	R\$232	CI-V	RS232C and CI-V			Computer Interface	No	No	No	No	R\$232C	No	No	No
Conversion Scheme	Triple up-conversion (622.2/10.7 MHz, 455 kHz)	Triple up/quad. on WFM	Triple up-conversion (429/266, 10.7 MHz, 455 kHz)	Triple conv.	Triple up-conversion (266.7/10.7 MHz, 450 kHz)	Triple up-conversion	Conversion Scheme	Dual conv.	Double conv.	Double conv.	Triple conv.	Triple up-conversion	Triple-up conv.	Triple-up conv.	Double conversion
Sensitivity (NFM)	.0.6 uV	0.3 uV	0.45 uV	0.5 uV	0.3 uV	0.35 uV	Sensitivity (NFM)	0.7 #V	0.5 uV	0.5 uV	0.3 uV	Unspecified	0.5 uV	0.5 uV	0.5 uV
	Yes	Van aban nelestable	Programmable . 20 dB	-10/-20 dB	Yes	Yes	Selectable Atten.	No	No	No	No	No	No	Yes, chan, selectable	No
Selectable Atten. IF Selectivity (-6/-60 dB)	3/6/15/40/1 10/220 kHz	SSB (-6/-50 dB): 4/15 kHz; AM/NFM: 12/25 kHz; WFM	(-6 dB) SSB 4 kHz, AM/NFM 15 kHz, WFM 150 kHz	5.5/12/150 kHz FM. 2.2/5.5/12 kHz AM.	2.8/6/15/50/230 kHz	AM/SSR 6 HH2 NEM	IF Selectivity (-6/-60 dB)	22/30 kHz6/-50 dB	-50 dB adjacent channel	N/A	N/A	Unspecified	N/A	N/A	N/A
	1	180/800 kHz					Antenna Connector	BNC	BNC	BNC	BNC	BNC	BNC	BNC	BNC
Antenna Connector	BNC	BNC	BNC	S0-239	BNC	BNC	Dimensions (W"xH"xD")	7x2x7.5	2.5x6x1.5	6x2.5x1.7	2.5x6.5x1.75	10.875x3.375x7.5	7.4x2.7x1.5	10.5x3.38x7.5	5.25x1.62x7
Dimensions (W"xH"xD")	8.5x3.5x10	6x2.75x1.5	2.25x5x1.25	11,2514.518.25	5x1.25x7.75	PC expansion slot		2 lbs. 3 oz.	15 oz.	12.5 oz.	12.6 07	31bs. 8 oz.	13 oz	4lbs	11b. 11 oz
Weight	7 lb. 10.5 oz.	13 oz.	11 oz	18 lbs.	2.2 02	N/A	Weight	2 (03. 3 02.	4 AA cells or 12 VDC			+			
Power Requirement(s)	13.8 VDC @ 1 A or 120 VAC @ 60 Hz	4AA cells (NiCds supplied)	4.8-16 VDC; AC adaptor included	12 VDC/120 VAC	12 VDC @ 700 mA, AC adaptor included	PC bus powered	Power Requirement(s)	12 VDC	(adaptor/charger incl.)	Rechargeable battery, 12VDC	Rechargeable battery, 12VDC	12 VDC (AC adaptor included)	6.5 VDC	12 VDC (AC adapt. incl.)	12 VDC
Accessories Incl.	AC adaptor	AC adaptor/ flex antenna/ DC cord/ carrying strap/bett clip, AA bat. (4)	Belt clip, AC adaptor. Hex whip, rechargeable batteries, manual	AC acaptor	Whip antenna, computer cable, program disk, AC adaptor,	3-1/2" disk, wire antenna	Accessories Incl.	DC cord/Mobile mounting bracket	Flex antenna/AC charger-adaptor/belt clip/earphone/carryi- ng strap		Flex antenna/belt clip/earphone, extra battery/AC charger- adaptor		Rechargeable bat. pack/AC wall adaptor-charger/bell clip/flex antenna/earphone	AC adaptor/lele. whi	Mobile bracket, D cord, cigarette ligh cord, AC adaptor telescopic whip, mobile whip

World Radio History

## Grove Accessories, Books and Items not Otherwise Pictured in this Guide

Listed by Grove order code, many of these items are cited in the product descriptions of items sold on previous pages of this Guide

	ACCESSORIES	-
ACC-1	REGENERATION MODULE FOR ANT-32	\$47.95
ACC-2	NIGHTLOGGER II TAPE RECORDER ACTIVATOR	\$69.95
ACC-3	OPC-478 COMPUTER INTERFACE CABLE, ICOM R10	\$44.95
ACC-4	OPC-474 CLONING CABLE, ICOM R10	\$17.95
ACC-6	CR-293 HIGH STABILITY CRYSTAL, ICOM R8500	\$295.95
ACC-7	FL-52A CW NARROW FILTER, ICOM R8500 UT-102 VOICE SYNTHESIZER, ICOM R8500	S189.95
ACC-8 ACC-9	DRAKE SW-2 REMOTE CONTROL	\$57.95 \$48.95
ACC-11	MAGELLAN GPS 3000/4000 DATA MODULE/ANTENNA KIT	\$46.95
ACC-12	SWIVEL MOUNTING BRACKET, MAGELLAN GPS 2000/3000/4000	\$19.95
ACC-13	INSTRUCTIONAL VIDEO, MAGELLAN GPS-2000	\$14.95
ACC-14	INSTRUCTIONAL VIDEO, MAGELLAN GPS-3000	\$14.95
ACC-15	COMPUTER INTERFACE CABLE FOR BC-895	\$29.95
ACC-43 ACC-50	VHF CONVERTER, DRAKE R8A/B (33-55, 108-174 MHZ) FAX INTERFACE, O'GARA PHN-5	\$219.95
ACC-50	DATA INTERFACE, O'GARA PHN-5	\$95.00 \$295.00
ACC-53	RECHARGEABLE NIMH BATTERY, O'GARA PHN-6	\$335.00
ACC-54	AC-DC CONVERTER, O'GARA PHN-6	\$175.00
ACC-55	12 VDC MINI CHARGER, O'GARA PHN-6	\$160.00
ACC-56	SOFT CARRYING CASE, O'GARA PHN-6	&95.00
ACC-57 ACC-58	HARD CARRYING CASE, O'GARA PHN-6 REMOTE ANTENNA, O'GARA PHN-5A	\$325.00
ACC-58	ADDITIONAL ACCESS CARDS, O'GARA COMPACT-M, PHN-5	\$1395.00 \$85.00
ACC-60	ANTENNA WALL MOUNTING BRACKET, O'GARA PHN-6	\$400.00
ACC-61	ANTENNA CABLE (10 METERS), O'GARA PHN-6	\$320.00
ACC-62	ANTENNA CABLE, (20 METERS), O'GARA PHN-6	\$480.00
ACC-63	INTERNAL RECHARGEABLE BAT PACK O'GARA PHN-6	\$128.00
ACC-64	UNIVERSAL AC/DC CONVERTER, O'GARA PHN-6	\$335.00
ACC-72 ACC-74	TV-R7100 TV/FM ADAPTER, ICOM R7100/8500 CT-17 LEVEL CONVERTER, ICOM R7000/7100/8500	\$339.95
ACC-79	AUDIO CASSETTE ADAPTER, SCANNERS/SW RECEIVERS	\$134.95 \$9.95
ACC-94	ADHESIVE REPLACEMENT KIT, ANT-13	\$4.95
ACC-96	CTCSS SQUELCH DECODER, BC-890	\$59.95
ACC-101	BUDWIG CH-239 SW DIPOLE CONNECTOR	\$9.95
ACC-130	CTCSS TONE BOARD, UNIDEN BC-9000&PRO-2045	\$46.95
ACC-156 ACC-157	SAC-8000 INTERFACE CABLE, AR-8000/OPTO SCOUT OPTO'S LYNX COMPUTER INTERFACE, AR-8000	\$34.95
ACC-168	WEATHER-PROOF FLEX TAPE, 22 FT ROLL	\$129.95 \$1.95
	ADAPTORS & ADAPTOR KITS	ψ1.50
ADP-25	RCA FEMALE TO MALE MINIPLUG. ANT-15/24	\$3.95
ADP-32	RCA FEMALE TO MALE PL-259. ANT-15/24	\$3.95
ADPK-1	ADAPTER KIT UHF/F, FTR-6/7/8/9 PRE-5A, ATT-1	\$9.95
ADPK-2	PL259 AND 1/8" MINIPLUG ADAPTOR KIT; ANT-24	\$9.95
ADPK-3	ADAPTER KIT BNC/F, FTR6/7/8/9 PRE-5A, ATT-1	\$9.95
ADPK-4	OPTO SCOUT TO R-10 INTERFACE KIT ADAPTOR KIT MOT/BNC. FTR6/7/8/9 PRE-5A. ATT-1	\$8.95
ADPK-6 ADPK-9	ADAPTOR KIT MUT/BNC, FTR6/7/8/9 PRE-5A, ATT-1 ADAPTOR KIT N/F, FTR6/7/8/9 PRE-5A, ATT-1	\$9.95 \$12.95
ADI N J		Ø12.9J
ANT 10DC	ANTENNAS VHF/UHF	0040.05
ANT-TODS ANT-13	AUSTIN FERRET VHF/UHF RECEIVE/TRANSMIT 22° VALOR GLAS-MASTER, 30-1200 MHZ	\$249.95
ANT-18	300-512 MHz, 2 1/2" FLEX CLOSE RANGE ANTENNA	\$29.95 \$19.95
ANT-20	GROVE NO-TENNA, 1-1000 MHZ BASE/MOBILE	\$19.95
-	ANTENNAS SHORTWAVE	
ANT-12	ALPHA DELTA ANT KIT, SO-239 CONNECTOR, INSULATORS	\$29.95
ANT-16	23' REEL FOR SW PORTABLES	\$14.95
ANT-25	25' RANDOM WIRE W/RCA & PL-259 ADAPTORS	\$7.95
ANT-26	SONY COMPACT ACTIVE LOOP ANTENNA	\$89.95
ANT-32	KIWA POCKET LOOP 530 kHz - 30 MHz	\$119.95
ANT-33	BUDWIG CH-239 SW DIPOLE CONNECTOR & INSULATORS (2)	\$19.95
	BATTERIES	
BAT-1	ENERGIZER INDUSTRIAL "AA"	\$.79
BAT-2	ENERGIZER INDUSTRIAL "D" ENERGIZER INDUSTRIAL "C"	\$1.19
BAT-3 BAT-4	ENERGIZER INDUSTRIAL "C"	\$1.09 \$2.25
BAT-5	BP-180 800 mAH CHARGEABLE, UNIDEN BC-230/235, PRO-90	\$2.25
BAT-6	"AAA" ALKALINE BATTERIES	\$.75
BAT-9	METROWEST LONG LIFE PACK, UNIDEN BC-200/205	\$79.95
BAT-11	METROWEST LONG LIFE PACK, UNIDEN BC-200/205 SAFT RECHARGEABLE "AA" NICAD, 600 MAH	\$79.95 \$1.95
BAT-11 BAT-13	METROWEST LONG LIFE PACK, UNIDEN BC-200/205 SAFT RECHARGEABLE "AA NICAD, 600 MAH RECHARGEABLE "AA NICAD BATTERIES, RADIO SHACK	\$1.95 \$2.75
BAT-11 BAT-13 BAT-14	METROWEST LONG LIFE PACK, UNIDEN BC-200/205 SAFT RECHARGEABLE "AA NICAD, 600 MAH RECHARGEABLE "AA NICAD BATTERIES, RADIO SHACK RECHARGEABLE PACK, UNIDEN BC-200/205	\$1.95 \$2.75 \$39.95
BAT-11 BAT-13	METROWEST LONG LIFE PACK, UNIDEN BC-200/205 SAFT RECHARGEABLE "AA NICAD, 600 MAH RECHARGEABLE "AA NICAD BATTERIES, RADIO SHACK	\$1.95 \$2.75

_	BOOKS (See listings and displays on following pages)						
	BRACKETS						
BRK-1	HAND-HELD RADIO MOBILE MOUNT, SINGLE	\$9.95					
BRK-2	MOBILE MOUNTING BRACKET FOR BC-890/9000XLT, PRO2045	\$15.95					
BRK-3	UNIVERSAL BELT CLIP CAN BE USED WITH BRK-6	\$4.95					
BRK-4	MB12 MOBILE MOUNTING BRACKET, ICOM R8500	\$35.95					
BRK-5	MB-23 CARRYING HANDLE, ICOM R7100/8500	\$12.95					
BRK-6	MOBILE HANGER FOR BELT CLIPS UP TO 1"W	\$4.95					
BRK-7	HAND-HELD RADIO MOBILE MOUNT, DOUBLE	\$12.95					
BRK-9	WINDOW ANTENNA MOUNT KIT BNC CONNECTOR	\$28.95					
BRK-12	DRAKE SW-1,2 CARRYING/TILT HANDLE	\$6.95					
BRK-13	DRAKE SW-1,2 MOBILE MOUNTING BRACKET	\$14.95					
BRK-14	AOR-5000 DOUBLE RACK MOUNT	\$149.95					
	CARRYING CASES						
CAS-1-N	ICOM R10 HEAVY-DUTY DURAS NYLON CASE	\$29.95					
CAS-2	LEATHER CASE FOR AR-8000	\$29.95					
CAS-3	LEATHER CASE FOR UNIDEN BC-230/235, PRO-90	\$29.95					
CAS-4	LEATHERETTE CARRYING CASE FOR FR-465 CHEROKEE	\$19.95					
CAS-6	LEATHER CASE FOR UNIDEN BC-3000XLT	\$29.95					
CAS-7	MAGELLAN GPS-2000 CARRYING CASE	\$9.95					
CAS-10	DRAKE SW-8 CARRYING CASE	\$49.95					
CAS-11-L	RELM HS-200 LEATHER CASE	\$29.95					
	CABLE						
CBL-2 CBL-3	50 FT 3-CONDUCTOR CABLE FOR ROT-01 ROTATOR 100 FT 3 CONDUCTOR CABLE FOR ROT-01 ROTATOR	\$5.95					
UBL-3		\$8.95					
CHT-1	CHARTS	40.05					
URI-I	RADIO SPECTRUM COLOR WALL CHART, 1996	\$9.95					
	CLOCKS						
CLK-1	24 HOUR SETH THOMAS 13" WALL CLOCK	24.95					
CLK-2	MFJ-108B LOCAL/UTC DUAL DIGITAL CLOCK	\$19.95					
CLK-4	MFJ-112 WORLD MAP DESK CLOCK	\$24.95					
	COLLECTIBLES						
COL-1	SPINNING VANE RADIOMETER	\$6.95					
COL-3	EDISON WALL PLAQUE	\$6.95					
COL-5	RADIACMETER (1960 PERSONAL RADIATION DETECTOR)	\$9.95					
COL-6DS	TWIN CYLINDER STEAM ENGINE, BUILT (\$20.00 UPS)	\$449.95					
COL-7	JENSEN HOBBY STEAM ENGINE KIT	\$99.95					
COL-8	VICTORIAN STYLE CARBON FILAMENT BULB	\$6.95					
COL-9DS COL-10	TWIN CYLINDER, STEAM POWER PLANT (\$25.00 UPS)	\$574.95					
	POST OFFICE BANK SMALL (3-5/8"x 5 Hx3-3/4")	\$39.95					
COL-11	POST OFFICE BANK LARGE (5-3/8"x 6-1/4"Hx3-3/4 )	\$79.95					
COL-12 COL-13	POST OFFICE BOX DOORS, SMALL (3-5/8"x 5")	\$19.95					
COL-13	POST OFFICE BOX DOORS, LARGE (5-3/8"x 6-1/4")	\$24.95					
CDL COD	COUPLERS	<b>0</b> 10.05					
CPL-63B	AUTO ANTENNA MULTICOUPLER, AM/FM SCANNER (BNC)	\$16.95					
CPL-63M CPL-SC	AUTO ANTENNA MULTICOUPLER, AM/FM SCANNER (MOT)	\$14.95					
UPL-30	DUAL SCANNER MULTICOUPLER KIT (BNC, PL-250, MOT, F)	\$29.95					
CTD 0	FREQUENCY COUNTERS	A					
CTR-9	OPTOELECTRONICS CUB (1 MHz - 2.8 GHz)	\$144.95					
	CONVERTERS						
DCC-2	3-SOCKET CIGARETTE LIGHTER ADAPTOR	\$12.95					
DCC-3	MOBILE DC ADAPTOR (1.5,3,4.5,6,7.5,9.12 V, 800 mA)	\$12.95					
DCC-4	OPC-131 DC POWER CABLE FOR ICOM PCR1000	\$12.95					
DCC-5	CP-12 DC ADAPTOR W/ NOISE FILTER FOR ICOM R10/PCR 1000	\$29.95					
DCC-7	MOBILE DC ADAPTOR FOR UNIDEN BC-3000/230/235	\$15.95					
	FILTERS						
FTR-152	152 MHZ INTERFERENCE SCANNER FILTER	\$59.95					
FTR-158	158 MHZ INTERFERENCE SCANNER FILTER	\$59.95					
FTR-462	462 MHZ INTERFERENCE SCANNER FILTER	\$59.95					
	GPS SATELLITE EQUIPMENT						
GPS-100	MAGELLAN GCS-100 GLOBAL E-MAIL/GPS RECEIVER	\$1499.95					
GPS-2000		\$149.95					
GPS-3000		\$249.95					
GPS-4000	MAGELLAN GPS-4000 XL, OUTDOOR (EXTRA FEATURES)	\$249.95					

GROVE

## ACCESSORIES/OTHER GROVE PRODUCTS

	. 14.		
	VE		ACCESS
Gh			ACCESS
	-	HEADPHONES	
	HDP-3	ICOM HP-4 LIGHTWEIGHT	\$22.95
	HDP-4 HDP-5	RACETRAC CLASSIC PROFESSIONAL RACETRAC PLATINUM PROFESSIONAL W/DOUBLE HEADBAND	\$59.95 \$88.95
		LIGHTNING PROTECTORS	
	LAR-1B LAR-1F	GAS DISCHARGE LIGHTNING/SURGE PROTECTOR (BNC) GAS DISCHARGE LIGHTNING/SURGE PROTECTOR (F)	\$19.95 \$19.95
	LAR-1M LAR-1P	GAS DISCHARGE LIGHTNING/SURGE PROTECTOR (MOTO) GAS DISCHARGE LIGHTNING/SURGE PROTECTOR (PL-259)	\$19.95 \$19.95
1	LAR-2	SINGLE OUTLET-SURGE PROTECTOR (120 VAC)	\$3.95
1	LAR-03	SIX OUTLET SURGE PROTECTOR (120 VAC) MANUALS	\$4.95
	MAN-1	SERVICE MANUAL, ICOM R-8500	\$57.95
	MAN-2 MAN-4	SERVICE MANUAL, DRAKE R8B SERVICE MANUAL, AOR SDU 5000	\$39.95 \$34.95
	MAN-6	SERVICE MANUAL, AR-5000	\$89.95
	MIC-1	MICROPHONES MINI LAPEL SPEAKER/MICROPHONE FOR FR-465 CHEROKEE	\$19.95
	MIC-3	CLIP-ON MICROPHONE, 1/8" PLUG, 10' CORD	\$4.95
	PHN-2	PHONES MAGELLAN'S MINI-M PHONE	\$4000.00
	PHN-4 PHN-5	CALLER ID AD100 O'GARA COMPACT-M SATELLITE PHONE	\$69.95
	PHN-5A	O'GARA COMPACT-M SATELLITE PHONE W/ REMOTE	\$4995.00 \$5145.00
	PHN-6	O'GARA MOBIL-F-ONE SATELLITE PHONE	\$4495.00
	PRE-1	PREAMPLIFIERS GRE SUPER PREAMPLIFIER (100-1000 MHz) HANDHELD	\$49.95
		POWER SUPPLIES	
	PWR 1 PWR-2	PORTABLE POWER STATION PSU-101,DESKTOP STAND/CHARGER, +12VDC	\$59.95 \$59.95
	PWR-4 PWR-6	+12 VDC ADAPTOR, 800 MA,2.1 mm PLUG PLUG-IN CHARGER FOR FR-465 CHEROKEE	\$14.95 \$19.95
	<b>PWR-12</b>	AC ADAPTOR, 500mA +/- 3/4.5/6/7.5/9/12V, 5 PLUGS	\$4.95
	PWR-13 PWR-15	SAME AS WR12 BUT UL APPROVED METRO WEST PRO-CHARGE FOR BAT-9	\$9.95 \$49.95
	PWR-19 PWR-21	+12VDC APAPTOR ,200mA, 2.1 mm PLUG +12VDC ADAPTOR, 500 mA, 2.1 mm PLUG	\$7.95 \$9.95
		ROTATORS/ANTENNA	\$0.00
	ROT-1	ANTENNA ROTATOR	\$59.95
	SFT-1	SOFTWARE ICOM CS-R10 CLONING ONLY	\$12.50
	SFT-3	KLINGENFUSS GUIDE TO UTILITIES CD-ROM	\$34.95
	SPK-2	SPEAKERS DRAKE EXTERNAL, DRAKE R8/8A/8B	\$48.95
	SPK-4 SPK-6	RADIO SHACK PRO-X5 OPTIMUS, 30W MAX. VALOR'S CLASSIC NOISE CANCELLER	\$45.95 \$16.95
	SPK-8	RADIO SHACK PILLOW SPEAKER	\$5.95
	SPK-9 SPK-11	RADIO SHACK CLIP-ON MINI SPEAKER NAVAL HTS-3 AMPLIFIED SPEAKER	\$10.95 \$29.95
	SPK 13 SPK-15	GROVE SOUND ENHANCER VALOR'S SUN VISOR EXTENTION SPEAKER	\$199.95 \$16.95
	OF K-15	SPLITTERS	\$10.95
	SPL-1 SPL-2	TV/FM TWO WAY SPLITTER BOX, F FEMALE UNIVERSAL SATELLITE SCPC, ICOM R7100/8500	\$2.95
	3FL-2	SWITCHES	\$64.95
	SWC-1	DAIWA COAXIAL TWO-WAY SWITCH	\$25.95
	TST-1	TRIFIELD METERS	\$110.05
	TST-2	TRIFIELD NATURAL EM METER	\$119.95 \$199.95
	TOL-1		
	TOL-1	LEATHERMAN POCKET TOOL W/LEATHER BELT CASE LEATHERMAN TOOL ADAPTOR FOR TOL-1	\$39.95 \$24.95
	M/D 4	WHITE PAPERS BY LARRY MAGNE	
	WP-1 WP-2	ICOM -R71A ICOM-R9000	\$5.95 \$5.95
	WP-3 WP-4	KENWOOD R-5000 SONY ICF-2010	\$5.95 \$5.95
	WP-6	FRG-100	\$5.95
	WP-7 WP-9	LOWE HF-150 HOW TO INTERPRET SPECIFICATIONS	\$5.95 \$5.95
	WP-10 WP-11	DRAKE SW8 OUTDOOR ANTENNAS	\$5.95 \$5.95
			\$0.90

## BOOKS (ALL LATEST EDITIONS)

## (See some of our best selling books at right)

(000	senire of our west sening wooks at hig	
BOK-30	ANTIQUE RADIOS, MARTY & SUE BUNIS (COL)	\$18.95
BOK-87-18	ARRL ANTENNA HANDBOOK (ANT-A)	\$29.95
BOK58-98	1998 ARRL HANDBOOK (GEN-A)	\$32.00
BOK-32	ARRL RADIO FREQUENCY INTERFERENCE HANDBOOK (GEN-A)	\$17.95
BOK-103	ARRL REPEATER DIRECTORY (FRQ-SCN)	\$8.00
BOK-35	COLLECTOR'S GUIDE TRANSISTOR RADIOS, M. & S. BUNIS (COL)	\$15.95
BOK-72	COMMUNICATIONS RCVRS VACUUM TUBE ERA, E. RHOADS (COL)	\$19.95
BOK-4	CONFIDENTIAL FREQUENCY LIST, GEOFF HALLIGEY (SWL/FRQ)	\$24.95
BOK-37	CRUISER'S RADIO GUIDE. ROGER KRAUTKREMER, KOYY (FRQ)	\$19.95
BOK-38	CRYSTAL SET PROJECTS, PHILLIP N. ANDERSON (GEN-B)	\$14.95
BOK-88	CRYSTAL SETS (VOLUME V), PHILLIP N. ANDERSON (GEN-B)	\$9.95
BOK-1	FEDERAL FREQUENCY ASSIGNMENT MASTERFILE (FRQ)	\$24.95
BOK-64	FM ATLAS, BRUCE ELVING (FRQ)	\$14.95
BOK-81	FREQ & INTELLIGENCE DIRECTORY, JAY HARRIS (FRQ-GEN)	\$19.95
BOK-36	GPS MANUAL, PRINC & APPS ,S. DYE & F. BAYLIN (SAT-A)	\$39.95
BOK-13	GUIDE TO SURVIVAL COMMUNICATIONS (GEN)	\$19.95
BOK-54	GUIDE TO UTILITIES, JOERG KLINGENFUSS (SWL/FRQ)	\$39.95
BOK-95	INSTALL AIM & REPAIR YOUR SAT. SYST., F. BAYLIN (SAT-A)	\$9.95
BOK-34	KLINGENFUSS 97 SW FREQ. DIR., JOERG KLINGENFUSS (SWL/FRQ)	\$36.95
BOK-53-97	M-STREET JOURNAL, ROBERT UNMACHT, ED. (FRQ-AM/FM)	\$48.95
BOK-78	MASTER FREQUENCY FILE, J. TUNNELL & R. KELTY (SCN/FRQ)	\$29.95
BOK-96	MINIATURE SATELLITE DISHES, FRANK BAYLIN (SAT-GEN)	\$19.95
BOK-63	MONITOR AMERICA, RICHARD BARNETT (SCN/FRQ)	\$29.95
BOK-6	3D OFFICIAL AERONAUT. FREQ DIR, ROBERT A. COBURN (FRQ)	\$21.95
BOK-18	1998 PASSPORT TO WORLD BAND RADIO, LARRY MAGNE SWL	\$19.95
BOK71	PHILCO RADIO'S 1928 - 1942, MICHAEL PROSISE (COL)	\$29.95
BOK-47	PIRATE RADIO, ANDREW YODER (SWL)	\$29.95
BOK-21-29	POLICE CALL PLUS (SPECIFY STATE), GENE HUGHES, 1998 (FRQ)	\$12.95
BOK-50	RADIO MONITORING, J. (SKIP) AREY (GEN-B)	\$19.95
BOK-33	RADIO ON THE ROAD, WILLIAM HUTCHINGS (FRQ)	\$14.95
BOK-65	RADIOS BY HALLICRAFTERS, CHUCK DACHIS (COL)	\$29.95
BOK-31	RADIO'S FIRST 75 YEARS, B. ERIC RHOADS (COL)	\$39.95
BOK-48	RAILROAD RADIO FREQUENCIES, STURM & LANDGRAF (SCN)	\$16.95
BOK-74	RECEIVING ANTENNA HANDBOOK, JOE CARR (ANT/SWL)	\$19.95
BOK-85	SATELLITE EXPERIMENTER'S HDBK, MARTIN DAVIDOFF (SAT-A)	\$19.95
BOK-2	SCANNER MOD. HANDBOOK VOLUME I, BILL CHEEK (SCN-A)	\$17.95
BOK-2V	SCANNER MOD. HANDBOOK, VOLUME II, BILL CHEEK (SCN-A)	\$17.95
BOK-77	SCANNERS & SECRET FREQUENCIES, HENRY L. EISENSON (SCN-B)	\$19.95
BOK-69	SW RADIO LISTENER'S GUIDE, ANITA LOUISE MC CORMICK (SWL)	\$11.95
BOK-59	SHORTWAVE RECEIVERS PAST & PRESENT, FRED OSTERMAN (COL)	\$24.95
BOK-97	SPECTRUM GUIDE, BENNETT Z. KOBB (FRQ-GEN)	\$29.95
BOK-8	TOP SECRET REGISTRY OF U.S. GOVT. RADIO FREQUENCIES (FRQ)	\$21.95
BOK-75	TRAFFIC RADAR HANDBOOK, DON SAWICKI (GEN)	\$14.95
BOK-83	ULTIMATE SCANNER (MODIFICATIONS), BILL CHEEK (SCN-A)	\$29.95
BOK-62	ULTIMATE SPY BOOK, KEITH MELTON (COL)	\$29.95
BOK-108	VISUAL DICTIONARY OF SPECIAL MIITARY FORCES (COL)	\$16.95
BOK-56	WEATHER SATELLITE HANDBOOK, RALPH TAGGART (SAT-A)	\$19.95
BOK-3	1998 WORLD RADIO TV HANDBOOK (SWL/FRQ)	\$24.95
BOK-86	WORLDWIDE AERONAUTICAL COM., R. EVANS (FRQ/SWL)	\$19.95
BOK-102B	ZENITH RADIO, THE EARLY YEARS, H. CONES & J. BRYANT (COL)	\$29.95
BOK-102	ZENITH TRANSOCEANIC ROYALTY, H. CONES & J. BRYANT (COL)	\$24.95

 Subject Codes for Books:
 Intended Readership Levels:

 SWL—Shortwave
 A—Advanced

 SCN—Scanners
 B—Basic

 ANT—Antennas
 COL—Collectors

 FRQ—Frequency Directory
 GEN—General Interest

 SAT—Satellite
 SAT—Satellite

60/N • GROVE BUYERS GUIDE

UPS Second Day Air at Ground Rates on ALL PRODUCTS!

## BOOKS



World Radio TV Handbook. Shows what's on the airwaves anywhere in the world at any time, country listings of long, medium, and shortwave stations by frequency, time and language. Also, an hour-by-hour guide to broadcasts in English, a survey of high-frequency broadcasting reception conditions for the year

and much more. Order BOK 3-98, only \$24.95.

#### ••••••



1998 Guide to Utility Radio Stations, *by Joerg Klingenfuss*. This 16th edition covers worldwide non-broadcast radio services on shortwave: aero, diplo, maritime, meteo, military, police, press, and telecom. Lists just about everything: abbreviations, addresses, call signs, codes, explanations,

frequency band plans, meteofax, NWTEX, and press schedules, modulation types, all Q and Z codes, and much more. **Order BOK 54, only \$39.95**.

SFT 3 - CD ROM (1998 edition) - \$34.95



Federal Frequency Assignment Master File, Sixth Edition. Provides the most comprehensive look at federal government frequencies in print. No matter where you're located, you'll hear many of these frequencies in use. Alphabetized by department and agency and their locations, then

listed in frequency order, this compendium is the most authoritative reference for armchair monitoring of "forbidden" frequencies we've ever seen. Order BOK 1, only \$24.95.

#### ................



#### Passport to World Band Radio, 1998, Edited by Lawrence

Magne. Over 500 pages, features a listener's program guide, arranged both by frequency (2-26 MHz) and easy-to-follow time chart. Listings show transmitter output power, language, favored listening times

or North America, and program contents. Reviews of the most popular shortwave receivers and listening accessories. Special alphabetized section of station addresses, contact personnel, phone/fax numbers.**Order BOK 18-98, only \$19.95**.



Guide to Emergency Survival Communications, by Dave Ingram. This new release outlines the communications systems which can be monitored in time of need. Outlines in depth how to choose and build your communications post, including emergency

GROVE

power sources. Considerable detail is given to choosing amateur radio gear, shortwave receivers, scanners, antennas, and to signal propagation characteristics of various frequency ranges, as well as the users of various scanner bands. Order BOK 13, only \$19.95.

#### 



Radios by Hallicrafters, by Chuck Dachis. Now long gone, no manufacturer inspired the awe of shortwave hobbyists and hams as did Hallicrafters, the grand masters of communications receivers of the vacuum tube era. Containing over

1000 photos of Hallicrafters receivers, transmitters, TVs, accessories and literature, this new, informative directory includes descriptions of every known model made by allicrafters, including dates, accessories and pricing. **Order BOK 65, only \$29.95**.

Based upon the Supreme Court rulings of McLeod vs. Dillworth (1944), Bellas Hess (1967) and the proposed Brooks legislation (H.R. 2230), effective September 1, 1990, Grove Enterprises will no longer collect sales or use taxes apparently invalidly levied by states against residents when they purchase from us in North Carolina. We have neither economic presence nor nexus in these states as established by the U.S. Supreme Court.

## To Speed Your Order, Follow These Simple Steps:

**Postal Orders**: Include the product name or description, catalog number, price, shipping charge, your name, shipping address (or billing address if different), shipping method, and payment method. Include a check, money order or credit card number (Mastercard, Visa, Discover Card), expiration date and issuing bank. C.O.D. is an additional \$5.50 per package, available UPS ground rate only, payable upon delivery by cash, certified check or money order. Mail your order to Grove Enterprises, PO Box 98, Brasstown, NC 28902. Please send no cash or stamps. **E-Mail Orders**: Be prepared with the information requested above and send it to: order@grove.net.

**Phone Orders:** Be prepared with the information requested above and call tollfree: (800) 438-8155; outside the U.S. and Canada call (704) 837-9200 (no collect calls please). Office hours for phone orders are 8am.-5:30pm Mon.-Fri. **Fax Orders:** Prepare the information requested above and fax it to: (704) 837-2216. Available 24 hours per day.

**U.S. Shipping and Delivery:** Unless you are notified of a delay, all parcels are shipped within one working day upon receipt of your order to the 50 United States by UPS 2nd Day Air. Compute 2nd Day UPS charges in US based on total order amount as follows: \$1-\$99, add \$5.50 shipping; \$100-\$499, add \$9.50; \$500-\$999, add \$15.50; \$1000-and up, add \$19.50. (NOTE: special shipping rates apply to these antennas: ANT 1 and ANT 7; Please see

details below.) UPS Next Day Air is available at additional cost. Express and Priority Mail are also available; contact us for charges.

U.S.Postal Service delivery is typically within 10 days of shipment. If you do not receive your parcel by the end of this time frame, call us to put a tracer on your order.

Purchase Orders: Written purchase orders are accepted from city, state and federal agencies and institutions. Terms are net 10 days, with an additional 1-1/2% per month service charge beyond 10 days.

**Foreign Shipments:** Place your order as described above, contacting us for shipping costs. Payment is expected by International Money Order or a bank draft drawn in U.S. currency drawn on a U.S. bank. Post Office insurance does not apply to some countries and we do not assume any responsibility for losses beyond proof of shipment. No CODs accepted from APOs, FPOs or addresses outside the U.S.A.

**Return Policy:** Items may be returned within 30 days of original shipment for credit against future purchases or a refund (less shipping charges). **IMPORTANT:** To return an item, call toll-free 1-800-438-8155 and ask the customer service representative for a **return authorization number** which must be printed on the returned package. Items returned without an RA number will be assessed a restocking fee based on the invoice value. Returned items not in original condition will be assessed a refurbishing charge.

## Grove's simplified shipping/handling charges

Please add the appropriate shipping charge shown below to your product total on the order form (next page). We ship by UPS 2nd Day Air unless otherwise requested. Non-US orders, please call for shipping costs.

Total Order	\$1-\$99	\$100-\$499	\$500-\$999	\$1000 and up
Shipping Charges	\$5.50	\$9.50	\$15.50	\$19.50

*NOTE:* Due to their bulk, some antennas cost more to ship than other products. After you have calculated your total order including shipping charge, please add the following additional shipping cost for any antenna listed below:

ANT 4, 5, 9, 13,	15, 24 and 30	add \$5.50
ANT 1, 7 and 31		add \$11.00

Order Line and Product Support Info.: 1-800-438-8155

## Order Blank SOURCE CODE: BG0498

Is this an address change? \_\_\_\_\_Yes!

If this is your first order, where did you hear about Grove Enterprises?

Shipping Address:	Billing Address:
NAME:	NAME:
STREET ADDRESS:	STREET ADDRESS:
CITY STATEZIP DAYTIME PHONE: (Area Code)	CITYSTATEZIP HOME PHONE: (Area Code)

\_ No!

**Method:** 

Payment Personal checks subject to verification. CHECK MONEY ORDER □ MASTERCARD U VISA DISCOVER CARD

## **Shipping Method:**

UPS 2ND DAY **UPS NEXT DAY** 

US PRIORITY/FIRST CLASS MAIL

Product	Stock #	Quantity	Price	TOTAL
Customer Service: If you are confused about what equipment to	o order, call Sue	or Chanel at 704	837-7081, 8:00-5:	30 M-F EST
				(
ADD SHIPPING CHARGES FROM PREVIOUS PAGE TO PRODUCT TOTAL				-
ADD EXTRA SHIPPING CHARGE FOR ANTENNAS (SEE PAGE "O")				
Satellite Times or Monitoring Times magazine subscription		vears	(see below)*	

\* 6-month subscription to Monitoring Times or Satellite Times, \$12.95; 1 year, \$23.95; 2 years, \$45.95; 3 years, \$67.95; Canadian surface, one year \$36.50; Foreign surface, 1 year \$55.45; Foreign air mail, 1 year \$85.95.

**GRAND TOTAL**, products plus shipping \$

NC Residents add 6% Sales Tax

TOTAL ENCLOSED

## **Credit Card Orders:**

Card Number:	 
Exp Date:	
Signature:	

Mail order to: Grove Enterprises; P.O. Box 98, 7540 Hwy. 64 West, Brasstown, NC 28902 Phone: (800) 438-8155; (704) 837-920 FAX (704) 837-2216; Online at www.grove.net/~grove; E-mail: order€

S

ŝ

## **GROVE ENTERPRISES**

P.O. Box 98, 7540 Highway 64 West Brasstown, N.C. 28902-0098

Address Correction Requested

**BULK RA** U.S. POSTA. PAID QUEBECOR PRINTERS NASHVILLE, TN



Classified payload frown for the National Reconnaissance Office and reportedly a follow-on to the Satellite Data System data relay satellites, used to relay intelligence gathered from reconnaissance satellites: the name Capricorn has been equated with this mission. Alternatively, the satellite might be related to the Cobra Brass payload, an infra-red, early warning satellite technology experiment. No orbital data have been issued for this mission. Launched from Cape Canaveral using an Atlas-2A.

## **Updates for Previous Launches**

International Comment

Designation	Comment
1981-119A	INTELSAT 503 was maneuvered off-station over 156-157 deg E approximately Jan 19, 1998.
1982-097A	The two-line orbital elements suggest that INTELSAT 505 was
-	maneuvered from $\sim$ 75 deg E to $\sim$ 71 deg E during the first half of January 1998.
1983-059B	Anik C2 was maneuvered off-station over 245 deg E to a retirement orbit approximately Jan 7, 1998. Add the following retirement orbit: 1998 Jan 7.88 4.93 deg 1,452.73 minutes 35,935 km 36.289 km
1985-055A	INTELSAT 511 was maneuvered off-station over 179 deg E Sep 5, 1997, and has been drifting since that date.
1987-029A	Palapa B2P was maneuvered off-station over 140-141 deg E approximately Jan 18, 1998.
1987-100A	Raduga 21 performed its last station-keeping maneuver Sep 30, 1997, over 190 deg E and has now drifted off-station: it seems probable that the satellite is no longer operational.
1989-020A	After drifting since October 1997, JCSat 1 was relocated over ~110 deg E during January 1998.
1989-027A	TELE-X was maneuvered off-station over 5 deg E and appears to
	have entered a retirement orbit. Add the following orbital data: 1998 Jan 22.80 0.81 deg 1,451.10 minutes 36,068 km
	36,091 km
1991-018A	METEOSAT 5 was maneuvered off-station over 350 deg E approximately Jan 18, 1998.
1992-010B	ARABSAT 1C was relocated over 55 deg E approximately Jan 11, 1998.
1992-044A	The weekly Satellite Situation Report dated January 30, 1998, carried a decay notice for GEOTAIL, indicating a decay date of Oct
	19, 1992. It is not clear whether this is a real decay date or whether it is a USSPACECOM "administrative decay" and in reality the satellite is still in orbit.
19 <mark>96-008A</mark>	NEAR performed an Earth fly-by at an altitude of 530 km Jan 23, 1998 at 0723 UTC.
199 <mark>6-021</mark> A	The two-line orbital elements continue to show Astra 1F in a drift orbit with a period of 1,435.1 minutes and with a longitude in
	excess of 40 deg E. However, a telephone call to SES in Luxem-
	bourg (the satellite operator) has confirmed that the satellite is still
	located over 19 deg E, and therefore USSPACECOM must be
1997-027A	tracking something else and assigning the data to Astra 1F in error. INSAT 2D suffered serious power supply problems, resulting the
1337 0214	loss of its Earth lock Oct 4, 1997, and the satellite had to be
	abandoned. The last set of two-lines showing the satellite on station
	over ~73 deg E were issued for Nov 22, 1997, and the next set of data to be issued (in January 1998) showed that the satellite had
	been maneuvered out of geosynchronous orbit: the date of the
	maneuver is not known. Add the following retirement orbit:
	1998 Jan 15.82 0.30 deg 1,374.22 minutes 33,155 km 35,978 km
1997-069E	Iridium 38 has not maneuvered to the operational orbit with a period of about 100.4 minutes, but during January 1998 the orbit
	appears to have been slightly adjusted downwards: 1998 Jan 1.19 86.42 deg 100.24 minutes 768 km 772 km
	772 km 1998 Jan 8.64 86.42 deg 100.18 minutes 763 km 771 km
1997-071B	Add the following orbital data for Cakrawarta 1:
	1998 Jan 10.50 0.12 deg 1,436.03 minutes 35,776 km

	35,794 km		
	The satellite is located over 108 deg E.		
1997-075A	JCSat 5 was maneuvered off-station over 139 deg E approximately		
	Jan 4, 1998.		
1997-076A	Astra 1G reached its operational longitude of 19 deg E in late		
	December 1997.		
1997-078A	Galaxy 8I was maneuvered off-station over 280 deg E Jan 27, 1997.		
1997-081A	Progress M37 undocked from the rear (-X) port of the Mir complex		
	Jan 30, 1998, at 1253 UTC.		
1997-082E	Add the following orbital data for Iridium 49:		
TOOT OOLL	1998 Jan 9.64 86.40 deg 100.40 minutes 777 km		
	778 km		
1997-083A	INTELSAT 804 was briefly stationed over ~46 deg E during Jan 16-		
	22, 1998, and was finally stationed over its operational longitude of		
	64 deg E Feb 1, 1998.		
	0100921001,1000		

## Galileo Encounters With Jovian Satellites

The following is an updated list of the encounters between the Galileo Jupiter orbiter (1989-084B) and the Jovian satellites following the spacecraft's entry into Jovian orbit. Both completed and future encounters are listed. The data are based upon material available for the Jet Propulsion Laboratory's World Wide Web site.

Encounter Date/Time (UTC)	Satellite	Distance
Jun 27, 1996/0629	Ganymede	835 km
Sep 6, 1996/1900	Ganymede	262 km
Nov 4, 1996/1334	Callisto	1,118 km
Dec 19, 1996/0653	Europa	698 km
Feb 20, 1997/1703	Europa	587 km
Apr 5, 1997/0710	Ganymede	3,095 km
May 7, 1997/1557	Ganymede	1,596 km
Jun 25, 1997/1348	Callisto	415 km
Sep 17, 1997/0019	Callisto	538 km
Nov 6, 1997/2032	Europa	2,042 km
Dec 16, 1997/1205	Europa	200 km
Feb 10, 1998/1757	Europa	3,562 km
Mar 29, 1998/1323	Europa	1,649 km
May 31, 1998/2112	Europa	2, <mark>521 km</mark>
Jul 21, 1998/0507	Europa	1,837 km
Sep 26, 1998/0350	Europa	3,598 km
Nov 22, 1998/1147	Europa	2,281 km
Feb 1, 1999/0210	Europa	1,495 km
May 5, 1999/1406	Callisto	1,311 km
Jun 30, 1999/0746	Callisto	1,050 km
Aug 14, 1999/0839	Callisto	2,288 km
Sep 16, 1999/1735	Callisto	1,053 km
Oct 11, 1999/0436	lo	500 km
Nov 26, 1999/0400	lo	300 km

## Orbital Data for Mars Global Surveyor

The following list continues the one prevously published in *Satellite Times*: orbital data are shown for every fifth day. The data are derived from material available on the Jet Propulsion Laboratory's World Wide Web site.

1997 Dec 21.44	93.47 deg1,682.70 minutes	112 km	37,652 km
1997 Dec 26.02	93.47 deg1,613.68 minutes	110 km	36,427 km
1997 Dec 31.49	93.43 deg1,547.91 minutes	109 km	35,242 km
1998 Jan 5.74	93.53 deg1,473.69 minutes	107 km	33,886 km
1998 Jan 10.72	93.61 deg1,401.62 minutes	108 km	32,544 km
1998 Jan 15.48	93.58 deg1,333.33 minutes	107 km	31,253 km
1998 Jan 20.91	93.60 deg1,274.99 minutes	106 km	30,133 km
1998 Jan 25.24	93.58 deg1,220.26 minutes	106 km	29,066 km
1998 Jan 30.21	93.59 deg1,160.84 minutes	105 km	27,889 km
1998 Feb 4.73	93.60 deg1,111.35 minutes	105 km	26,893 km



By Ken Reitz, KS4ZR KS4ZR@compuserve.com

## It's Spring Tune-Up Time!

S atellite television technology is fascinating, and in the showroom everything runs like a Swiss watch. But, like a car, you need to do routine maintenance to keep your system running like new. If you installed a satellite TV system last summer, now is a good time to think about doing a tune-up.

Throughout the course of a year the four seasons can really take a toll on a satellite system. With heavy snow, driving rains, wind and the busy activities of all the little creatures of the wild, you may not be getting all the signal you used to from your system. Small dish digital systems are less likely to need much attention, but some of the spring cleaning tips still apply.

Each region of the country is prone to weather peculiarities. In the southern regions it'soften the heavy winds and rains which can have a detrimental effect on your viewing. In the northit's the weighty business of snow, the freezing and thawing of the ground, and late winter winds which can create problems. The effect of all this meteorological activity is to loosen up your installation just enough to affect your reception quality.

## Where's the Problem?

Day by day the signal from your dish appears to be the same. Unless there's a specific event, like someone backing into your dish or someone else cutting the LNB cable (who *are* these neighbors anyway?!), slow degradation of the signal is not noticeable. Sometimes what looks like an ailing LNB may actually be a dish alignment problem. What appears to be your receiver's memory going south may actually be a loose dish mount. Here's what to look for.

## Mounting Pole

In northern climates the spring thaw causes the ground to heave. Mounting poles which are not properly installed may tilt slightly through this process. To find out if your mount is still plumb, (straight up and down) place a three foot level on the pole and check that the bubble in the level is between the marks. Do this in three places around the pole. If it is out in any direction adjustments will have to be made.

In southern climates saturation rains may loosen the soil around the pole and cause it to tilt. Installations which were improperly done will suffer the most. The mount pole must be at least schedule 40 thickness, the hole for the mounting pole must be at least 4 feet deep and have at least three 80 pound bags of concrete around it. This may sound like over-kill but you'd like this to be a permanent installation.

## Polar Mount

The dish is attached to the polar mount which sits on top of the mounting pole. Usually there are two or three large hexhead bolts which keep the mount from turning on the pole. This is the way the north/south alignment is secured on your dish. If all three of these bolts aren't tight, it's possible that your dish may be able to rotate just a little on the mounting pole.

The edge of the dish is like a huge lever and it takes no strength at all to rotate the whole assembly on the mounting pole. This is exactly what happens in those very strong wind storms we all tend to experience in March.

When you first do an installation, take a felt marker and draw a line across the bottom of the mount and onto the pole. Periodically check this mark. If the two don't match up, your dish has drifted on the pole.

## Actuator Arm

Linear dish drives usually have two clamps which secure the drive to the mount. A threaded gimbal bolt usually attaches to the dish itself. This is how the dish is moved. When dc power is applied to the motor, it turns a screw which pushes the arm out of the tube. Since the tube is firmly attached to the mount and the arm is firmly attached to the dish, the whole dish pivots on two sets of bearings and moves east and west.

But, if the clamps are loose, or the gimbal bolt is not tight, there may be some play in the dish which will cause it to be slightly off each satellite. The on-screen result will be "tearing" in the whites, "noise" in the bright colors, or "sparklies" in the blacks.

To determine if there's any slop in your actuator or mount, stand in front of the dish and place your hands on the bottom rim. Try to rock the dish from side to side. There shouldn't be any movement. If there is, track down the loose fittings and tighten them all.

## Feed Horn

If your feed horn is attached to your dish with a tripod or quad-leg mount there should be little reason for anything to get loose. Buttonhook designed feed horn supports are another matter entirely. Check to see that the feed horn is actually over the center of the dish, that the face of the feed

horn is parallel with the bottom of the dish. Professional installers have tools for doing just this, but you can do the same with a tape measure.

Next, check to see that the throat of the feed horn still has its plastic cover. If not, get a replacement. This is important, because it keeps wasps, spiders and other creepy things out of the throat and away from the probe which is the actual satellite antenna. Any insect presence in the feed horn such as wasp nests and spider webs can create interference to microwave signals. The throat cover prevents that problem.

Moisture is the greatest enemy of microwaves. To inspect your cables for moisture, turn the power to the system off, unscrew the cable to the LNB. Check the connection for corrosion or moisture. The bare copper should be bright. If it isn't you may scour it lightly with a fine emery cloth and blow out the dust. If there is any sign of moisture inside the fixture dry it off entirely and screw the connector back on. Cover the connection with Coax-Seal (available from Radio Shack).

You may want to unbolt the LNB from the feed horn and examine the wave guide. There must be a rubber gasket around the flange of the LNB. This makes the connection water proof. If there is any moisture in the wave guide, you've got a leak which will seriously degrade your picture.

As to feed horn protective covers: this is a matter of debate among installers. Some swear by them and install them as a matter of course. Other installers intentionally leave them off believing that the excess heat built up inside the cover prevents the circuitry in the LNB from running as cool as it should. Over the years I've used both and haven't noticed an advantage either way. I do know that removing the covers during maintenance and repairs is an extra burden.

#### **Peaking Your Dish**

There are several ways to "fine tune" or "peak" your system. One is to haul an extension cord, your receiver and a TV set out to the dish site. Now, with a 10 or 12 foot length of RG/6 with cable connectors attached, remove the system coax from the LNB and attach the short length to the LNB and the receiver. With everything connected, turn on the power and make adjustments watching the picture on the TV. This is a tough job on a sunny day. Consider placing the TV set in a box on its side to make the picture more visible.

Aless involved way is to use a small signal meter in line between the LNB and the system coax. This allows you make adjustment while watching the needle on the meter. Any increase in signal strength is good and any decrease is bad.

Another way is to have an accomplice inside while both of you chat back and forth on hands-free, voice operated (VOX), 47 MHz handi-talkies. This system has many drawbacks including getting such subjective comments as "Oops! Too far, now go back a bit...that's better, but not as good..." Skyvision sells a number of peaking and installation tools through their mail order service (800-543-3025).

## The Nature of Interference

One of the biggest sources of interference in satellite signals is from blockage by trees or shrubs. Such natural shields grow slowly and you may not appreciate that the little tree on your neighbor's property has now grown up and is blocking the last three satellites to the west. Many people planted shrubs around their dish to give it a little camouflage. In some cases these shrubs are now above the rim of the dish and cutting down on the signal area. It's time to get out the clippers and do a little trimming.

Another powerful source of interference is man-made and directly related to long distance phone service providers. These sources are the tall microwave towers one sees dotting the landscape. They operate near C-band frequencies and thus create an "out of phase" signal source which gets into your feed horn to disrupt the "in phase" signals from the satellite at which your dish is aimed. The result is that, on certain channels, the signal barely gets above the noise threshold of your receiver, while all the other channels remain perfect. This type of interference is known as "terrestrial interference," often referred to as "TI."

Getting rid of TI is an ordeal. There are microwave filters which can be added at the feed horn to "trap" the out-of-phase signals. These are usually very expensive. Another technique is to build fences of fine, metal hardware cloth to the side of the dish from which the offending signal is emanating. This can be done with 2x2 frames nailed to 4x4 posts in the ground. The key is to have small enough mesh in the hardware cloth to stop C-band wavelengths from getting through. TI is not a problem at Ku-band because the long distance services don't use those frequencies. Oddly, the best solution, and certainly the easiest, is to use the internal TI filtering available in many satellite receivers. This system is usually comprised of a button on the remote control, labeled "TI on/off." Engaging the button narrows the bandwidth of the receiver and, in mild cases of TI, gets rid of the problem. Another receiver solution is to use the video fine tuning and shift the center frequency of a particular channel. This problem will continue until all long distance service is carried on fiber optic cable.

Above all, don't try peaking your dish during the periods of solar outages which occur at the fall and spring equinoxes. This is when the sun is lined up directly behind all the satellites in the Clarke Belt as it makes its way through the day. If the sun is behind the satellite on which you are trying to peak your dish, you will think you're doing everything wrong when it's really the massive RF power of the sun taking over your receiver.

It's not just weather that can be the source of weak signals. Some satellite dealers do a poor job of installation. By spending a little time doing minor adjustments you will be amazed at the extra signal strength you can gain. This extra gain will pay big dividends when you are trying to tune in weak Intelsat satellites, Mexico's Morelos or Solidaridad satellites, or picking up very narrowband transmissions such as those used in Single Channel Per Carrier (SCPC) signals.





By Doug Jessop

## News from NATPE

s promised in last month's issue of *Satellite Times*, here is a sneak peak at what will be gracing the airwaves in the coming months. Every year the annual dance between television programming executives and the people that produce and market the shows meet at the National Association of Television Programming Executives NATPE) convention. The offerings from year to year vary from "more of the same," regurgitated drivel and the occasional gem.

Talk shows continue to dominate the crop of syndicated show. With the success of *Rosie O'Donnell* 

(Monday-Friday G9 tr 22 at 10 a.m. and T5 tr 24 at 12 p.m.) and *Live with Regis and Kathie Lee*, the kinder and gentler talk show is back with *Donny & Marie*. Yes, the same Donny and Marie you remember from the 70's. Except for the fact that Donny ticked off Rosie on national television, this show is being very well received by the broadcasting community and is considered the show most likely to succeed.

Comedy veterans moving to the talk show circuit seem to be the "in" thing this season with both Roseanne and Howie Mandel joining the talk show fray.

It seems that viewers just can't help looking at a train wreck. Recently, *The Jerry Springer Show* (Monday-Friday G4 tr 21 at 6 a.m.) surpassed perennial talk show queen of the hill Oprah Winfrey (Monday-Friday T5 tr 16 at 10 a.m. and G4 tr 12 at 4 p.m.) for the first time in the all important ratings.

Sally Jessy Raphael (G4 tr 22 Monday-Friday 12:30 p.m.) aired its 3,500th episode recently, making the program, in its 15th season, TV's longest-running nationally syndicated talk show.

Game shows are back with a vengeance. Wheel of Fortune's (Monday-Friday T5 tr 16 at 12 p.m. and Thursday G4 tr 22 at 9:30 a.m.) audience hasn't really grown over the years,



Donnie and Marie Osmond. unless you count the average age of their viewer. Distributor, KingWorld has the goal of jazzing up the show with various road trips around the country. Can I buya vowel?!

Hollywood Squares is on the "A" list for new game shows. At press time, Whoopi Goldberg had been confirmed as the all important center square celebrity for the updated classic.

In the continued wave of nostalgia, UPN (noted on Galaxy 4 in the past) has purchased the rights to *The Love Boat* and are in

> the process of updating the show with a new production that has the Captain as a recently divorced man with a teenage son. Just wait for the testosterone to run amok on this show. Where is Julie when you need her? Apparently, UPN also made a run at getting the rights to redo *Fantasy Island*, but was outbid by ABC.

> Hormone driven dating shows are still around with the likes of *Love Connection, Change of Heart, Dating Game/Newlywed Hour* (Monday-Friday T5 tr 16 at 11 a.m. and T5 tr 24 at 4 p.m.)

Judge Wapner, where are you...? In addition to the *Judge Judy* (Mon-



Scene from The Dating Game.

day-Friday G4 tr 14 at 7:30 a.m. and 2:30 p.m.) show, District Court Judge Mills Lane is getting in the ring (pun intended; Lane also happens to be the same guy that was the boxing referee that stopped the infamous ear biting fight with Mike Tyson). The show is touting a *Court Cam* where a camera crew will go to the scene of each conflict and bring back footage relevant to the case. Producers of the show also plan to visit with Judge Lane in chambers after the verdict is announced to get an idea as to what guided him to his decision.

For sci-fi/fantasy fans, it appears that The Highlander (G4 tr 21 Saturday at 10 a.m. and Wednesday at 8 a.m.) is passing on the sword to a newimmortal. She is being billed as "a beautiful and ageless warrior on a quest to rid the world of evil." Highlander: The Raven appears to be taking a page out of the Hercules and spin-off Xena playbook. Xena which was originally a small walk on part in Hercules now outperforms Hercules in the national ratings.

A number of new shows fall into the "don't look now category." Pamela Lee is back and "ready for action" with new show entitled *VIP* ... uhh, yea, right. *Forgive or Forget*, a feel good show that gets people together to try and patch things up. *The Crow: Stairway to Heaven* tries to capitalize on the rather dark movies.

Boomer Esiason has accepted an offer by ABC Sports to replace Frank Gifford in the broadcast booth for *Monday Night Football* (W1 tr 10, S4 tr 8, and C1 tr 2). The network would not comment on negotiations with Esiason, which are ongoing, but said that Gifford is moving from the broadcast booth to pregame host to spend more time with his family.

NBC Entertainment President Warren Littlefield announced that the network's police drama, *Homicide: Life on the Street* (W1 tr 6, S4 tr 6, C1 tr 8/14 and various Ku-band transponders on W1) has been renewed for the 1998-99 season. Tom Fontana, who has received critical praise for hiswork on HBO's prison drama Oz, will continue to produce *Homicide.* 

Citing undefined "personal issues" facing Grace Under Fire (G4 tr 5 Monday at 3 p.m.and W1 tr 10, S4 tr 8, C1 tr 2) star Brett Butler, the ABC sitcom halted production for the second time this season. Producers Carsey-Werner said that the show will hopefully "resume production at some point in



Pamela Lee Anderson.



Host Pat Bullard of the Love Connection.

the near future." Sources are saying that this flare-up may mark the beginning of the end for the show, which has been sputtering in the ratings for their fifth season. "Grace's" two-year contract with ABC runs out this year and the two production stops may not bode well for the show.

Syndicator King World has inked a deal with crime author Nicholas Pileggi, who collaborated with Martin Scorsese on the movies *Goodfellas* and *Casino*. Under the agreement, Pileggi and producer Ken Solarz will write the first two scripts of *Murder Inc.*, King World's first one-hour dramatic series.

The cast of NBC's *Friends* (W1 tr 6, S4 tr 6, C1 tr 8/14 and various Ku-band transponders on W1), less pregnant member Lisa Kudrow, jumped over the pond and taped an episode in London. The episode, scheduled to air in May, will have David Schwimmer's character, Ross, meet a woman from England and then go to visit her. Co-producer David Bright said a wedding may be in the picture but no one is "positive about that."

*ER*'s (W1 tr 6, S4 tr 6, C1 tr 8/14 and various Ku-band transponders on W1) executive producer John Wells said that its not likely George Clooney will be appearing on the popular drama after next season, when the actor's five-year contract expires."My assumption if that he probably won't be back," said Wells. "He's been fairly clear in saying that he planned to honor his original commitment, but that he wanted to pursue his feature (film) career."

FX has acquired exclusive television rights to all 241 episodes of Fox's Beverly



*Hills, 90210,* currently in its 9th season on the Fox Network (various transponders on T4/T5 and Wednesday 5 p.m. on T5 tr 9).

Fox has ordered *Hollyweird*, a pilot created by movie director Wes Craven (*Scream*, *Nightmare on Elm Street*) and television producer Shaun Cassidy (*American Gothic*). The series, targeted for next season, is about two twenty-somethings who host a cable TV program about bizarre crimes in Los Angeles.

Officials at Nick at Nite's TV Land (C3 tr 18) report that the network will air a rare *Rat Pack* concert featuring Frank Sinatra, Sammy Davis, Jr., Dean Martin and Johnny Carson on April 20. The concert was closecircuited to theaters in 1965 to benefit a halfway house in St. Louis.

By the time you get this issue of *Satellite Times* in your hot little hands, Ziff-Davis should have launched ZDTV, a 24-hour computer channel. Ziff-Davis is, of course, the computer magazine giant. Skeptics are wondering how in the world demand could be there for a channel just dedicated to computer stuff. In this writer's opinion, ZDTV is most likely at the right place at the right time. Just look at the explosive growth of the Internet and associated increased sales of computers.

## Changes at GI

NextLevel Systems, Inc.which is changing its name back to General Instrument Corporation, announced the acquisition of Fuba Communications Systems GmbH (FCS), a leading European manufacturer of high quality cable television equipment, based in Germany.

General Instrument is the world leader in analog and digital systems that provide video, audio and high-speed Internet/data services over cable and satellite television networks. GI announced that major North American cable operators expect to purchase at least 15 million of GI's advanced digital set-top devices over the next three to five years at an estimated value of US\$4.5 billion. GI's cable and satellite TV operations have approximately 7,000 employees and annual sales of approximately US \$1.8 billion. With the name change to General Instrument Corporation, the Company's ticker symbol on the New York Stock Exchange was changed to GIC from NLV.

## Loral Inks New Direct-to-Home Television Deal

Loral Space and Communications Ltd. has formed a strategic alliance with Indiabased Modi Entertainment Networks (MEN), a K.K. Modi Group company, to jointly pursue business opportunities in direct-to-home (DTH) satellite broadcasting in India.

Loral is a high-technology company that primarily concentrates on satellite manufacturing and satellite-based services. It was through its subsidiary, Space Systems/Loral, one of the leading manufacturers of the world's communications and weather satellites, that Loral recently established a joint venture with Mabuhay to provide DTH services to the Philippines.

Loral Skynet, also a subsidiary, is a leading U.S. satellite communications service provider that owns and operates the Telstar satellites. Skynet is also under contract to provide tracking, telemetry and control for Echostar's DTH satellites.



Roseanne



Howie Mandel

In addition, Loral manages and holds a 39 percent equity interest in Globalstar, the global, mobile satellite-based telephonysystem, scheduled for service initiation in late 1998. Loral also is the developer of CyberStar, a geostationary satellite-based, open protocol, digital telecommunications system that will offer a variety of low-cost, high-speed, data and telecommunications services worldwide, initially from leased Kubased satellites.

Loral recently entered into a definitive agreement to acquire Orion Network Systems Inc., a corporate data networking and satellite services company, in a transaction expected to close in the first quarter of 1998. Most recently, Loral's joint venture bid with Telefonica Autrey was selected as the winner of the auction to acquire a 75 percent stake in Satelites Mexicanos, S.A. de C.C. (SatMex). SatMex's assets consist of three operating satellites, and one under construction, along with a state-of-the-art tracking, telemetry and control site and three government concessions for orbital slots.

Sourcesfor this edition of Domestic TVRO include a variety of friends in the business as well as Broadcasting & Cable, Electronic Media, Los Angeles Times, San Francisco Chronicle, New York Daily News, New York Post and Wired. St

Doug Jessop has been in the broadcasting industry since 1979 and was the creator of the North American Satellite Guide. He can be reached at http://www.searcher.com/ STcomments.html.



Since 1969, The Radio Amateur Satellite Corp. (AMSAT), a non-profit, scientific and education oriented organization, has worked to promote amateur radio in space.

### You too, can become a part of this dynamic organization!

Receive the AMSAT Journal and know what's going

Obtain tracking and other amateur satellite related software at discount prices.

Most important, participate in exciting future amateur space endeavors into the next century!

### Join AMSAT

\$30 per year (USA), \$36 (Canada), \$45 Air Mail (Elsewhere)

Write or call for information: 850 Sligo Ave. Suite 600 Silver Spring, MD 20910 Phone: 301-589-6062 FAX: 301-608-3410

### Find your way with the new Magellan GPS 3000 or 4000!

For the outdoor enthusiast who wants more in a GPS-more memory for landmarks and routes, more navigation screens, more features like landmark messaging, map projection, sun-



rise/sunset times, moon phase and real-time plotter with more functions-the GPS 3000 and 4000 deliver it all in a 10ounce package!

While the GPS 3000 excels in marine conditions, the 4000 is a winner for land-based functions. These units enable you to establish your exact location to within 100 yards in as little as 2-1/2 minutes from a cold start (35 seconds warm start), even your altitude, and allow you to plot and track your course as well, so you can find your way back if necessary. Ideal for pinpointing campsites, fishing holes, boating, travelers, trailheads, map locations, landmarks. Selectable graphic screens assist you in tracking and plotting where you've been, where you're going, and where you ought to be going! Show distances, directions, times, speed, course corrections, latitude/longitude coordinates, all on a backlit LCD display.

ORDER GPS 4000 (above) or GPS 3000 (similar)

www.skyvision.com

\$249<sup>95</sup> ea.



# **Keep Your C-band System Running Strong**

### **BEST Values from Stryvision!**

Everything on the arc for complete variety **Digital Entertainment** Enjoy debut of new channels also available **Big Savings on Our Number One Receiver!** Often in the clear for months Wild feeds. . . Action as it happens **Dish Movers** Programming you want at a price 12" to 52" for all you can afford to pay C- and Ku-band dishes LNBs Whether you're considering your All kinds first satellite TV entertainment to heat up your picture system or looking for an upgrade Uniden Ultra 4527008 S&H \$24 Catalog Price \$255.95 **Tune-Up Kits** to your current system, Skyvision for C/Ku-band & DBS provides the best in hardware, SALE \$229.95 Programming technical support, convenience, Price good thru 4/30/98 Save 30% - 50% with Skypac low cost and service. Support Customers enjoy toll-free technical heip 1010 Frontier Drive Fergus Falls, MN 56537 Fax: 218-739-4879 Int'l: 218-739-5231 1-800-543-3025 Skyvision



By George Wood wood@rs.sr.se

# **NBC Shakes Things Up**

ost of the news on European satellites is the rapid expansion of digital packages. Virtually all the new channels and transponder switches nowadays are in the digital realm. But there are still some interesting things happening on the analog transponders.

Following the CNBC Europe/EBN merger, the new CNBC is being broadcast on both Astra and Eutelsat's Hot Bird 1. However, NBC says eventually the channel will broadcast only on Hot Bird. This leaves a prime Astra transponder free. The obvious choice-putting NBC Europe on Astra to give Rupert Murdoch's Sky One some competition-is unlikely, as NBC seems uninterested in direct-to-home distribution ofits channel. Instead, NBC has been promising to introduce new channels to Europe. The most likely possibility is the news channel msNBC. Another is a new channel, based on the network's archives of drama, comedy, and documentaries.

The merger has greatly strengthened CNBC, which has taken on several of the more popular EBN programs, such as the daily *Media Report*. However, former *Media Report* presenter Ed Mitchell has a new job, co-hosting the new *Europe Today* weekdays between 6:00 and 9:00 a.m. Central European Time (CET). This is simulcast on both CNBC and NBC Europe, and is a loose reworking of the *Today* show.

When NBC bought the failing Super Channel a few years ago and began to turn it into NBC Europe, *Today* was one of the highlights of the format, along with Jay Leno's *Tonight* show. Originally *Today* program was broadcast live (or perhaps slightly delayed) at 6:00 p.m. CET. But eventually NBC Europe shifted the program to morning of the following day, with updated newscasts from ITN in London replacing the American news from the day before.

Now, the newly fortified CNBC Europe



FIRST IN BUSINESS WORLDWIDE

has created its own *Europe Today*, using the *Today* logo (with "Europe" added), and a few news stories from NBC, but otherwise quite different from the original. It's a straight news and business news format, with co-anchors behind a desk, flanked by a shifting group of special correspondents.

Fortunately NBC hasn't lost its wits, and the original *Today* show remains in the schedule, once again returning to the afternoon via a live relay at 3:00-4:00 p.m. CET.

The CBS *Morning* program used to be relayed to Europe by Sky News, slightly delayed in the afternoons. Originally two separate half hours were carried, with a half hour of Sky News in between. For a while, the CBS feed to Sky was in the clear on Intelsat-K, complete with American commercials. Later Sky News cut CBS back to just half an hour, and now the program has regrettably vanished completely from the schedule.

What to me is the biggest loss and the worst morning TV blunder in European satellite TV is the change initiated by the BBC. The respected British broadcaster started satellite broadcasts originally as relays (fortunately in the clear) for Danish cable networks. Back then it was called BBC Europe. However, the success of CNN during the Gulf War led the BBC to launch a better organized European cable and satellite subscription channel called BBC World Service Televi-ASTR sion. This featured programs from

both the BBC 1 and 2 TV channels; the absolute highpoint for many viewers was the relay of the BBC *Breakfast News* every morning. Watching that show, with its local weather and traffic news, one felt like a tourist waking up in a London hotel room. Almost as enjoyable was the excellent evening show, BBC *Nine O'Clock News*.

But a couple of years ago the BBC split World Service Television into the clear, 24 hour news channel *BBC World* and the subscription, general entertainment *BBC* 

> Prime, with classics from the archives (making it a virtual clone of the domestic satellite station UK Gold). Along the way, both the Breakfast News and the Nine O'Clock News vanished, without a word of explanation. Sometimes trying to make a channel more international destroys its the charm and character.

European satellite broadcasting has in general been a history of a greater choice of new channels, many crossing the Atlantic from the US. The latest trend, however, has been the disturbing disappearance of several stations.

In January, Landmark Communications began closing the four European versions of The Weather Channel in English, German, Dutch, and Italian. The rival, Englishlanguage only Weather Network is considering taking over some of the European operations. Landmark has followed up by trying to sell its European Travel Channel.

Now Country Music Television Europe is ceasing broadcasts to Europe on March 31. Reports on its losses over the past two years vary between 10 and 20 million dollars, and instead CMT will concentrate on the South American market. (It's unclear what will happen to Country Music Radio, but fortunately MCE has two separate country channels among its digital audio offerings,)

The failure of a Russian rocket over Christmas has triggered a complicated shifting around of European satellites. British Sky Broadcasting was supposed to start its new digital service from the Astra 2A satellite at 28 degrees East, which was scheduled to launch in August 1997. The Russian Proton launch had already been pushed back by six months, when the failure of a Proton during the Christmas period prompted the Russians to cancel all further launches until they could find the problem. The Astra 2A launch will be in May at the earliest.

So in mid-February Luxembourg's SES moved all the transponders from Astra 1E at 19 degrees East over to the new Astra 1G satellite. Then everything on Astra 1D was switched over to Astra 1E. Now Astra 1D is moving to 28 degrees East to take the place of the delayed Astra 2A. Tests at the new location will begin in mid-March. Astra 1D will provide 18 transponders for digital transmissions in the 11.70-12.10 GHz range.

SES has confirmed the following digital transponder allocations on Astra 2A:

BSkyB	14 transponders
BBC	2 transponders
Flextech	2 transponders
Discovery	1 transponder
UKTV	1 transponder
Viacom	1 transponder
Turner Broadcasting	0.5 transponder

In addition at least 2.5 transponders will be used for multiplexing of TV, radio, and multimedia services from several other UKtargeted broadcasters. SES will permanently operate two Astra satellites at 28 degrees East. Astra 2B will launch with Ariane towards the end of the year. Together 2A and 2B will provide 56 active transponders.

Meanwhile, BSkyB has confirmed that its digital service will launch in June, but at what is being called a "modest" level. The "meaningful" launch of the 200 channel service has been pushed back to October, and Sky is promising a major pre-Christmas marketing campaign for the service. Apparently this is not so much owing to the problem with the Astra satellite as to a shortage of the new digital decoders. Because of the special British Broadcasting services, existing MPEG-2 receivers are unsuitable for the Sky package, and Sky has placed orders for its special settop boxes with Amstrad, Pace, Matsushita, and Grundig, reportedly for more than 400,000 decoders. Both Pace and Amstrad they will have "initial quantities" of decoders available in June.

Britain's Flextech (owned by TCI) may be taking on BSkyB with its own digital satellite service. According to the Observer newspaper, Flextech, which owns the rights to several BBC channels as well as the Discovery channel and UK Living, is negotiating with BSkyB to include its channels in the Sky package. But if the deal falls through, the Observer quotes sources close to the company who say Flextech may market its



own satellite package, reportedly with the backing of Microsoft and Turner Broad-casting.

Meanwhile, there's a pay-per-view rival to BSkyB's new Sky Box Office. Four UK cable operators–NTL, Diamond Cable, General Cable, and Telewest–have gotten together to launch Front Row as an alternative to Sky Box Office. This is available on satelite, but is only offered on cable to Cable and Wireless customers. Front Row is being delivered to cable headends from Sirius 2 on 12.303 GHz in encrypted MPEG-2. Comtel, another British cable company, is to start its own PPV service later this year.

Music Choice Europe, which outlasted DMX to capture the spots for radio channels on Europe's various digital satellite services, has gotten together with Sky to offer its service to

British analog viewers/listeners. If it isn't an April Fool's joke (a subscription digital service offering free analog channels?!), starting April I there will be seven MCE channels in the standard Astra Panda 1 analog stereo on various Astra transponders. There is no extra cost for the service, even though it is in the clear (which means anyone in Europe with an Astra dish should be able to tune in). Eventually there will be 60 channels of MCE on Astra 2A at 28 degrees East, as part of Sky's basic digital service.

What Satellite TV reports that Viacom's MTV and VH-1 have finalized plans to launch six new 24 hour channels, which will probably be part of BSkyB's digital service: MTV Rocks (hard rock and heavy metal), MTV Indie, MTV Ritmo (Spanish pop), VH-1 Soul (blues and soul), VH-1 Country, and VH-1 Smooth (Jazz and New Age).

Back at 19 degrees East, SES has ordered a new "Super Satellite"-Astra 1K. France's Aerospatiale will build the mon-

ster, which will be Europe's largest communicationssatellite when it's deployed by the end of the year 2000. Astra 1K will provide back-up capacity for the other Astra satellites at 19 degrees East, and will expand geographical coverage to include Central and Eastern Europe. The satellite will carry an incredible 52 Ku-band transponders, at higher power than the current Astra transponders. It will also carry additional Ka-band capacity (two transponders), backing up and extending the coverage of the upcoming Astra 1H satellite.

According to CNBC's Media Report SES plans to use the Ka-band for home users to transmit back to the satellite, making fast two-way Internet access possible. (The problem with Internet services by satellite, as introduced in Europe by SES, Eutelsat, Scandinavia's Viasat and Canal Digital, and others, is that the return path still has to occupy a telephone line, which in Europe is billed by the minute, even for local calls.)

Eutelsat and Hungarian domestic broadcaster Antenna Hungaria say they are launching Central Europe's first satellitebased Internet service this spring, as part of a new Hungarian

digital package. The platform can be used to deliver digital TV, radio, multimedia content, and corporate data, as well as Internet access.

In other digital news:


Fox Sports World has started in clear MPEG-2 on PAS-3R (43 degrees West) on 12.568 GHz (SR 7030, FEC 3/4).

A new package in clear MPEG-2 from Turner Broadcasting has opened on Astra on 12.670 GHz (SR 22000, FEC 5/6): Cartoon Network, CNN International and TNT.

The French newspaper Les Echos says Luxembourg-based CLT (which has merged with Germany's Bertelsmann) is expected to leave the TPS digital satellite venture and join rival Canal

Plus. There have been suggestions that TPS and Canal Plus could merge, but this has





INTELSAT

been blocked by TF1, the main partner in TPS.

There's been an improvement is subscription sales for Germany's DF-1 (ironically, after the European Commission sought to block DF-1's merger with rival Premiere, which would bring about Germany's desparately needed unification of digital TV standards). The Kirch digital package's Wolfram Winter says there are now nearly 120,000 subscribers.

The Greek MAD TV, along with five radio channels, is to be available by subscription across Europe. A digital receiver with an Irdeto CA module is required, but not the German D- box, which is programmed to only receive DF-1 and Premier.

An Austrian package is testing on 12.692 GHz (SR 22000, FEC 5/6) in clear MPEG-2: ORF1, ORF2, TW1 (Tourism and Weather Channel), SF1 and several radio stations. ORF1 and ORF2 will be encoded.

The Benelux verison of Hallmark has ceased digital transmissions on Astra 12.344 GHz.

Thai TV 5 Global Network is now broadcasting via a second digital transponder on Hot Bird 3 on 12.111 GHz (SR 27500, FEC 2/3). Also in that same multiplex is Spain's TVE Internacional and the news channel TVE 24 Horas, Germany's Onyx TV, RTBF feeds from Belgium, an Internet service, and two test cards. The entire package is in the clear.

Disney/ABC's Scandinavian Broadcasting System has announced that it has reached an agrement with Canal Digital, the joint venture between Canal Plus and Norway's Telenor, in which SBS's Swedish, Norwegian, and Danish TV channels will be made available to viewers as part of the Canal Digital platform throughout the Nordic region. Under the agreement, Kanal 5, TV Norge, and TV Danmark will be included in Canal Digital's basic tier programming.

Kanal 5 left Kopernikus 2 (28.5 degrees East) 12.521 GHz on February 1. The Scandinavian Canal Plus package left Astra 11.954 GHz on February 1.

Swedish newspapers are speculating about a pending merger between Norway's satelite operator Telenor and Sweden's Telia (the country's largest cable operator). There's even one report that British Telecom, having failed to acquire MCI, has been invited to invest in the venture. One aspect that has not been commented on is how a merger might affect the current



competition between Telenor's digital satellite offerings at 1 degree West and Telia's new digital cable package, relayed by Sirius 2 from 5 degrees East. Telia's spokesman Hans G. Larsson says there is a possibility the satellite channels may be made available for DTH viewing in the the future.

Telia is relaying 25 MCE audio channels on 11.747 and 12.130 GHz on Sirius 2. The other Telia transponders are 12.169, 12.360 and 12.399 GHz.

Also on Sirius 2, Denmark's DK4 has moved from 12.380 to 12.635 GHz in clear MPEG-2 (SR 14994, FEC 7/8). BET on Jazz has started on 12.380 GHz in clear MPEG-2.

Joining the Telenor offerings at 1 degree West, Fox Kids Norway has started on Thor 2 on 11.229 GHz (initially in clear MPEG-2, but this will certainly change) at 06:00-18:00 hrs

CET.

Only Swedes abroad and foreign households with a Swedish connection will be allowed to subscribe to the new SVT Europe channel on Sirius 2 (12.380 GHz, SR 27500, FEC 3/4, Viaccess). This means the 10,000 Swedish households outside the range of the SVT terrestrial transmitters but still forced to pay for TV reception licences, will NOT be allowed to subscribe to SVT Europe.

SVT Europe followed on the heels of a similar public service Finnish channel called TV Finland, and now Norway has introduced a similar service for Norwegian's abroad called NRK International. The digital pay channel is provided through Telenor and Nordic Satellite Broadcasting. Programming consists of programs simulcast or previously broadcast by NRK-1 and NRK-2. A radio channel called NRK Europakanalen is included on an uncoded audio subcarrier. This is a mixture of domestic channels P1, P2, P3, and Radio Norway International and has been heard in Europe through NRK's medium wave transmitters (of which Kvitsoy

1314 kHz is the main outlet).

NRK International is being carried on Intelsat 707 at 1 degree West on 11.174 GHz, in Conax-encoded MPEG-2. Both NRK-1 and NRK-2 were already available on satellite in encrypted MAC, but the subscription cards are only sold in Norway.

Meanwhile, Denmark's public broadcaster DR1 is back on Intelsat 605 (27.5 degrees West) on 11.494 GHz in clear MPEG-2 (SR 4340, FEC 7/8).

Back in the analog world, the Sci-Fi Channel and CNBC Europe are stopping their shared transponder transmissions from TV-Sat at 1 degree West. They continue on Sirius 2.

Gay TV has begun sharing Astra transponder 34 with Television X and UK Living. It's on the air at 05:00-06:00 hrs CET and is encoded in Videocrypt.

Germany's regional channel Hessen Fernsehen has begun regular transmissions on Astra transponder 40.

On Eutelsat, Bosnia's BHT has moved from Eutelsat II-F2 (11.080 GHz) to Eutelsat II-F1 (11.658 GHz), at 21:30-23:30 hrs CET in clear PAL. Meanwhile, OBN from Sarajevo is on Eutelsat II-F3 11.128 GHz in clear MPEG-2 (SR 3125, FEC 3/4).

The Italian adult channel Satisfaction Club TV is now only on Eutelsat II-F2 and has discontinued broadcasts on Hot Bird 2.

The Iranian IRIB's Jaam-e-Jam TV Network began regular transmissions on Hot Bird 3 on 12.437 GHz on December 6. This offers 21 hours a day in Farsi, plus three hours in English or Arabic.

# This Country Ain't Big Enough for All Three of Us

DirecTV Japan began broadcasting its initial 63 channel service on December 1. The service is supposed to reach 90 channels, and in late February, DirecTV announced a list of new channels and prices due to begin in April.

In order to take on the threat from DirecTV, rivals Japan Sky Broadcasting and PerfecTV announced officially on February 3 that they would merge in early April to



create Japan's largest DBS platform. PerfecTV, which has been on the air since autumn 1966, had signed up 500,000 subscribers by December, still short of its original target. JSkyB, owned by Rupert Murdoch's News Corp, along with Sony, Fuji Television, and Softbank, was expected to offer 100 channels from April.

Among new channels starting on PerfecTV on April 1 is a new, non-stop news channel from Japan News Network, the news affiliate network of TBS. JNN News Bird will be included in the service's "Perfec Pack" basic tier, increasing the number of channels in the package to 31.

Japan's JCSAT 1B satellite (also known as JCSAT 5) has replaced JCSAT 1A (or JCSAT 4) at 150 degrees East. JCSAT 4 is moving to 124 degrees East.

The CNBC/Dow Jones merger finally brought together CNBC Asia and Asia Business News on February 2, several days after CNBC Europe and EBN merged. They may have been waiting for the end of the Chinese New Year celebrations.

Rupert Murdoch's News Corp has agreed to enter into a joint satellite broadcasting venture with South Korea's Dacom Corp. Details for the domestic consortium have yet to be worked out. Dacom plans to launch a satellite in October next year

The final location for India's new Insat 2R is 55 degrees East. DD 1 is on 3.811 GHz in PAL. BBC World is on 4.195 GHz in clear MPEG-2 (SR 5800, FEC 3/4) on Apstar 1 (138 degrees East). Star News has started regular transmissions on Asiasat 2 (100.5 degrees East) on 3.740 GHz in clear PAL. Intelsat 804 replaced Intelsat 801 at 64 degrees East on February 1.

The Australian Broadcasting Corporation has signed a contract with PanAmSat to use PAS-2 for distribution of news and programming to its studios, and some transmitters around Australia. ABC will use 27 MHz bandwidth on the PAS-2 Ku-band Australia/New Zealand beam. The service is expected to move to the PAS-8 Pacific Ocean Region satellite later this year. PAS-8 will carry 24 C-band and 24 Ku-band transponders and is scheduled for launch on a Proton rocket in the third quarter of 1998. It will be located at 166 degrees East. PAS-2 is located at 169 degrees East.

Thanks to this month's contributors: Christian Lyngemark and his SATCO DX, James Robinson, Richard Karlsson, Martyn Williams and TS-Asia, Micharl Murray, Bernt Erfjord, Curt Swinehart, and What Satellite TV. ST

## Worldwide Web Weather Sites

**NOTE:** Table 2 of the *Inexpensive Weather Satellite Reception* article by Philip Chien was missing from the February 1998 issue of *ST*. It is presented below.

*Laura Halliday VE7LDH's weather page.* Interesting information about one person's approach to inexpensive weather satellite imagery: http://mypage.direct.ca/v/ve7ldh/wxsat.html

Chuck Vaughn AA6G's page—excellent images: http://www.aa6g.org/ weather.html

An excellent set of links to assorted weather satellite pages: http://ecco.bsee.swin.edu.au/chronos/metsat/metsat-own.html http://ourworld.compuserve.com/homepages/hffax/TOC4.HTM

Tutorial on building a portable APT station including a portable turnstile antenna. http://psbsgil.nesdis.noaa.gov:8080/EBB/pubs/sympos/symp33.html

An excellent reference for scanner modifications to increase the bandwidth for weather satellite reception. http://ecco.bsee.swin.edu.au/chronos/metsat/cheekmods.html

A schematic for a 137 MHz filter: http://ourworld.compuserve.com/ homepages/sesteban/ifilter.htm

FTV (DOS): http://www.geocities.com/SiliconValley/2504/

WXSAT (windows): http://members.aol.com/jkktl/ham.htm

RadFax (Macintosh): ftp://ftp.demon.co.uk/pub/ham/mac/ RadFax09.sea.hqx

Latest two line elements for weather satellites: http://www.grove.net/~tkelso/

A link to a site for decoding HRPT images directly: http://www.msoft.it/noaa95/

Meteosat WEFAX: http://diana.ecs.soton.ac.uk/~pm/Weather/Meteosat/ System/metdis.txt

GMS WEFAX: http://climate.gsfc.nasa.gov/~chesters/text/ gms.wefax.schedule.html

#### Sources mentioned:

Weather Satellite Handbook (Grove Bok 56) and The Satellite Experimenters Handbook (Grove Bok 85). Available from Grove Enterprises, P.O.Box 98, Brasstown, NC 28902. Call toll free in the US and Canada 800-438-8155 or international 704-837-9200, email: order@grove.net. Website URL: http:// www.grove.net

User's Guide for Building and Operating Environmental Satellite Receiving Stations, July 1997 edition published by NOAA. Call: Wayne Winston 301-457-5681

# The KD2BD 9600 Baud Modem, Part III

should not load down the FM detector and cause distortion or lack of sensitivity when receiving FM voice signals while remaining connected to the transceiver as is the case with some other modem designs.

Transmit data from the modem is injected into the varactor diode associated with the transmitter's modulator through an RF isolation network. Figure 3 shows a representative isolation network consisting of a 47k ohm resistor and 100 pf capacitor. The isolation network allows signals from the modem to control the capacitance of the varactor diode while preventing RF that appears across the diode from being fed back into the modem.

True frequency modulation is produced when the varactor diode used as the FM modulator is connected in series or parallel with a crystal whose associated oscillator directly affects the transmitter's operating frequency. Transmitters that modulate a varactor diode associated with a phase locked loop (PLL) voltage controlled oscillator (VCO) cannot produce FM at low modulating frequencies and should not be DC coupled to this or any other 9600 baud modem. Transmitters that produce phase modulation will not produce high-quality FSK signals, and should be avoided.

Varactor diodes used for FM modulation are typically supplied a temperaturecompensated DC operating bias voltage in addition to transmit audio. The exact method used to do this varies from manufacturer to manufacturer. The DC output voltage of the modem must match the DC bias voltage present on the varactor diode so as not to alter its operating bias or affect the center frequency of the transmitted signal. Potentiometer R71 adjusts the modem's DC bias output voltage level. This level is also affected to some extent by R70, the Deviation Level Control. The proper setting of these controls can be easily made by determining the DC bias voltage present on the varactor diode and the sensitivity of the FM modulator.

### Determining Varactor Sensitivity

A 10k linear taper potentiometer placed across a 9 or 12 volt DC voltage source can

### (continued from page 23)

be used to vary the bias voltage across a varactor diode and determine how the changing bias voltage effects the final operating frequency of the transmitter. The negative end of the battery and potentiometer combination should be connected to the transceiver's ground, and the wiper of the pot can be connected to the varactor diode through an isolation network such as the one shown in Figure 3. Varying the potentiometer will directly vary the operating frequency of the transmitter, and a voltmeter placed between the wiper of the pot and ground will measure the voltage being applied to the varactor.

Using a frequency counter to measure the operating frequency of the transmitter, first determine and record the DC voltage required for the transmitter to produce an RF carrier 3.5 kHz below what the transmitter is set to, and then determine and record the DC voltage required to produce an RF carrier 3.5 kHz above what the transmitter is set to.

Attach a DC-coupled oscilloscope to the output of the modern. With the modern powered and attached to the host TNC, adjust the Deviation and FSK Center Frequency controls to produce a waveform with a peak-to-peak voltage equal to the minimum and maximum voltages determined in the varactor sensitivity tests. Once these controls are properly set, the modern may be connected to transmitter, and the result will be a properly centered FSK signal with a peak carrier deviation of +/-3.5 kHz.

### Modem Operation

If the modem is to be used for terrestrial packet radio communications, there is no need to make automatic frequency control (AFC) connections between the modem and the RF transceiver. The same is true if the modem is to be used for satellite communications and the frequency of the ground station receiver is under the control of satellite tracking and Doppler correcting software. If corrections for Doppler shift are not made, then the modem's automatic frequency control feature may be used to keep the ground station receiver properly tuned to the satellite's downlink transmissions. Two separate digital AFC signal polarities are provided by the modern. Please consult the operating manual of the transceiver used in conjunction with this modem to determine whether a positive pulse or a switch to ground is necessary to tune the receiver lower in frequency via the microphone connection, and make the appropriate connections between the modem and the ground station transceiver.

The AFC Adjust control, R8, may be properly set by tuning to an unmodulated carrier and adjusting the control until the voltages on pins 12 and 13 of U4D are equal, or until the voltage on pin 14 just toggles between a voltage close to +Vcc and a voltage close to ground.

Proper tuning of the ground station transceiver may require manipulation of switch SW1, depending on the heterodyne scheme of the transceiver used in conjunction with the modern. Once the proper setting is determined, the switch needs no further adjustment unless the transceiver is changed to a different make

transceiver is changed to a different make or model.

Switch SW2 needs to be front panel mounted and is used to turn the automatic frequency control feature on and off. FSK signals received from satellites should be first tuned in manually with the AFC turned off. After the signal is acquired, the AFC can be turned on and the modem will track the downlink signal for the remainder of the satellite pass. Proper tuning is indicated when the highest upscale deflection of the Signal Quality meter is achieved.

Communication with any of the current 9600 band satellites employing the FTL0 file transfer protocol (such as UoSAT-OS-CAR-22, KITSAT-OSCAR-23, or KITSAT-OSCAR-25) requires that the computer connected to the TNC used at the ground station run FTL0 client software such as PB/PG, The Microsat Software Groundstation Software Suite (MSGSS), WiSP, or equivalent software. Pacsat satellite communication software may be found on the Internet at: ftp.amsat.org. Pacsat ground station software is not, however, required to communicate with the packet radio bulletin board carried onboard the FUJI-OSCAR-29 satellite or the Mir space station.

### Saving Even More Money

The cost of commercial radio communication equipment can be quite prohibitive to prospective amateur satellite operators. While modern transceivers provide many versatile functions and features, few of these features are required for digital satellite communication. Considerable money can be saved by taking a more simplistic approach to amateur satellite communications rather than solving problems with a checkbook.

Considering the fact that most 9600 baud OSCAR satellites have one or two uplink channels in the 2-meter FM band, a sophisticated uplink transmitter is not required to access the 9600 baud satellites. An old 2-meter mobile FM transceiver or a Hamtronics VHF-FM exciter may be modified to produce FSK along with this modem. Downlink reception is possible using a modified programmable UHF scanner (along with a low-noise preamplifier).

Ed Krome, K9EK, described an effective and low-cost method of receiving 9600 baud satellite downlink signals using a 70cm to 10-meter downconverter feeding a Ramsev Electronics 10-meter FM tunable receiver kit in the March/April 1992 issue of the AMSAT Journal. The bottom line is that amateur satellite communications does not need to be expensive. Some technical savy and a little "ham ingenuity" can go a long way towards saving many thousands of hard-earned dollars.

### Conclusion

Digital OSCAR satellites bring worldwide communications to all corners of the globe at low cost, and even permit unattended and automated ground station operation. Many digital OSCAR satellites not only function as store-and-forward message switches, but also carry earth imaging cameras and scientific experiments that survey the near-earth environment.

The KD2BD 9600 Baud Modem brings to the amateur radio community a new hardware design capable of providing high performance 9600 baud packet radio communications that permits access to these exciting digital satellites in the sky for less than the cost of a desk microphone. It is hoped that the KD2BD 9600 Baud Modem will find good use in amateur radio stations around the world, and that its design will promote a further understanding of the digital communication methods used in the amateur radio service, and foster increased experimentation, development, and refinement of communications techniques used in both terrestrial and extraterrestrial communications.

See you on the birds! ST

### TABLE 1: PARTS LIST FOR THE KD2BD 9600 BAUD MODEM

Reference	Description
R1, R2, R24, R37, R51, R52 R3, R14, R15, R16, R17, R63, R64,	100k ohm 1/4-watt 5% tolerance resistor
R65, R66 R4, R18, R19, R21, R27, R31, R32,	. 18k ohm 1/4-watt 5% tolerance resistor
R39, R40, R43, R45, R47, R48, R53,	
R54, R55, R57, R58, R68	
R5, R6	
R7, R23	
R70, R71	. 10k ohm trim pot
R9, R12, R13, R61, R62	. 27k ohm 1/4-watt 5% tolerance resistor
R10 R11, R20	
R11, R20	
R25, R28, R44, R67	
R26, R59	
R29	
R30	
R33, R34 R35, R36, R42, R46, R69	1k ohm 1/4-watt 5% tolerance resistor
R38. R41	
R49	
R50	. 51k ohm 1/4-watt 5% tolerance resistor
R56	
R60	. 56k ohm 1/4-watt 5% tolerance resistor
C1	180of 5% tolerance monolithic capacitor
C2	
C3, C4, C5	
C6, C8, C10, C12, C28, C30, C32	470pF 5% tolerance monolithic capacitor
	0.001uF 5% tolerance monolithic capacitor
C11	0.0068uF 10% tolerance disk ceramic capacitor
C13, C17, C18, C22, C23, C24	
C15, C16, C26	
	. 0.01uF 10% tolerance disk ceramic capacitor
	0.047uF 10% tolerance disk ceramic capacitor
C21 C27	
027	. ooopr 5 % tolerance mononthic capacitor
D1, D2, D5	. 1N914 silicon switching diode
D3	
D4	. Yellow LED (Data Carrier Detect)
Q1, Q2, Q5, Q6, Q7, Q8, Q9, Q10	2N3004 Small signal NPN transistor
Q3, Q4	
U1, U2, U4, U9	
U3, U6	
U5, U15	CD4013B CMOS Dual "D" Flip-Flop CD4006B CMOS 18-Stage Static Shift Register
	. D4006B CMOS To Stage State Shift Register
U10	CD4016B CMOS Quad Bilateral Switch
U11	. LM3914 Dot/Bar LED Display Driver
U12	
U13 U14	
U14	
M1	. 100uA Panel Meter (Signal Quality)
SW1	. SPDT Switch (AFC A/B)



By Steven J. Handler

# Pulling the Plug on Shortwave Radio

good quality news from around the world was available on my TV set, I was freed from searching for shortwave stations, thinking about propagation, and concerning myself with such esoteric issues as maximum usable frequencies. Best of all, I didn'thave to rely on a reporter's description of events. I could see news at it was happening, for myself.

With international television news gathering becoming more sophisticated and prevalent on the tube, I found myself consulting that trusty shortwave radio less and less.

### They're Dropping Like Flies

For those who still ply the international shortwave radio bands in search of international broadcasters, the ranks of available stations are thinning. This appears to have occurred at least in part because of better news availability on television. "Downsizing" is a trend that started out in the business world and has now spread its tentacles to government-operates shortwave radio stations. As a result of staff and budget cuts, shortwave broadcasters sought less expensive and more effective ways of getting their news and points of view to international audiences.

we witness the death of shortwave radio before the start of the new millennium? International shortwave radio as a medium of communicating news, saw its debut in the roaring twenties. No longer were Americans limited to the brief news reports that their local AM radio stations and networks would carry. The 1930ssaw countries around the world establishing international broadcasting stations to echo their viewpoints around the world. With the drums of war beginning to boom in Europe in the mid and late 30s, international broadcasters brought up-to-the-minute and sometimes even live news to the living room and kitchens of Americans an ocean away. After World War II many na-

tions, especially those under communist rule, began to use shortwave radio broadcasts to influence world opinion and communicate their version of the news. In addition, in many areas of the world such as Central and South America, shortwave stations sprang up, often as an adjunct to local AM radio stations. Shortwave broadcasting allowed these small local radio stations to develop a regional following because broadcasting by shortwave allowed them to reach a much larger geographic area than a traditional AM radio station could cover.

I discovered the joy of shortwave radio more than three decades ago. My first window to the world of international broadcasting was a super regenerative receiver from Allied Radio. I wax nostalgic remembering one of my early catches, the Voice of America, with its unmistakable patriotic "Yankee Doodle Dandy" musical sign-on. From there, my desire for the bigger and



Will WorldSpace revolutionize shortwave listening with new technologies such as this satellite receiver? Read on...

better receiver lead me to Hammerlund, Hallicrafters, and ultimately, Sony.

I enjoyed listening for those far away stations in exotic and far off places such as Papua New Guinea. Yet, for me, the attraction of shortwave was not the thrill of the catch of distant stations. I found myself yearning to hear the news as it was happening, not from my local AM or FM radio station, but rather straight from reporters at the source.

### A Picture's Worth Many Words

As time progressed, the major American television networks began to expand their news bureaus around the globe. No longer did I have to wait until a particular international shortwave station's appointed broadcast time. Nor did I have to suffer the snap, crackle, and pop of atmospheric static as it attacked my favorite broadcasts. Once What does any of this have to do with satellites? It is the availability of C- and Kuband satellites that has helped speed the descent of shortwave radio down the slippery slope to oblivion.

Operating international shortwave radio stations is very expensive. To ensure worldwide propagation, many major stations use multiple relay sites around the globe. Today, effectively getting the word via shortwave takes hundreds of employees. You need news gathering staff, announcers, on the air programming talent, engineeringstaff, accounting, maintenance, and support staff. In addition to labor costs [manpower in the generic sense of the word, noslight to myfemale readers], there is a tremendous capital cost to operating a shortwave station. It can take many millions of dollars to purchase powerful shortwave radio transmitters, antennas, and broadcasting equipment. In addition you need to purchase or rent not only the headquarters facility, but a number of relay sites worldwide. Enter satellites to the rescue.

International shortwave broadcasters are not in business to cater to the small and elitist group of DXers plying the shortwave airwaves. These DXers are not the target, ratherinternational broadcasters seek regular listeners who will patronize their programs on a regular basis. Shortwave stations, much the same as television networks, look for an audience who regularly tunes in to their programs.

### Money Talks

International broadcasters have come to the realization that it is less expensive to pay for a single or even a series of satellite uplinks and transponder audio channels than the series of 500 kW behemoths required to put a dent in the shortwave spectrum. In addition, by using satellite audio channels, they have banished the bogey man of shortwave listeners, the static monster. Also gone is the annoyance of propagational fading that lurks on the shortwave spectrum. In short, satellite allows them to deliver their programming cheaper and with much better fidelity and clarity.

The shortwave spectrum's loss is the Cband owner's gain. Dozens of international radio broadcasters' signals are now available via your dish. The British Broadcasting

Corporation (BBC) is the dean of high quality news and information programming. Their popular World service can be heard via satellite on Satcom C3, channel 7, using the 5.4 MHz audio subcarrier.

Our own Voice of America (VOA), whose broadcasts include many high quality educational, cultural, and musical programs, can be found on GE-3 (W3) channel 3, using the 6.12, 7.32 and 7.66 MHz audio subcarriers as well as the 5.94 MHz audio subcarrier for the programs in a slower, special English version that is easier for those not totally fluent in English. I find that the VOA tends to support the American government's point of view. For my two cents the VOA's news coverage doesn't match the objectivity of the BBC's World Service.



Deutsche Welle, the Voice of Germany, airs two audio networks, both in German, using GE-1 (W1). Deutsche Welle 1 can be found on channel 22 using the 7.04/7.22 MHz audio subcarriers (stereo) and Deutsche Welle 2 can be found on the 7.38/7.56 MHz audio subcarriers (stereo).

#### They're Great

World Radio Network (WRN) offers a virtual treasure trove of international radio broadcasts that C-band owners can listen to. Formed in 1992, WRN uses satellites as

#### TABLE 1

	World Radio Networ	k Worldwide Satellite Broadcasts
WRN 1 Europe		
Astra 1B	19 degrees East	transponder 22 (VH-1) 11.538 GHz V-Pol
audio subcarrier	7.38 MHz. All programs	in English.
WRN 2 Europe		
Eutelsat II-F1	13 degrees East	transponder 25 (NBC) 10.987 GHz V-Pol
audio subcarrier	7.38 MHz	
WRN 3 Europe		
Astra 1B	19 degrees East	transponder 16 (Sky Movies) 11.436 GHz V-P
audio subcarrier	7.38 MHz Astra Digital R	tadio (AOR)
Astra 1C	19 degrees East	transponder 33 (ZDF) 10.964 GHz H-Pol
ADR Kanal B aud	io subcarrier 7.56 MHz.	All programs in German.
WRN 1 North An		
Galaxy 5	125 degrees West	transponder 6 (TBS) 3.820 GHz V-Pol
	6.8 MHz. All programs in	
WRN2 North Am	erica	
Galaxy 5	125 degrees West	transponder 6 (TBS) 3.820 GHz V-Pol
Audio Subcarrier	6.2 MHz. Multi-lingual b	proadcasts.
WRN 1 Africa		
Intelsat 707	1 degree West	3.9115 GHz Right-hand Circular-Pol
Symbol Rate 8.0	22 Mbaud, FEC 3/4, MPE	EG2 Audio Stream "WRN1"
WRN1 Asia-Paci	fic	
AsiaSat-2	100.5 degrees East	4.000 GHz V-Pol
MPEG2 DVB, Syn	mbol Rate 28.125 Mbaur	d, FEC 3/4, Select WRN1 from audio menu.

well as the RealAudio and StreamWorks via the Internet to serve its listeners. It delivers international broadcasts 24 hours a day from 25 of the world's leading public and international broadcasters.

WRN launched its North American service on New Year's Day in 1994. WRN One, their English broadcast to North America, currentlyairs via Hughes Communications', Galaxy 5 satellite using the 6.80 MHz audio subcarrier on channel 6, which carries Atlanta Superstation WTBS. They bring more than plain vanilla news to your dish. Programming covers arts and culture, music,

sports, science, and more. Their English language bill of fare includes broadcasts from Radio Nederlands, Radio Sweden, Radio Australia and other global favorites.

In addition to their English language programs to North America, World Radio Network offers the WRN Two network that delivers multi-lingual programs to North America using the 6.2 MHz audio subcarrier on the Galaxy 5 satellite, channel 6 (WTBS).

WRN operates using state of the art computer technology. According to WRN, their broadcast operations are automated using a number of PCs that select the required program feed and mix it with announcements. In addition to rebroadcasting programs as they are received at WRN's facility, other programs are recorded for later broadcast. Pro-

grams for rebroadcast are received by WRN in a number of ways. These include C- and Ku-band satellites, as well as by a digital fiber circuit at 64-kilobit per second, dialup ISDN circuit, PC modem audio file transfer, telephone frequency extender and also by DAT tape.

In addition to the North American service, WRN broadcasts to other areas around the globe using other geostationary satellites such as the Astra, Intelsat, Galaxy, Asiasat and Eutelsat spacecraft (see Table 1). Through their various satellite broadcasts, WRN has the potential to reach tens of millions of listeners.

As shortwave broadcasters continue to face budget reductions, a decline in shortwave radio users and increased technological costs to get their signals through, they may continue to expand their use of program delivery via satellite.

### TABLE 2

WRN One English Language Programs to North America Galaxy 5 (125 degrees West) channel 6 (WTBS) using the 6.8 MHz audio subcarrier. WRN program details can be heard at 0625, 1525 & 1955 All times are Eastern 0000 RTE Dublin, Ireland-Irish Collection 0100 Channel Africa (Mon-Sat), Copenhagen Calling (Sun) 0130 BBC Europe Today (Mon-Fri) 0130 UN Radio (Sat) 0130 Glenn Hauser's World of Radio (Sun) 0200 Polish Radio Warsaw 0230 Radio Canada International 0300 ABC Radio Australia 0400 Voice of Russia 0500 Radio Praque 0530 **Radio Netherlands** 0630 YLE Radio Finland 0700 ABC Radio Australia 0800 RTE from Dublin, Ireland 0900 **Radio Prague** 0930 SABC Channel Africa (Mon-Sat) 0930 UN Radio (Sun) 1000 **YLE Radio Finland** 1030 Radio Vlaanderen-Brussels Calling 1100 **Radio France International** Caribbean Tempo from CANA Radio (Mon-Fri) 1200 1200 Glenn Hauser's World of Radio (Sat) Norden This Week and Health Watch (Sun) 1200 Vatican Radio World News (Mon-Fri) 1215 1230 **ORF Radio Austria International** 1300 BBC Europe Today (Mon-Fri) 1300 Radio New Zealand International (Sat) 1300 Copenhagen Calling (Sun) 1330 **RTE Dublin, Ireland** 1400 Radio Vlaanderen 1430 **Badio Netherlands** 1530 Radio Sweden 1600 Voice of Russia 1630 Polish Radio 1700 RTE Dublin, Ireland-Ireland Tonight at 1800 **Badio Netherlands** 1900 2000 ABC Radio Australia 2100 **YLE Radio Finland** 2130 Radio Sweden 2200 **Radio Prague** 2230 Radio Austria International 2300 Polish Badio Warsaw 2330 **Radio Budapest** 



### The Future is Almost Here

Nowhere does this trend more clearly manifest itself than with WorldSpace. Founded in 1990 by its Chairman and CEO, Noah Samara, it promises to bring new satellite technology to global radio. They plan to use powerful L-band (1452 - 1492 MHz) satellites (AfriSpace at 21 degrees East, AsiaSpace 105 degrees East, and AmeriSpace at 95 degrees West) to beam direct satellite broadcasts to listeners. The AfriSpace satellite, first of three satellites, is scheduled to be launched in October of this year on an Ariane 4 rocket. AsiaSpace and AmeriSpace will follow in January and May, 1999, respectively.

As part of their project, they are creating a portable satellite digital radio that will provide CD audio quality reception and deliver over 100 channels. Plans call for these radios to be approximately the size of a small radio/cassette player and will cover, in addition to L-band, AM/FM/shortwave. An initial purchase price of \$200 is forecast by WorldSpace, with the cost projected to drop dramatically as the production quantities increase. Sanyo, Hitachi, Victor-IVC, and Panasonic are four companies that are developing Worldspace digital receivers.

I predict that the ability to deliver by satellite, high quality, direct to consumer programming as proposed by Worldspace, can have no other effect than to accelerate the trend for international broadcasters to vacate the shortwave bands. Just as the lumbering dinosaurs became extinct, I think, international broadcasting by shortwave will follow. In some cases, broadcasters may switch to satellite delivery of their programs, still others will fall silent, never to return-On The Air. St

### TABLE 3

WRN Two Multi-Lingual Programs to North America Galaxy 5 (125 degrees West) channel 6 (WTBS) using the 6.2 MHz audio subcarrier. All times are Eastern.

- 0030 WRN Announcements
- YLE Radio Finland (Mon-Sat) 0200
- 0255 YLE, Church Service (Sunday only)
- 0400 WRN Announcements
- 0600 YLE Radio Finland, News in Finnish. (On Saturdays a phone-in for children in Finnish until (0630).
- 0610 Easy listening-with announcements in Finnish and English.
- 0630 News of the past 24 hours in Finnish.
- 0700 WRN Announcements
- Radio na Gaeltachta (News in Irish) 0800
- Radio Prague in Czech 0900
- WRN Announcements 0927
- 1000 Regional broadcasts from various parts of Finland in Finnish, live relays of the YLE regions
- 1030 News in Finnish.
- 1100 Variable programming in Finnish-often light music.
- 1200 **Badio Netherlands in Dutch**
- 1300 Voice of Russia in Russian
- Radio Vlaanderen International in Dutch 1400
- 1430 **WRN Announcements**
- 1630 ORF Radio Austria International in German
- 1700 Radio Budapest in Hungarian
- 1800 Polish Radio Warsaw in Polish
- 1830 Devotional programming in Finnish.
- 1855 News in Finnish.
- News of the past 24 hours in Finnish. 1900
- 1925 News in Swedish.
- 1930 YLE in French.
- 1945 Light music in Finnish.
- 2030 Easy listening. Announcements partially in English. (Saturdays a phone-in for children in Finnish)
- 2100 Documentaries, Theater of the Air etc in Finnish. Sunday nights, classical selections with a preview in English, 2200 **YLE in English**
- 2230 News roundup in Finnish.
- 2300 WRN Announcements



# Get Global E-mail in a Handheld Package: The Magellan GSC-100 is Shipping Soon!

Customers have clamored for the GSC-100 from the time we first introduced it in *Satellite Times* more than a year ago. Now, 12 of the planned 36 ORBCOMM satellites are in low earth orbit, and the system is scheduled to be switched on around the middle of June. The era of handheld global communications will begin soon!

Magellan says users who activate their GSC 100 units with ORBCOMM by Sept. 30. 1998, will receive special pricing for the first six months of service, featuring no monthly access fee and no limit on the size of the first 10 messages. See What's New on p. 68 for more information!

The GSC 100 gives you the ability to send and receive e-mail messages to and from anywhere on Earth. It lets you stay in touch wherever life takes you. And, with its integrated GPS receiver, the GSC 100 not only lets you know where you are, it guides you anywhere you want to go. You can also relay that position to anyone, anywhere—no matter how remote you may be—with a GSC 100 e-mail message.

The GSC 100 utilizes the **ORBCOMM network**—the world's first wireless, two-way satellite personal communications system, providing true global coverage. Because the GSC 100 uses standard e-mail protocols, sending and receiving messages is easy. Communicate to any e-mail (Internet) address or another GSC 100. Additional services will allow you to send your message via fax or voice.

The GSC 100 communicates with the satellites on a standard narrow-band VHF frequency. Your e-mail message goes up to an ORBCOMM satellite and then down to a gateway station and is routed to its final destination via traditional methods. Retrieving your incoming e-mail is just as easy.

Unlike traditional land-line, cellular. and paging systems, the space-based ORBCOMM network offers global coverage, eliminating dead zones and providing seamless worldwide communications. The GSC 100 is a convenient, reliable, and affordable solution for your global communication and navigation needs.

# Order yours today - only \$1499.95 from Grove

Does not include activation and access fees. Order Code GPS 100. Please add \$19.50 2nd Day Air UPS Shipping.

GROVE ENTERPRISES, INC. 1-800-438-8155 US & Canada; 704-837-9200; FAX 764-837-2216 7540 Highway 64 West, Brasstowr, NC 28902 E-mail: order@grove.net; World Wide Web: www.grove.net World Radio History

The first hand-held global satellite communicator with integrated e-mail and GPS is available from Magellan and Grove Enterprises. Winner of the 1997 Consumer Electronics Manufacturers Association's Innavations '97 Award at the Winter CES Show in Las Vegas.

Twelve of the planned 36 ORBCOMM satellites (shown below) are now in place. Read Sotellite Times for updates on future launches.





By Philip Chien

# Astronaut Training

space shuttle crew spends about a year training for their spaceflight. Each time the shuttle flies it costs taxpayers about US\$500 million, and puts a US\$2 billion shuttle at risk. So NASA has to train the astronauts as perfectly as possible. The crew's first objective—come home alive, preferably with the shuttle intact. Second is to accomplish the mission's objectives.

There's no way any given astronaut or even entire shuttle crew could know everything there is to know about the space shuttle and its systems. Each of the crewmembers has specific responsibilities and all important tasks are covered by multiple astronauts. But the astronauts are just

the folks who get to climb aboard the shuttle and fly in space. Behind them are hundreds of experts on the shuttle's systems and its payloads. For a year the training team hones the astronauts's skills, teaching them how to operate the shuttle and their experiments.

Astronauts start by training on individual trainers, learning each of the shuttle's systems. As the crew's responsibilities are defined they learn about their specific responsibilities. The entire crew trains together in integrated sims, which include the flight control team and may also include teams at payload control centers located in Greenbelt, Maryland, Huntsville, Alabama, or even international locations.

But most of the training is on what to do when things go wrong. If a computer isn't working how do you replace it with another computer? If the backup computer fails how do you operate the system manually? If the shuttle's radios are unable to communicate with mission control can you use the amateur radio transceiver to contact mission control via an amateur radio ground station?

While that may sound implausible, it has happened. On the STS-47 flight, astronaut Jay Apt, N5QWL, realized that there was a problem when he hadn't heard anything for a while. A SAREX educational contact was scheduled fairly soon and after Jay contacted the school he asked them to pass on a message to mission control that everything was functional on the shuttle and a data recorder was taping the information which would normally be transmitted.

The simulations help the crew work together as a team–both aboard the shuttle and with their ground controllers. And it



The motion base Shuttle Mission Simulator in Johnson Space Center's Mission Simulation and Training Facility.

gives everybody confidence that they'll be able to handle real problems if they occur during their mission.

Shuttle commander Terry Wilcutt invited me to watch the STS-89 crew's final set of entry simulations at the Johnson Space Center in Houston, Texas. These seven runs marked the final time his crewsimulater how to land the shuttle under various emergency conditions. Besides practicing a normal end-of-mission landing at the Kennedy Space Center, this training would also be useful if an emergency landing was required.

A shuttle countdown can go into a hold if something isn't right. For almost all problems while the shuttle's in space you can wait and think before making a decision. But during shuttle landing or launch, decisions have to be made almost instantaneously-and a wrong decision can result in the loss of the shuttle and its crew. So launch and entry simulations are considered the most critical.

### Simulation Pays Off

Simulations have proven their usefulness during actual missions. The wildest situation the shuttle ever got into-and out of-was the 51-F launch of *Challenger* on July

> 29, 1985. The ascent seemed normal until one of the shuttle main engines suddenly shut down, forcing the shuttle to perform an "Abort to Orbit." The booster engineer correctly identified the problem as a problem with the temperature sensors and informed the flight director who gave the instructions for the crew to prevent the other engines from shutting down, too.

> Everything was done instinctively-based on the many years of training for the booster officer and the crew. Had they not reacted in time it's likely that another engine would have shut down and the shuttle would have had to make an emergency landing. The quick and correct decisions resulted in the shuttle making it to orbit-lower than planned, but safe-and the crew was able to accomplish a highly successful mission.

> The simulation supervisor (simsup) is the person responsible for orchestrating the simulations. It takes a special person

to devise emergencies and surprises to train the shuttle crew and the flight control team. There are rules to the simulation: the simsup can only create scenarios which can be solved-there's no training value in a "no win" situation. But simsup can create false leads and other problems which appear to be something else to try to fool the astronauts or flight controllers. When the astronauts crash the simulators they learn-so they can safely land the actual shuttle. The simulation team monitors the test and uses their computers to enter problems which the flight controllers and crew have to solve. Feedback from

postflight debriefings goes into creating better and more realistic sims.

The flight control team for the shuttle's landing participates in the simulations using their actual consoles and software. The only difference is, instead of electrically hooking the flight control room to the shuttle in orbit, it's connected to the simulators less than half a mile away in building 5, the training facility. Building 5 houses the motion based shuttle mission simulator, similar to high-end amusement park rides and aircraft simulators. It's a high-fidelity, hydraulically powered, 3-D simulator with incredibly realistic computer-generated views out of the window. Astronauts have kidded that the key difference between the simulator and real shuttle is in the simulator the switches needed for emergencies are worn, while in the actual shuttle they look brand new.

The motion based simulator is run by a team of engineers which monitor the simulator's systems, and the views which the shuttle crew sees. I watched Terry Wilcutt's crew land the shuttle-safely-seven times from the control room. The astronauts and their flight controllers were able to successfully solve each of the problems tossed at them and keep the shuttle flying safely.

Shuttle landings are flown manually by the commander with assistance from the pilot. In addition the flight engineer (MS2 in "NASAese") monitors the shuttle's displays from a position behind and between the pilots. Another astronaut in the aft flight deck seat follows checklists and is ready to provide whatever information's needed. The remaining crew sit on the shuttle's middeck and have no responsibilities during a normal shuttle landing.

For the STS-89 landing the flight deck crew consisted of commander Terry Wilcutt,

pilot Joe Edwards Jr., flight engineer Mike Anderson, and mission specialist Bonnie Dunbar. The other members of the crew consisted of mission specialist Jim Reilly, Russian cosmonaut Salizhan Sharipov, and Dave Wolf who was returning from a four month stay aboard Mir. The entry flight director was John Shannon, and the entry capcom was astronaut Susan Still.

Each simulation starts when the shuttle's at 200,000 ft., about 14 minutes before the shuttle lands. (That's right–it takes only 14 minutes for the shuttle to descend from five times the altitude of a jetliner to landing). A debriefing is held after each run where the performance of the crew and flight controllers is discussed and comments are made about how everything went.

On one run the nose wheel steering was lost. So the flight controllers had to make a decision whether or not to try to recover the nose wheel steering or to use the main landing gear brakes to steer the shuttle after it landed. Other failures involved the ammonia cooling system, the fuel cells, communications, and basically every critical system on the shuttle. The simulations are designed to train the flight controllers as much as they're designed to train the astronauts.

Certainly the astronauts and flight controllers made mistakes, even this close to their mission. The astronauts were asked to enter an illegal set of commands in to their computer, and nobody caught the mistake. But even without a properly entered, "state vector" (the information which determines the shuttle's position and velocity), they were still able to land the shuttle.

For the final run of the morning, the simulation team gives everybody a break. It's always nice to end the simulations on a

World Radio History

positive note and give the crew a more realistic landing simulation where everything's not going wrong. By this time the crew's been in training for over a year and has gotten to know each other fairly well, so they're confident and relaxed, working together as a team. I was certainly surprised when I heard the astronauts mention an upcoming car show that weekend and that they couldn't attend because they would be in isolation! I turned to the training team leader, Gail Barnett, and kidded "You think you should toss in a couple of problems just to get their attention back on the sim?"

### The Real Thing

Four days later Terry Wilcutt and his crew flew from Houston to the Kennedy Space Center for their final preflight preparations. The pilots flew the shuttle training aircraft to hone their flying skills and as final rehearsals for how the actual landing will look. But for the most part the crew got to relax, have a final set of preflight physicals, and host a barbecue for their closest family members.

*Endeavour* was launched on January 22. During its five days docked to *Mir*over 4,000 lbs of supplies were transferred to *Mir*along with astronaut Andy Thomas. His place on the shuttle was taken by astronaut Dave Wolf returning from *Mir*.

On January 31 the weather in Florida was perfect and the shuttle was given instructions to return home. The astronauts fired their engines over Indonesia–half way around the world. As the shuttle descended through the atmosphere I remembered what happened during the simulations. And like the final sim everything went perfectly. Terry took manual control of the shuttle and guided it to a picture perfect landing.

Joe Edwards and Mike Anderson were rookies when the shuttle launched, but experienced space travelers as they helped land the shuttle. Joe said "One of the real treats of the entry at 250,000 feet it seems like a low level tactical jet-you're cooking pretty fast going across the planet. You can see the beauty of the planet-the blue ocean, Vietnam, the South China Sea, even if I had a videotape it wouldn't quite as beautiful as it was." Mike added, "From my perspective the entry was a lot like we trained; the simulators do a pretty good job." He added that the only surprises were the G-forces and a transsonic buffet which aren't simulated. ST





by Wayne Mishler, KG5BI

# ORBCOMM satellites offer platform for new wireless service

ight new satellites went into orbit late last year, and two more early this year, to form a platform forwhat Magellan Systems Corporation describes as the world's first wireless two-way satellite communications system. Tests are proceeding as planned and the new satellites are on schedule to go into commercial operation about the middle of June.

With these launchings, Magellan's parent company, Orbital Sciences Corporation, has put into orbit 12 of 36 satellites planned for the system which is expected to be complete by the end of 1998. The satellite is shown under construction at right, and fully deployed (light background image, far right).

The new satellites greatly expand the messaging capability of Magellan's portable GSC 100, the world's first hand-held global satellite communicator offering

worldwide, two-way, text messaging service via the ORBCOMM network.

With the GSC 100, available from Grove Enterprises, users can send and receive GlobalGram<sup>TM</sup> text messages to and from any Internet e-mail address or other ORBCOMM communicator anywhere in the world. To send a message, the user simply types the text on the GSC 100, keys-in the destination e-mail address, and transmits the

message. On receive, messages are stored until the GSC 100 handset is activated and the satellite is queried for unread messages.

The portable communicator will store 100 messages, and includes an address book that will store 150 entries. The GSC 100 provides communication and navigation from anywhere to anywhere, using Magellan's integrated Global Positioning System (GPS) receiver.



Cost of using the system includes a one-time activation fee of \$49.95, monthly access fee of \$29.95 which includes 10 messages (up to 500 words each) and 30 message checks, a pennyper character usage fee, and a 20-cent per message check (after monthly allowances).

Magellan says users who activate their GSC 100 units with ORBCOMM by Sept. 30, 1998, will receive special pricing for the first six months of service, featuring no monthly access fee and no limit on the size of the first 10 messages.

The ORBCOMM satellites were carried into their 45-degree, 810-kilometer orbit by Orbital's Pegasus XL rocket, which is air-launched from the company's L-1011 carrier jet aircraft. The launches originated from NASA's wallops flight Facility in southeastern Virginia. they were their fifth and sixth successful launches this year.

### **ORBCOMM** extends services to Central America

Officials of the mobile satellite service provider, ORBCOMM, have signed an agreement that will bring that company's telecommunications services to a half-dozen countries in Central America.





The agreement with ORBCOMM de Mexico extends ORBCOMM's services to Mexico, Guatemala, El Salvador, Honduras, Nicaragua, and Belize. ORBCOMM de Mexico offices are located in Monterrey, Mexico. This completes ORBCOMM's coverage of the Western Hemisphere, and serves as a milestone in the company's plans to eventually encompass the globe.

ORBCOMM de Mexico says it will offer telecommunications services beginning nuid-1998, using the parent company's existing USA-based system infrastructure. Early-on the new company expects to provide telecommunications services for the transportation, oil and gas production, and manufacturing industries.

"Mexico and Central America comprise a thriving region renowned for its transportation, oil and manufacturing industries," says Alan Parker, ORBCOMM president and CEO.

ORBCOMM's LEO satellite system offers two-way messaging services, and tracking and monitoring of mobile and fixed industrial assets.

# New DSS® model opens door to ethnic programming

DIRECTV is developing a new DSS® model to receive Ku-band programming from a PanAmSat's Galaxy III-R satellite with mini-dish reception of 175 channels and a blue-ribbon lineup of foreign-language programming for customers around the world.

Initially DIRECTV plans to lease from PanAmSat four Ku-band transponders on Galaxy III-R, which serves Latin America and the Caribbean, and eventually add 120 channels dedicated to special interest programming. There are plans for that satellite to serve additionally as a platform for high definition television later this year.

Galaxy III-R is located at 95 degrees west. Additional access is available at 101 degrees west.

"This new platform provides DIRECTV with a powerful capability to provide a broad array of diverse programming to currently underserved consumers," says Larry Chapman. executive vice president of DIRECTV.

"Using the new (Hughes) equipment, subscribers will not only have access to unique and previously unavailable programming, but will also receive all of the



DIRECTV programming available at our 101 degree location."

"Galaxy III-R will provide DIRECTV with comprehensive U.S. coverage to introduce a range of new service offerings with signal reception using mini-dishes," says Lourdes Saralegui, PanAmSat executive vice president.

The new Hughes DSS model will include a 21 by 35 inch elliptical satellite dish, to receive new Galaxy III-R programming as well as all existing DIRECTV programming. The new system uses the same digital technology as the 18-inch dish systems.

"Like our award-winning Direc Duo dish, the new Hughes DSS antenna will receive signals from two separate orbital locations," says Paul Gaske, senior vice president of Hughes Network Systems.

For its initial rollout, DIRECTV will use Galaxy III-R to distribute six ethnic programming channels owned and operated by Ethnic American Broadcasting Company (EABC). These include WMNB-TV (Russian), Network Asia covering the Indian subcontinent, Ukrainian Broadcasting Network (UBN), Ciao TV Italian Superchannel backed by Berlusconi's Mediaset, and both the Egyptian Satellite Channel (ESC), and Nile TV (Arabic).

The agreement with DIRECTV provides EABC with enough capacity to distribute as many as 20 popular ethnic channels from countries around the world.

The company will offer a variety of subscription packages containing the ethnic channels and other services.

"Our expertise in serving ethnic markets will open a new world of customers to DIRECTV, and bring the finest entertainment on television to our ethnic customers on the best platform in the industry," says David Moro, president and CEO of EABC. DIRECTV and Galaxy Latin America are also developing Hispanic programming for the U.S. market.

# Satellites changing the face of shortwave radio

London-based World Radio Network, WRN1, a round the clock English language news channel, is becoming the first British radio station to take part in an Eastern European pilot digital audio broadcasting service.

World Radio Network has been on the air since 1993. It runs programs from more than 20 of the world's leading international non-commercial radio stations. It covers Europe, Africa, the Middle East, Asia, the Pacific, and North America. And now its services are available for direct-to-home reception via satellite.

It is not alone in the transition.

Polish Radio is undertaking trials in Warsaw using a transmitter at the Palace of Culture, the capital's tallest building. This station's national channels are now being carried digitally in the pilot program.

"Poland has been running digital audio broadcasting trials for some time, and now we are able to bring high-quality English language service to complement Polish Radio's popular national channels," says Simon Spanswick, WRN director of corporate affairs.

"Digital radio represents the future of the radio medium," says Spanswick. "It offers superb sound quality without any of the hiss and interference that can affect FM or the distortion and fading of AM broadcasts. It also offers a wide range of programming"

The first consumer digital radio receivers are expected to be available in stores this spring. More than 20 manufacturers have unveiled prototype receivers including in-car radios and home hi-fi tuners and midi systems.



### PanAmSat will provide Internet link to Japan

One of Japan's largest Internet service providers will use PanAmSat's PAS-2 Pacific Ocean Region satellite for delivery of Internet data from the U.S. to Japan, according to a recent announcement by PanAmSat.

Bekkoame's 27 MHz of Ku-band capacity on the PAS-2 Northeast Asia beam will enable users to receive the satellite's signal by installing a one-meter antenna.

"The satellite's capacity will support a network of Internet connections throughout the country that will unilaterally speed service for ISPs, their customers, corporations and their staffs and others," says David Berman, PanAmSat senior vice president for program distribution.

Bekkoame joins dozens of other companies and ISPs in 30 countries that use PanAmSat satellites to access Internet data from the U.S.

### Pre-paid communications via CabCARD® popular with truckers

CabCard®, a Personal Communication system for truckers, is 37,000 strong and growing, according to reports from its provider, QUALCOMM Inc.

This is a pre-paid service with discounted long distance phone, voice-mail, and e-mail sent directly from the cabs of trucks using the OmniTRACS mobile communications system.

"The broad acceptance of CabCARD hassurpassed our estimates," says John Sarto, president of QUALCOMM's OmniTRACS divison.

The service is so popular among drivers that it is giving trucking companies who use it an edge in recruiting over non-users, QUALCOMM points out.

"Without a doubt this will help with the recruitment and retention of experienced, qualified drivers," says Mike Skousen, executive administrator of C.R. England. Trucking companies also benefit by being able to send pre-programmed e-mail directly to their trucks via touch-tone phone. With this feature of CabCARD, messages can be sent to drivers even when a computer or other e-mail devices are not accessible.

If you are thinking about adding the service in your fleet, you can telephone QUALCOMM at 619-658-5878 or e-mail them at shind@qualcomm.com. Sr




By Larry Van Horn

# NEAR and Dear

The images presented in this month's *Earth Watch* were acquired by the multispectral imager on the Near Earth Asteroid Rendezvous Spacecraft (NEAR) on January 23, 1998. They were acquired between 11 and 15 hours after the spacecraft swung by Earth on its way to the asteroid 433 Eros. NEAR was launched on February 17, 1996 (see *Satellite Times* July/ August 1996 page 10).

Its close encounter with Earth bent the spacecraft's trajectory out of the orbital plane of the major planets, and directed it toward the asteroid 433 Eros. The spacecraft will begin its approach to Eros in late 1998, enter orbit on January 10, 1999 to conduct the first-ever comprehensive study of a near-earth asteroid, and finally land on the asteroid in February 2000. Obtaining and processing the images and other data acquired during NEAR's Earth swingby provided a dress rehearsal for the mission's major activities at Eros.

Built and managed by The Johns Hopkins University Applied Physics Laboratory, Laurel, Maryland, NEAR was the first spacecraft launched in NASA's Discovery Program of low-cost, small-scale planetary missions. Photos courtesy of the JHU/ APL Office of Public Affairs.






This mosaic shows images of Earth and the moon acquired by the multispectral imager on the NEAR on January 23, 1998, 19 hours after the spacecraft swung by Earth. The images of the Earth and the Moon were taken from a range of 250,000 miles (400,000 kilometers), approximately the same as the distance between the two bodies. This unique perspective, never seen before, shows both our planet and its moon at the relative size that each appears when viewed from the other. Also, both Earth and the Moon are viewed from above their south poles, a perspective not attainable from either body because the moon orbits high above Earth's equator. In the Earth image, the south pole is at the center and the continent of Antartica is surrounded by sea ice and storm fronts.

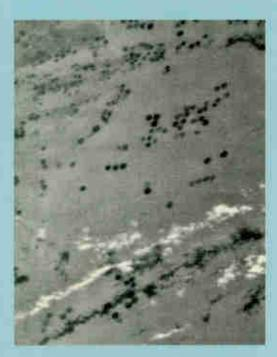
The image mosaic is constructed from blue, green, and infrared filters. These colors highlight differences between rock types, water, and vegetation. On Earth, the red area at the upper right side is desert and vegetation in Australia. Snow, ice, and clouds appear as subtly different shades of white and light blue. The moon's blandness, compared to Earth, arises from its lack of an atmosphere, oceans and vegetation. For viewing purposes, the moon is shown

five times brighter than in reality, and ten times closer to Earth than it actually is.

# ANTARCTICA AND THE SOUTHERN OCEAN

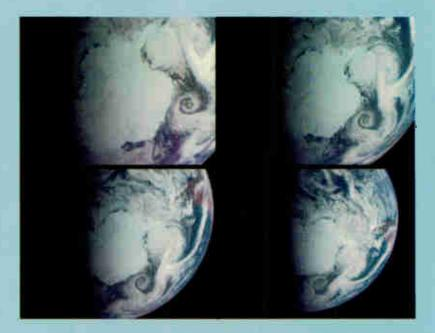


These four images were taken at 80 minute intervals, as the spacecraft's distance from Earth increased from 92,000 miles (148,000 kilometers) to 160,000 miles (256,000 kilometers). They clearly show the earth's clockwise rotation as viewed from the spacecraft's perspective, starting from the upper left image. The south pole is at the center of each image, and the continent of Antarctica is surrounded by sea ice and storm fronts. The smallest feature visible is approximately 8 miles (13 kilometers) in size.



The south pole is at the center of the image, and the continent of Antarctica is surrounded by sea ice and storm fronts. The smallest feature visible is approximately 12 miles (20 kilometers) in size.

The red area on the right side of the image is vegetation in southern South America, and the adjacent brown area is desert. Snow, ice, and clouds appear as subtly different shades of white and light blue depending on the size of the grains of snow and ice and the types of clouds.



# CENTRAL SAUDI ARABIA

This black-and-white image of central Saudi Arabia was acquired from the Near Earth Asteroid Rendezvous Spacecraft (NEAR) on January 23, 1998. Radio signals indicating human civilization were detected by the Galileo spacecraft during its swingby of Earth in 1990, but this image shows the clearest visual evidence of intelligent life in the solar system yet detected by an interplanetary probe.

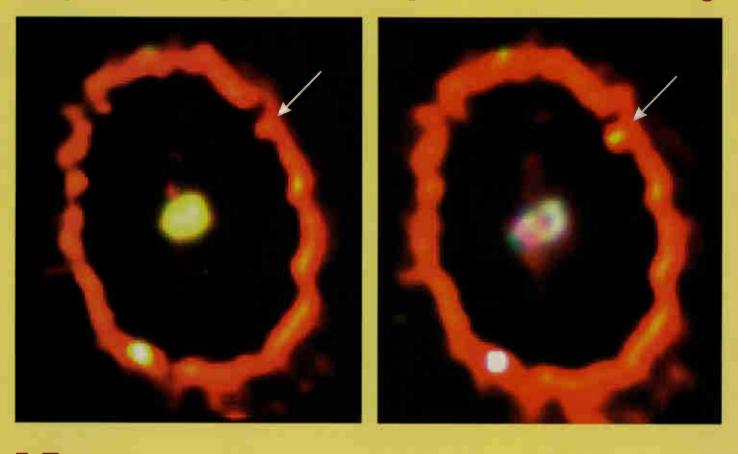
In the foreground, at the bottom of the image, the string of clouds appears to be the remnants of condensation trail (contrail) of a jet aircraft. In the background, the dark circular features appear to be irrigated agricultural fields whose darker surface stands out against brighter desert sands.

The image covers a region southwest of the Saudi capital of Riyadh, and was taken from a range of 430 miles (685 kilometers) when NEAR was over northeastern Saudi Arabia and the imager was looking to the southwest. The scene is 17 miles (27 kilometers) across, and the smallest feature visible is 220 feet (66 meters) across.



By Larry Van Horn

# Bright Knot Appears in Supernova 1987A Ring



ASA's Hubble Space Telescope is giving astronomers a ringside seat to a never before seen titanic collision of an onrushing stellar shock wave with an eerie glowing gas ring encircling a nearby stellar explosion, called supernova 1987A.

Though the star's self-destruction was first seen nearly 11 years ago on Febraury 23, 1987, astronomers are just now beginning to witness its tidal wave of energy reaching the "shoreline" of the immense light-year wide ring.

Shocked by the 40-million mile per hour sledgehammer blow, a 100-billion mile diameter knot of gas in a piece of the ring has already begun to "light up", as its temperature surges from a few thousand degrees to a million degrees Fahrenheit.

Recent Hubble telescope observations show a brightening knot on the upper right side of the ring. This is the site of a powerful collision between an outward moving blast wave and the innermost parts of the circumstellar ring. The collision heats the gas and has caused it to brighten in recent months. This is likely to be the first sign of a dramatic and violent collision that will take place over the next few years, rejuvenating SN1987A as a powerful source of X-ray and radio emissions.

"We are beginning to see the signature of the collision, the hammer hitting the bell. This event will allow us to validate ideas we have built up over the past ten years of observation," says Robert Kirshner of the Harvard-Smithsonian Center for Astrophysics (CfA) in Cambridge, MA. "By lighting up the ring, the supernova is exposing its own past."

Astronomers predict it's only a matter of years before the complete ring becomes ablaze with light as it absorbs the full force of the crash.

Supernova 1987A is the brightest stellar explosion seen since Johannes Kepler observed a supernova in the year 1604. It is located about 167,000 light-years from Earth in the Large Magellanic Cloud. Sr



By Larry Van Horn

### The Facts on Coax

n last month's *Satellite Sleuth* column we discussed what receiver we need to set up a satellite monitoring post. I hope you have that WinRadio or Icom R-8500 communications receiver on order at this point.

The next area on which we need to concentrate in setting up our listening post is the selection of the cable that we will use to connect our new receiver to the antenna. Here is where some of the most heated debate in the satellite listening world occurs. "What cable should I use in mysatellite listening post?"

In the world of radio we use coaxial cable or ("coax") to connect our receiver to the antenna. The basic design of the coaxial cable consists of a center conducting wire surrounded by polyurethane or foam plastic. This is further surrounded by an outer connector of fine wire woven into a web or braid. All of this is protected by a thin plastic outer jacket.

Some coaxial cables have stranded wire center conductors while others use a solid copper conductor. Similiarly, the outer conductor (or shield) may be a single layer of copper braid, a double layer of braid (more effective shielding), solid aluminum (Hardline), aluminum foil, or a combination of these. The outer diameter of the various coax cables ranges from 0.06-inch to over 5-inches.

Coaxial cable exhibits some interesting characteristics that we need to be aware of in order to make a proper selection for our

installation. As signals travel down the coax from the antenna, some of the signal is lost. How much is lost depends on the frequency band, the length, and type of cable. The higher the frequency (shorter wavelengths), the greater the signal loss. There is also a difference in signal loss between various types of cable. In general, losses decrease as cable diameter increases.

Table one examines some of the more common types of cable available

and their losses at frequencies of interest to the satellite sleuth.

Some hobbyists urge the use of either Hardline (rigid) or Belden 9913 (semi-rigid) cable in order to have a suitable satellite receiving setup. If you're listening to frequencies above 1000 MHz, I would agree with that selection. But these super low loss cables are very expensive and difficult to work with. In addition, connectors for these cables are expensive and hard to find.

So what is the best recommendation?

Several years ago Bob Grove, publisher of *Satellite Times*, suggested an economical alternative to the relatively expensive RG-8 cables (look at that OD of nearly half an inch in table one). RG-6 is a 72-ohm coax designed for TV and TVRO installations. While it is not a perfect match for scanners and scanner antennas, its low-loss characteristics offset the mismatch to a great extent. It is also double-shielded: important if the cable must pass by sources of electrical interference.

RG-6 normally comes with F-connectors which makes it easy to convert to other types of connector options for receiver and antenna hookup. The outer diameter of RG-6 is .266-inch. RG-6 is much easier to work with than RG-8 when you are installing your antenna on the roof of the house or drilling that hole to run it in the shack. And the difference of .8 to 1.6 dB per 100-feet between RG-6 and RG-8 will not be noticeable in all but the most discerning of satellite setups.

### TABLE ONE

Transmission Line Losses/Cable Diameters (All values are dB per 100 feet/OD in inches)					
Cable Type	Outside Diameter	100 MHz	200 MHz	400 MHz	1000 MHz
RG-58A/C	.195	4.9	7.4	12.0	24.0
RG-58	.195	4.6	6.9	10.5	17.5
RG-8X	.242	3.7	5.4	8.0	13.5
RG-59/59B	.242	3.4	4.9	7.0	12.0
RG-6	.266	2.7	4.1	5.9	9.8
RG-8/8A	.405	1.9	2.7	4.1	8.0
Belden 9913	.405	1.0	1.6	2.5	4.5

Yes, there are cheaper alternatives to even RG-6. But whatever you do-don't go cheap! RG-58 and RG-8X are not acceptable alternatives to RG-6/8 cable for VHF/ UHF satellite work. The losses that these cables exhibit at even the lower satellite frequencies do not outweigh the cost savings.

### Tip of the Month

Did you know that the WinRadio makes an excellent automatic picture transmission (APT) receiver for the polar orbiting weather satellites? Even though it doesn't have a 45 to 50 kHz wide filter in order to compensate for Doppler shift as the polar orbiting satellite travels across the sky, the automatic frequency control (AFC) does an excellent job of tracking the APT center frequency. This negates the need for the wider filter and improves the signal to noise ratio of the received signal.

The new WinRadio Digital Suite, which works hand in hand with your WinRadio, is now available. This suite of software modules has a facsimile module that enables the decoding and display of APT pictures in real time. You can also receive AX.25 standard packet signals from orbiting spacecraft such as the DOVE and *Mir* space station with the Digital Suite.

Some of the other neat features that the satellite sleuth might be interested in include a signal classifier, audio scope, and spectrum analyzer. And the best part is you

> don't need an external demodulator of any kind. Your computer and sound card handle that job for you. For more information on the WinRadio and the new Digital Suite, check out the Grove Buyers Guide in this issue of *ST*.

> I will have more to say on the WinRadio and the Digital Suite in future editions of *Satellite Sleuth*, so stay tuned. Till next month, good hunting.

> > ST



By Steve Dye, gpsyes@aol.com

### OnStar

t's a cold, wet, dark night, you're doing 65 and suddenly you lose a tire. Your car leaves the road, heads nose-first down an embankment and comes to rest as the front bumper wraps around a tree. Your airbag deploys, saving your life-but you are unconscious and on that dark night, nobody saw it happen.

Luckily, as soon as the airbag deployed, a burst of data was sent from the modem connected to your car's GPS receiver and cellular phone. The information received at the monitoring station flashes an alert on the operator's screen-"airbag deployment at this GPS location." A communications channel is opened, and the operator tries to establish voice contact with you to no avail. Clearly an emergency situation. The operator then contacts the emergency services, and explains the predicament, and passes on the car's GPS-derived coordinates.

An ambulance and cutting crew rush along the highway, with your coordinates already entered in the GPS receiver as a waypoint. As the rescue vehicles close in on the position, they see skid marks on the road that finally lead to the scene. Thanks to GPS, you live to tell the tale, and are glad you subscribe to OnStar. (http:// www.onstar.com)

The OnStar service is certainly one GPS application that will welcome us to a whole new way of driving. The OnStar service combines a host of safety and security features with a sophisticated communications system to give us a peace of mind while driving. The features of OnStar are both diverse and broad in application, and illustrate the effective convergence of Graphical Information Systems (GIS), wireless data communications, and GPS.

Auto theft is another arena in which the OnStar service assists us. When an OnStarequipped vehicle is broken into and stolen, the security system will send a signal to the OnStar Center. An advisor will then call you at home or work to break the unfortunate news that someone else has taken possession of your pride and joy. The OnStar



Acura's system incorporates electrogyros as well as GPS for its navigation

service center then gets your approval to track the vehicle and puts you in contact with the police.

As an OnStar subscriber, it may not be necessary to have the built-in security system; a simple phone call to let OnStar know your vehicle has been stolen will put them on the case. The GPS receiver will still send data to the monitoring facility via the cellular phone, allowing them to assist the police with its whereabouts.

Being stranded on the roadside due to a flat tire, an empty gas tank, or other malfunction can leave you very vulnerable or, at the least, very late. Simply pressing the OnStar button on your phone alerts OnStar that you need help. Roadside Assistance tells the advisor your vehicle's location, so he or she can send help from the nearest parts dealer, gas station, tire repair or towing service.

Have you ever locked yourself out of the car with the engine still running or with the keys staring up at you from the driver's seat? I remember witnessing a gentleman falling victim to this slip-of-the-mind: the locksmith very happily took his money for the call-out.

OnStar, as you may remember from previous columns, has the ability to help out in this situation. An OnStar-equipped vehicle hosts a central control management unit that takes inputs from the airbag deployment sensor, various engine sensors, theft alarm unit-and the GPS receiver, of course. These inputs enable the modem to transmit data over the cellular network pertaining to sensor's status and the GPS receiver's output. The control unit also provides outputs such as a control voltage to the electric window lifters, the power locks, etc

If an OnStar subscriber is locked out he simply calls the service, quotes his PIN and password. A signal from the OnStar center will then send a message to the vehicle's

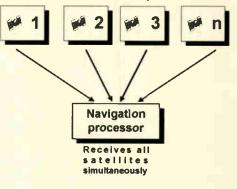
> control unit that will open the doors for you. Much easier than calling your local friendly locksmith or roadside assistance.

Finding the way to your destination is sometimes not as obvious as you may expect. An unexpected fork in the road, a missing signpost or a diversion could take you off track, making you late, frustrated or lost. With a GPS receiver, you would know where you are, and as an OnStar subscriber, they would also know where you are. Should you become disoriented, simply tell OnStar your destination's address. Their up-to-date mapping service will allow the operator to explain to the

best way of getting there, based on your current location which they, of course, know.

You are 250 miles away from Denver, hungry, and all you see is McDonalds, Texaco and a variety of inns (And I thought you could get spoilt for choice in the USA!). It seems an awfully long time since you saw an exit, and fuel is running low, the battery charge light is flickering and suddenly the journey is becoming a mission. As you have probably guessed, OnStar can help you out here as well. Press the OnStar button, and they will assist you with over 180 categories of conveniences such as restaurants, airports, ATMs, Dealers, repair workshops, gas stations, hospitals, hotels and more.

Though OnStar is well established in the industry, it is not alone. Oldsmobile, unlike the OnStar system, has a 4-inch LCD color display for their Guidstar system, available as a dealer-installed option. The user



simply enters a destination address, and the display marks out a route for you to follow with optional voice commands if you need them. This system does not use cellular phones and has no control center, so you are on your own if you need help.

Acura has a similar system with a 6-inch display, shown on previous page. This system, however, incorporates electrogyros as well as GPS for its navigation. This raises a point–GPS alone should not be seen as the ultimate in-car navigation system since some limitations do apply. Should the vehicle find itself in urban or natural canyons, tunnels, or heavily treed routes which block visibility to the constellation, then tracking will be lost. If a gyroscopic navigation system could operate in parallel, then it would act as a back-up to the GPS system during such times.

Other systems are available for BMW, Lincoln and other manufacturers, but what if you drive a Ford or a Chevrolet? Alpine Electronics offers a GPS receiver that can be installed in just about any dash, or could be free mounted on nearly any car. The system allows a user to select an address, intersection or type of place, and the unit will guide you there. Phillips, Magnavox and other name brands are in the market as well. It won't be too long before you are installing your new CD player one day that just happens to have a built-in GPS receiver, alarm, cell phone ...

### The Year 2000 Update

As promised, I said I would keep you up to date regarding the GPS Year 2000 problem. So far Trimble and Motorola have told me the good news that, come August 1999, all will be well and your investment will continue to work.

### **Tomorrow Never Dies**

I have received a few emails queries recently regarding 007's recent adventures in the South China Sea, with Her Majesty's Royal Navy drifting off course due to some rapscallion individual spoofing the GPS signal. The latest James Bond film suggests it is possible to send an uplink signal to the constellation that would send users-military users-way-off course.

The emails I have received basically ask, is this possible? My answer to this seemingly rhetorical question is more than likely not. The U.S. military has exclusive access to the GPS Secondary L2 (1227.6 MHz) frequency, that uses the P-code. The P-Code is an extremely complex code that exhibits a code cycle or repetition rate of 38 weeks compared to the civilian access code's rate of 1-ms. This means that to actually try and work out the code that not only has this duty cycle but is further encrypted, would be a task beyond comprehension for most.....

The encryption process is what the military terms "anti-spoofing encryption," so designed to prevent outside forces' signals from providing our forces with incorrect location information. It would be far easier to just broadcast a wide-band signal centered on the L2 frequency and hope for the best. This transmitted signal may affect local reception to a degree, but GPS signals are CDMA in format and are less vulnerable to noise. So, spoofing a GPS signal would be as difficult as trying to build a GPS guided missile in your garage. The US government, like Q, is well equipped to counter such items as clandestine transmissions, so don't try this at home or in the desert!

### Multi-Channel Receivers

A regular reader from Mainz in Germany, Bernd Rademacher, asked about multi-channel and sequencing receivers. Why do GPS receivers come in a variety of types? To answer that, let's look at various types of GPS receivers. There are many types of receivers available–all suited for a particular application or range of applications. There are two major groups of GPS receivers :

- Those that can track four or more satellites simultaneously
- Those that can scan/sequence between all visible satellites.

Sequencing receivers can be divided into five more types :

- Starved Power
- Single Channel
- Fast Multiplexing Single Channel
- Two Channel
- Multi channel

### Starved Power

The starved power, single channel receiver is the cheapest to manufacture and doesn't require the amount of circuitry reached to simultaneously receive the necessary four satellites. The smaller circuits in the sequencing receiver consume less power but are also less accurate and are therefore ideal for hiking and casual use. The fact that each individual satellite is sampled in turn interrupts the positioning readout, affecting the accuracy, but it does add to the portability and compactness of the receiver.

### Single Channel Receivers

The single channel receiver uses its only channel to receive satellite messages as well as the ranging, pseudo random code. This means that a continuous position update is not possible. The price of these receivers is held down by employing lower cost clocks. This in turn affects the accuracy of velocity measurements.

### Fast Multiplexing Single Channel

The fast multiplex receivers are similar in structure to the above, but perform measurements a lot more quickly between satellites. This allows a ranging measurement to be performed while the satellite's data is being read, thus providing continuous position readout. These receivers are probably no longer manufactured, since their complexity and cost equals those of the mon-accurate two-channel receiver.

### Two Channel

In adding a second channel to a receiver, its capabilities can be significantly increased. The design of such a receiver allows the receiver to work in noisier conditions, offering a better chance of acquiring the four satellites required, by allowing satellites closer to the horizon to be sampled. While one channel is measuring the range from one satellite, the other can be used to acquire another satellite, thus providing an uninterrupted position readout. Velocity measurements are greatly improved thereby. The cost of such receivers is much higher than their single channel counterpart.

### Multi channel

A multi-channel receiver (see figure 2) can have up to 12 receive channels, as does the Garmin GPS III, reviewed last month. One of the many advantages of a multi channel receiver is that it virtually eliminates Geometric Dilution of Precision (GDOP). The receiver can track as many satellites as its channels will allow, enabling the receiver to choose the most appropriate satellites to obtain the lowest GDOP figure, hence the better accuracy.

That wraps it up for this month. Please keep your emails coming in; you can reach me at gpsyes@aol.com. Sr



Philip Chien

# Listening to the Mir

n the glory days of the Soviet Union there was a worldwide network of tracking stations, including ships stationed in the Pacific and Atlantic oceans and ground stations in friendly Socialist countries.

Many radio hobbyists around the world have enthusiastically listened to Mir's transmissions for many years. Mir uses conventional VHF radios with unencrypted voice communications. One of the most enthusiastic listeners is Chris van Berg in the Netherlands. His Mir News, summaries of the communications, offers a fascinating insight into Mir's inner details. Chris posts Mir News to his web page at http:// infothuis.nl/muurkrant/mirmain.html.

As the Soviet Union fell apart, the non-Russian resources started to disappear. A Ukrainian ground station even went on strike during a spacewalk. In January 1991 the tracking ships were called home, even-

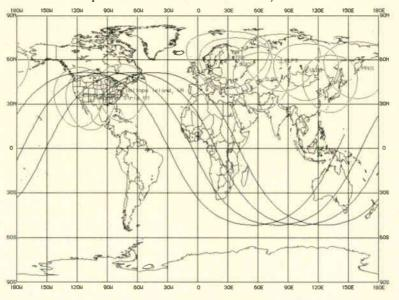
tually to be scrapped. By 1995 the Russian ground station network was reduced to seven locations, all on Russian soil.

The Mir-to-ground station frequency is 143.625 MHz. It's a wideband signal with a bandwidth of 20 kHz. You can get fairly decent quality sound in a normal scanner if you keep the frequency centered in the passband. Many two-meter amateur radios have extended receive capabilities from 137 to 174 MHz; however Mir's velocity and Doppler shift will result in distorted signals on narrowband radios.

The Russian Soyuz spacecraft uses 121.75 MHz and *Mir*-to-Soyuz communications occurs on 130.1625 MHz. The backup frequency is 121.75 MHz simplex. The Soyuz frequencies are used by the shuttle during the joint shuttle-*Mir* activities. The FCC has granted NASA a Class 3 waiver through 1999 for the use of these frequencies on a shared basis with existing air force and commercial communications.

Besides ground stations, Russia has two Luch relay satellites, similar to NASA's Tracking Data and Relay Satellites (TDRS). The operational satellite (USSPACECOM 23426 International ID 1994-82A) is located at 16.2° west, but it's only used for major activities due to its high operating costs. The satellite is shared with Russian military users.

The lack of continuous communications is in stark contrast to the shuttle which is almost always in contact with mission control, consequently, *Mir*'s crews operate much more autonomously.



This track represents a typical six hour period as Mir travels around the Earth. Note that there is coverage through the U.S. ground stations, but none over any of the Russian stations. Before the U.S. stations were activated the Mir crews were on their own without any way of contacting their control center for this period.

Orbital mechanics results in several relatively short passes over Russia in a row, then long periods where *Mir* doesn't pass over Russia. The time of day for the passes gradually changes as *Mir*'s orbital plane precesses to the west. *Mir*'s crew keeps a Moscow timetable, consequently there are periods where there is a fairly large number of decent communications passes, followed by periods when most of the passes occur while the crew's sleeping.

It's desirable to start the spacewalk shortly before the first Russian communications pass takes place. Mir previously supported two person crews and during spacewalks the station had nobody aboard. Currently Mir is supported by three-person crews, so during spacewalks there's one person inside to operate Mir's systems while the spacewalkers complete their tasks. There are desirable times for spacewalks when the good Mir communications passes coincide with the crew's wake-sleep schedule. When spacewalks are scheduled for other times, the crew's schedule has to be adjusted to match the communications passes.

Soyuz and shuttle dockings and undockings are always scheduled to occur over Russian ground stations to permit ground controllers to monitor *Mir*'s systems.

It has taken a long time for NASA to adapt to *Mir*'s operations. NASA engineers are amazed at the casual attitude towards

> operations on *Mir.* The cosmonauts get their daily timetables in "radiograms," but have a lot of flexibility in scheduling tasks to fit whatever they think will work out best instead of the minute-to-minute flight plans which are used on shuttle flights. *Mir*'s long periods out of communications and long crew shifts necessitate this mode of operation.

> During astronaut Norm Thagard's three month stay aboard *Mir* there was a desire for additional communications and a "no cost" experiment was planned. A Yagi antenna was mounted on an existing, large parabolic dish used for satellite tracking at Wallops Island, Virginia. Rus

sian air-to-ground communications uses full duplex mode; when *Mircomes* within range, the

cosmonauts and ground station personnel turn on their radios.

After his 3.5 month spaceflight, which set a new record for the duration for an American space traveler, Norm's recommendations stressed the lack of communications. Norm could pick up *Mir*'s ham radio and talk to any ham around the world, but his communications through *Mir*'s network was much more limited!

The comparison between *Mir*'s ham radio and operational communications is veryappropriate. Both use similar frequencies, hardware, and techniques, so it isn't surprising that experienced ham radio operators were called in to help set up additional *Mir* communications stations.

Dr. Ron Parise is best known as a professional astronomer who had the opportunity to fly in space twice with the ASTRO payload. He's also well known as WA4SIR, an active ham radio operator for many years, including both of his shuttle flights.

Ron is employed by Computer Sciences Corporation (CSC), a government contractor which supplies scientific personnel at Goddard Space Flight Center. CSC is also one of NASA's contractors for its ground station operations, so Ron was a logical choice as a point of contact. It was originally supposed to be just a small portion of his job, but it's turned out to be one of his major activities. Ron told friends that he's got the best of both worlds. He was an amateur astronomer, and then paid as a professional astronomer; and his hobby is amateur radio, and now he's paid to do similar activities as part of his work, too!

NASA agreed to provide additional support for *Mircommunications* and eventually three sites at existing NASA facilities in the continental U.S. were added: Wallops Island, Virginia, White Sands, New Mexico; and Edwards Air Force Base, California. NASA's Dryden Research Center at Edwards had already done similar activities, and White Sands and Wallops already have existing satellite tracking facilities.

At one point the EROS data center in South Dakota was considered for support due to its more northern location, but it wasn't considered worth the additional effort. Santiago, Chile, was considered, but also deemed unnecessary since most of the orbits which pass over Chile would also pass over U.S. or Russian sites.

It turns out that the three continental U.S. sites cover much of North America and give significant improvements to *Mir*'s communications situation. *Mir*'s maximum period, where it's outside of communications range, has been reduced from over seven hours to about 80 minutes.

The Wallops site now consists of four 22-element  $M^2$  Yagis on a motorized azmith-elevation mount, controlled by an  $M^2$  serial controller. Two Icom 820 transceivers, modified for wider bandwidths, are used as separate transmitters/receivers. The antenna pointing is controlled by a Pentium computer running FODTrack.

FODTrack, by Manfred Mornhinweg, XQ2FOD, is a shareware satellite tracking program. It doesn't have fancy color maps since it's designed specifically to control motorized antennas. FODTrack is available at the AMSAT software archive: http:/ /www.amsat.org/ftpsoft.html.

The latest Keplerian elements for *Mir* are automatically emailed to the tracking

# Mir's Ground Stations

*Mir*'s seven ground stations. In richer times the Russian space agency used several tracking ships and international tracking stations. Currently ground controllers keep in contact with *Mir* through seven ground stations on Russian soil, supplemented by three U.S. locations. Note that *Mir* is only in contact with a ground station for a short period for several orbits of each day, but spends most of its time out of range.

<b>Abbreviation</b>	Name	North	East
DJSS	Dzhusali	45.7	63.5
KLPS	Kolpashevo	58.2	82.9
PPKS	Petropavlosk-Kamchatski	53.0	158.7
SLKS	Tshelkovo	55.7	37.6
STPS	St. Petersburg	60.0	30.0
ULDS	Ulan-Ude	51.8	107.6
USKS	Ussurisk	43.9	131.6
	Dryden, CA	34.9	-117.9
	White Sands, NM	32.9	-76.3
	Wallops Island, VA	37.9	-75.5

computer each time they're received. The computer's clock is also automatically synchronized with an atomic clock at Goddard. Before each pass FODTrack automatically updates the latest tracking information for *Mir*.

Communications technicians at the ground stations perform communications checks before each pass. The communications are routed to the Russian "Tsup," or mission control, in Korelov using normal telephone circuits.

Although the system has a 100 watt amplifier, the controllers would prefer more power to minimize interference from others using the same frequencies. When *Mir* is over the Midwest, it's only a couple hundred miles over major cities, but thousands of miles from the ground stations; consequently, the RF power from pagers, aircraft radios, and others using the same frequencies, is often more powerful than the ground stations.

While the ground stations were set up to support the U.S. portion of the Phase 1 *Mir* operations, it's expected that they'll continue to operate to support the Russian communications requirements for the International Space Station, both normal day-to-day operations and emergencies. The Russian Service Module, including the living quarters for the early joint U.S. Russian crews, will use VHF radios similar to the ones on *Mir*. If a crew ever has to abandon *Mir* or the International Space Station it will use the Soyuz vehicle.

When *Mir* was launched in 1986 the concept of using U.S. government facilities as part of the Soviet tracking and communications network was unthinkable. Americans living aboard long-term Russian spacecraft as integral parts of the crews? Preposterous! The Soviet Union breaking up? Unfathomable. Russia and the U.S. working together to build an international space station? Only in science fiction stories. But now, it's just normal day-to-day operations.

ST

Jeffrey M. Lichtman Radio Astronomy Supplies Your International Supplier of Quality Radio Astronomy Products See us on the web at: http://www.nitehawk.com/rasmit/ras.html jmlras@juno.com or 770 992-4959 190 Jade Cove Drive, Roswell, GA 30075



Satellite Times assumes no responsibility for misrepresented merchandise.

Ads for Stock Exchange must be received 45 days prior to publication date. All ads must be paid in advance to Satellite Times. Ad copy must be typed for legibility.

NON-COMMERCIAL SUBSCRIBER RATES: \$.25 per word - Subscribers only! All merchandise must be personal and radiorelated.

COMMERCIAL RATES: \$1.00 per word. Commercial line ads printed in bold type.

I-3/4" SQUARE DISPLAY AD: \$50 per issue. Send camera-ready copy or copy to be typeset. Photo-reduction \$5 additional charge. For more information on commercial ads, contact Debbie Davis, 704-837-6412.

### Think of what you could do with this space...

It's painless, we promise. **Contact our advertising** manager, Beth Leinbach, at 704-389-4007

# HUGE 100 PAGE CATALOG

- ► Shortwave Receivers Amateur Radio Gear
- Scanners
- **RTTY & FAX Equipment**
- Books and Accessories
- Send Universal Radio 6830 Americana Pkway. ST Reynoldsburg, OH 43068 Tel. 614-866-4267 \$1 to 13

### SATELLITE RADIO **BOOK & GUIDE**

NEW BOOK covers all Audio Services SCPC, Subcarriers, FM<sup>2</sup>, Facsimile, Press Services, Weather Services Simple how-to-receive instructions. Satellite Radio Guide Included.

\$16.95 plus \$3 Priority Moil (\$19.95 total)

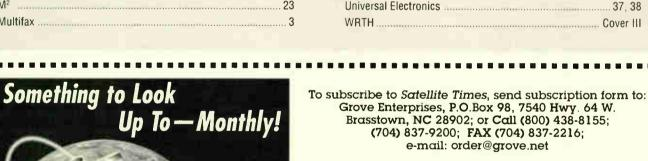
UNIVERSAL ELECTRONICS, INC. 4555 Groves Road, Suite 12 Columbus, OH 43232 (614)866-4605

### Find All of Your Scanner and Shortwave Needs **On-Line!**

See Grove's On-Line Catalog at http://www.grove.net/ ~grove/hmpgcat.html

### SATELLITE TIMES ADVERTISERS' INDEX

AMSAT	
Analytical Graphics	Cover II
Grove Enterprises	
ICOM	Cover IV
Jeff Lichtman	
L.L. Grace	
M <sup>2</sup>	
Multifax	



Subscribing to ST makes more sense than ever!



1 Year	2 Years	3 Years
\$23.95	\$45.95	\$67.95
\$49.95	\$97.95	\$145.95
\$36.50	\$69.95	\$103.95
\$48.50	\$94.95	\$141.50
\$55.45	\$108.95	\$162.45
\$85.95	\$163.50	\$244.50

Name		 
Address		
City	StateZip	 Country
Phone		
CC#	Exp.date	

#### Give Us Four !

6 months

\$12.95

\$25.95

\$19.95

\$25.50

\$28.95

\$43.95

For fast, economical delivery of Satellite Times, the Post Office has informed us your label must contain your four-digit zip code extension. Rural routes must be replaced by 911 street addresses wherever they have been assigned. Without them, your mail may be delayed, and we cannot honor replacement requests for a month after non-delivery. If your mailing label is missing the required information, please mail or e-mail your updated mailing address to us at P.O. Box 98, Brasstown, NC 28902-0098; <order@grove.net>

..............





The following are some terms used in the satellite business and are described in 'ayman's terms.

**ALTITUDE (ALT):** The distance between a satellite and the point on the earth directly below it, same as height.

AQUISITION OF SIGNAL (AoS): The time at which a particular ground station begins to receive radio signals from a satellite.

**APOGEE:** The point in a satellite's orbit farthest from the Earth's center.

ARGUMENT OF PERIGEE: This value is the number of degrees from the ascending node the perigee point occurs. The perigee point is the point where the satellite is the closest to the earth (assuming an orbit which is elliptical to some degree). This number may be entered as a real value between 0.0 and 360.0.

ASCENDING NODE: Point at which the satellite crosses the equatorial plane from the southern hemisphere to the northern hemisphere. (See RIGHT ASCENSION OF THE ASCENDING NODE.)

AZIMUTH (AZ): The angle measured in the plane of the horizon from true North clockwise to the vertical plane through the satellite.

CATALOG NUMBER: A 5-digit number assigned to a cataloged orbiting object. This number may be found in the NASA Satellite Situation Report and on the NASA Two Line Element (TLE) sets.

.

COORDINATED UNIVERSAL TIME (UTC): Also known as Greenwich Mean Time (GMT). Local time at zero degrees longitude at the Greenwich Observatory. England. Uses 24 hour clock, ie. 3:00 pm is 1500 hrs.

CULMINATION: The point at which a satellite reaches its highest position or elevation in the sky relative to an observer. (Known as the Closest Point of Approach)

DECAY RATE: This is the rate of decay of the orbital period (time it takes to complete one revolution) due to atmospheric friction and other factors. It is a real number measured in terms of Revolutions per Day (REV/DAY).

**DECLINATION (DEC):** The angular distance from the equator to the satellite measured positive north and negative south.

**DIRECT BRDADCAST SATELLITE (DBS):** Commerical satellite designed to transmit TV programming directly to the home.

**DDPPLER SHIFT:** The observed frequency difference between the transmitted signal and the received signal on a satellite downlink where the transmitter and receiver are in relative motion.

**DOWNLINK:** A radio link originating at a spacecraft and terminating at one or more ground stations.

**DRAG**: The force exerted on a satellite by its passage through the atmosphere of the Earth, acting to slow the satellite down.

EARTH-MOON-EARTH (EMR): Communications mode that involves bouncing signals off the moon.

ECCENTRICITY (ECC): This is a unitless number which describes the shape of the orbit in terms of how close to a perfect circle it is. This number is given in the range of 0.0 to less than 1.0. An perfectly circular orbit would have an eccentricity of 0.0. A number greater than 0.0 would represent an elliptical orbit with an increasingly flattened shape as the value approaches 1.0.

#### ELEMENT SET: (See ORBITAL ELEMENTS.)

ELEVATION (EL): Angle above the horizontal plane.

**EPHEMERIS:** A tabulation of a series of points which define the position and motion of a satellite.

EPOCH: A specific time and date which is used as a point of reference; the time at which an element set for a satellite was last updated.

**EPOCH DAY:** This is the day and fraction of day for the specific time the data is effective. This number defines both the julian day (the whole number part of the value) and the time of day (fractional part of the value) of the data set.

The julian day figure is simply the count of the number of days thatparticular date is from the beginning of the year. (January 1 would have a julian day of 1. Feb 28 would be 59.) This number may range from 1.0 to 366.99999999 (taking into account leap years).

**EPDCH YEAR:** This is the year of the specific time the rest of the data about the object is effective.

EQUATORIAL PLANE: An imaginary plane running through the center of the earth and the Earth's equator.

EUROPEAN SPACE AGENCY (ESA): A consortium of European governmental groups polling resources for space exploration and development.

FOOTPRINT: A set of signal-level contours, drawn on a map or globe, showing the performance of a high-gain satellite antenna. Usually applied to geostationary satellites.

GROUND STATION: A radio station, on or near the surface of the earth, designed to receive signals from, or transmit signals to, a spacecraft.

INCLINATION (INC): The angle between the orbit plane and the Earth's equatorial plane, measured counter-clockwise. 0 (zero) degrees inclination would describe a satellite orbiting in the same direction as the Earth's rotation directly above the equator (orbit plane = equatorial plane). 90 degrees inclination would have the satellite orbiting directly above the satellite orbiting directly plane = equatorial plane).

rectly over both poles of the earth (orbit plane displaced 90 degrees from the equatorial plane). An inclination of 180 degrees would have the satellite orbiting again directly over the equator, but in the opposite direction of the Earth's rotation. Inclination is given as a real number of degrees between 0.0 and 180.0 degrees.

INTERNATIONAL DESIGNATOR: An internationally agreed upon naming convention for satellites. Contains the last two digits of the launch year, the launch number of the year and the piece of the launch, ie. Aindicates payload, B-the rocket booster, or second payload, etc.

LATITUDE (LAT): Also called the geodetic latitude. the angle between the perpendicular to the Earth's surface (plane of the horizon) at a location and the equatorial plane of the earth.

LONGITUDE (LONG): The angular distance from the Greenwich (zero degree) meridian, along the equator. This can is measured either east or west to the 180th meridian (180 degrees) or 0 to 360 degrees west. For example, Ohio includes 85 degrees west longitude, while India includes 85 degrees east longitude. But 85 degrees east longitude could also be measured as 275 degrees west longitude.

LOSS OF SIGNAL (LoS): The time at which a particular ground station loses radio signals from a satellite.

MEAN ANDMALY (MA): This number represents the angular distance from the perigee point (closest point) to the satellite's mean position. This is measured in degrees along the orbital plane in the direction of motion. This number is entered like the argument of perigee, as a value between 0.0 and 360.0.

MEAN MOTION (MM): This is the number of complete revolutions the satellite makes in one day. This number may be entered as a value greater than 0.0 and less than 20.0: (See DECAY)

NASA: U.S. National Aeronautics and Space Administration.

ORBITAL ELEMENTS: Also called Classical Elements, Satellite Elements, Element Set, etc. Includes the catalog Number; epoch year, day, and fraction of day; period decay rate; argument of perigee, inclination, eccentricity; right ascension of ascending node; mean anomaly; mean motion; revelution number at epoch; and element set number. This data is contained in the TWO LINE ORBITAL ELEMENTS provided by NASA.

**OSCAR:** Orbiting Satellite Carrying Amateur Radio.

PERIOD DECAY RATE: Also known as Decay. This is the tendency of a satellite to lose orbital velocity due to the influence of atmospheric drag and gravitational forces A decaying object eventually impacts with the surface of the Earth or burns up in the atmosphere. This parameter directly affects the satellite's MEAN MOTION. This is measured in various ways. The NASA Two Line Orbital Elements use revolutions per day.

PERIGEE: The point in the satellite's orbit where it is closest to the surface of the earth.

POSIGRADE ORBIT: Satellite motion which is in the same direction as the rotation of the Earth.

**RETROGRADE ORBIT:** Satellite motion which is opposite in direction to the rotation of the Earth.

**REVOLUTION NUMBER:** This represents the number of revolutions the satellite has completed at the epoch time and date. This number is entered as an integer value between 1 and 99999.

REVOLUTION NUMBER AT EPOCH: The number of revolutions or ascending node passages that a satellite has completed at the time (epoch) of the element set since it was launched. The orbit number from launch to the first ascending node is designated zero, thereafter the number increases by one at each ascending node.

RIGHT ASCENSION OF THE ASCENDING NDDE (RAAN): The angular distance from the vernal equinox measured eastward in the equatorial plane to the point of intersection of the orbit plane where the satellite crosses the equatorial plane from south to north (asecending node). It is given and entered as a real number of degrees from 0.0 to 360.0 degrees.

SATELLITE SITUATION REPORT: A report published by NASA Goddard Space Flight Center listing all known man-made Earth orbiting objects. This report lists the Catalog Number, International Designator, Name, Country of origin, launch date, orbital period. inclination, beacon frequency, and status (orbiting or decayed).

TLM: Short for telemetry.

TRANSPONDER: A device aboard a spacecraft that receives radio signals in one segment of the radio spectrum, amplifies them, translates (shifts) their freuency to another segment and retransmits them.

TELEVISION RECEIVE ONLY (TVRD): A TVRO terminal is a ground station set up to receive downlink signals from 4-GHZ or 12-GHZ commerical satellites carrying TV programming.

TWO LINE DRBITAL ELEMENTS (TLE): See ORBITAL ELEMENTS.

UPLINK: A radio link originating at a ground station and directed to a spacecraft.

VERNAL EQUINOX: Also known as the first point of Aries, being the point where the Sun crosses the Earth's equator going from south to north in the spring. This point in space is essentially fixed and represents the reference axis of a coordinate system used extensively in Astronomy and Astrodynamics.



By Bob Grove, Publisher E-mail address: st@grove.net

## The Paper Satellite Glut

n our February column we discussed the growing problem of satellite speculation, groups of profiteers applying capriciously for International Telecommunications Union (ITU) orbital frequency awards, never intending a launch, but planning instead to retail their coveted prizes at a profit later to hungry PCS contractors.

If the ruse sounds all too familiar, it should. For years, frequency merchants have been doing the same thing at FOC auctions, vying for spectrum, selling it later at huge turn-over profits. It got so bad that a proposal was made to rescind the award if the winning bidder didn't actually implement the assignment within a reasonable period of time.

In the case of the ITU, satellite salesmen are submitting applications by the thousands every year, creating an unrealistic—and unmanageable—backup of paperwork. Emerging and developed countries alike are grasping for their piece of the space spectrum just in case, without any current need or even realistic vision.

As a stopgap measure, a proposal was to be proffered at last year's World Radio Conference (WRC) to establish filing fees to slow down the stampede, but it was so vigorously opposed by many countries, including the United States, that it never even came up for discussion.

One problem is that the ITU is a voluntary consortium of member countries; to give regulatory authority to their collective nucleus would be to give up the independence of its members.

But the ITU did pick up on one of the hints from the FCC debacle-they reduced the amount of time an award was available, from nine to seven years if no substantial progress is being made on its implementation into space.

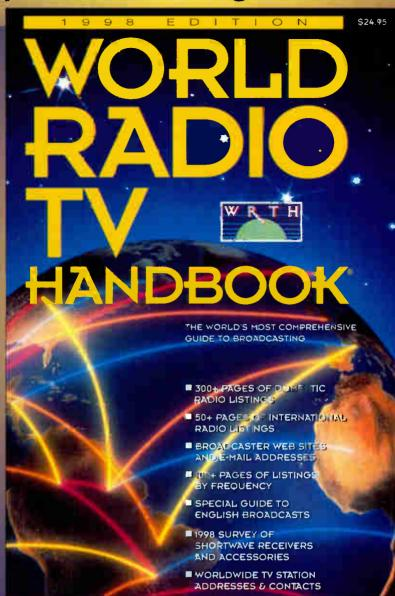
Perhaps ORBCOMM should be used as a role model. At press time, Orbital Sciences Corporation launched numbers 11 and 12 of their proposed 28-satellite constellation, complementing the world's first global satellite messaging system. Already deployed for transportation, industrial, and marine data communications, ORBCOMM expects rapid development of PCS applications as well.

But the idea of a mandatory filing fee for all ITU space-slot applicants definitely is not dead. A proposal to charge \$1 million per application, non-refundable if the applicant does not build the system for which he applied for spectrum, might discourage a significant number of flighty speculators and their rapacious investors.

But all these good intentions don't help the current glut. With the accelerative speed of technological evolution, by the time an award is made, dependent systems may be obsolete, or at least obsolescent. And what about legitimate investors? They don't want to plunk down their money until they know that an award of spectrum is forthcoming.

It's a dilemma. Too much, too soon. Our techno-society is demanding PCS products faster than they can be produced, and they can't be produced until there is spectrum available. Perhaps this inertia will act as a built-in governor, self-regulating the industry without interference from the ITU. And with the ITU's own inertia, it may have to.

# The best, most authoritative, comprehensive, up-to-date listings available



### Edited by Andrew G. Sennitt

Completely updated, the world's most comprehensive handbook for anyone seeking information about radio or television broadcasts anywhere in the world now contains —

- 300+ pages of domestic radio listings
- 50+ pages of international radio listings
- Broadcasting web sites and
- e-mail addresses


3

- Graphical guide to English-language broadcasts
- 100+ pages of listings by frequency
- 1998 survey of shortwave receivers and accessories
- Worldwide TV station addresses & contacts, plus new listings for clandestine stations

608 pages/50 b&w illus./\$24.95, paper/0-8230-7798-5 Available wherever books are sold, or call 1-800-278-8477

# BilleeardBooks

An imprint of Watson-Guptill Publications • 1515 Broadway, New York, NY 10036





Combine powerful listening performance with go-anywhere PC convenience. ICOM's IC-PCR1000 wide band multimedia receiver is now available.

Keep the cover on your computer. There's no PC internal hardware to install. The IC-PCR1000 is 100% hardware external, about the same size as an lomega® ZIP<sup>™</sup> drive. Stash it away in a laptop bag.

> External AC adapter included (not shown), or use optional DC power cord.

Take the black box with you to work, to school, on business trips, even while out camping or on a boat. Listen to receiver activity while working in foreground applications.

The big reception on this little radio will surprise you. Monitor 500 kHz - 1300 MHz' on all modes (AM/FM/WFM/SSB/CW).

Dealer and value added reseller inquiries welcome. IC+PCR1000 architecture open to approved third parties anly. ©1998 ICOM America, Inc. 2380 116th Ave NE, Bellevue, WA 98004 • 425-454 8155 The ICOM logo is a registered trademark of ICOM, Inc. ICOM America Tech Support is available through the HamNet forum on CompuServe® at 75540,525 [Internet:75540.525@compuserve.com] 'Cellular tre-quencies are blocked: unblocked versions are available only to FCC opproved users. CompuServe is a registered trademark of ICOM, Inc. Windows is a registered trademark of Microsoft Corporation. Denega is a registered trademark of and ZIP is a trademark of Iomega Corporation. PCR1000MT298Y

World Radio History

#### 100% PC Exter nal World Wide Receiver

Designed for Windows® 3.1 and Windows® 95.

Also enjoy: unlimited memory channels, real

time band scope, tone squelch (CTCSS) decode, 5 DTMF memories for advanced remote computer control,

TUNING METER MODE

TUNING ritero

ETER / SCA

5 ?

VOI

CW

AUT.M WEM TM T

ION

SSR

CRIOOD

IGNAL

RUTER

WIDE 4

HAR

SPAN 4

6 

AM

SCOPE

б 9

n

-SCAN CONTROL-

PROG AUTO MEMO

Condition

AFCIAL

20

Stop 25.0k

2411

STOP

n

E SHIT

ICOM

Icar

.

Icon

VSC

ICn.

11.1

START STOP 11

ELAYI

SET

MOHI MUTE

+200k

T,

a 9600 baud data connection point for third party applications (like weather fax), and optional DSP.



Everything's included to get you started. And the latest software is always available for free downloading on the ICOM America web site. To get it, and to find your nearest authorized IC-PCR1000



world's best radios for over 40 years.